


Cobb County Community Development Agency Zoning Division 1150 Powder Springs St. Marietta, Georgia 30064

SITE BACKGROUND	QUICK FACTS
Applicant: Cecile Ferguson	Commission District: 3-Birrell
Phone: (678) 698-7553	Current Zoning: R-20 (Single-family Residential)
Email: cef1632@gmail.com	Current use of property: Single-family House
Representative Contact: Cecile Ferguson	Proposed use: Backyard Chickens/Poultry
Phone: (678) 698-7553	Future Land Use Designation: LDR (Low Density Residential)
Email: cef1632@gmail.com	Residentialy
Titleboldery Casile F. Forguson	Site Acreage: 0.762 ac
Titleholder: Cecile E. Ferguson	District: 16
Property Location: South side of Blackwell Road,	
west of Knight Road	Land Lot: 344
Address: 1632 Blackwell Road	Parcel #: 16034400210
Access to Property: Blackwell Road	Taxes Paid: Yes

FINAL ZONING STAFF RECOMMENDATION: (Zoning staff member: <u>Tannesha Bates</u>)

Based on the analysis and the Code, Staff recommends **DENIAL** of the application.

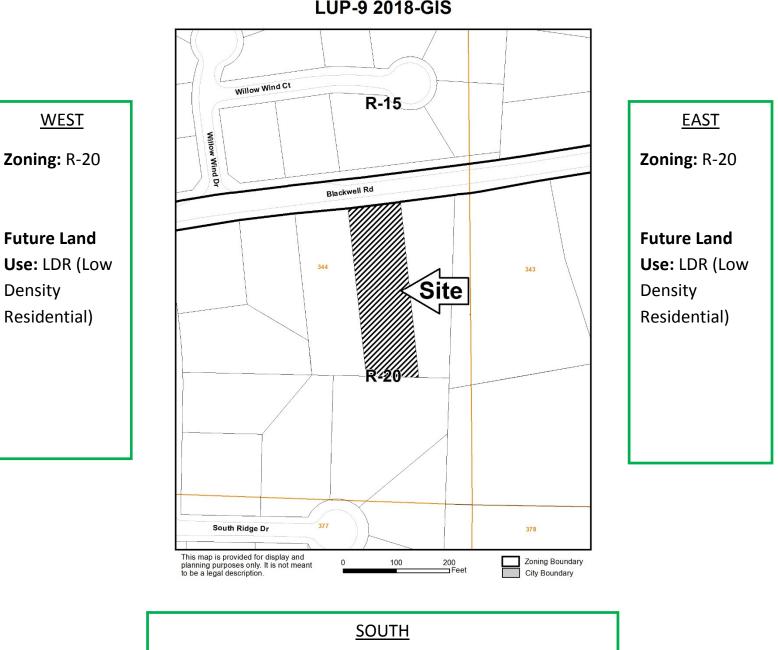




LUP-9 2018-Aerial Map

North

Zoning: R-15 Future Land Use: LDR (Low Density Residential)



LUP-9 2018-GIS

Zoning: R-20 Future Land Use: LDR (Low Density Residential)

DEPARTMENT COMMENTS- Zoning Division

Current zoning district for the property

The R-20 district is established to provide locations for single-family residential uses or residentially compatible institutional and recreational uses which are within or on the edge of properties delineated for any residential category as defined and shown on the Cobb County Comprehensive Plan: A Policy Guide, adopted November 27, 1990. When residentially compatible institutional and recreational uses are developed within the R-20 district, they should be designed and built to ensure intensity and density compatibility with adjacent single-family detached dwellings and otherwise to implement the stated purpose and intent of this chapter.

Request for a Temporary Land Use Permit

The Board of Commissioners may permit temporary land use permits for uses that are uniquely located and are considered compatible with adjoining zoning districts and nearby uses for designated periods of time for uses, exceptions or professions in areas, along roadways and within districts where the zoning regulations would otherwise prohibit such operations.

Summary of the applicant's proposal

The applicant is requesting a Temporary Land Use Permit to allow six chickens for the purpose of therapy pets for her autistic son. The property is 0.762 acres and is in a subdivision. The applicant states the poultry will be housed in 8' x 10' chicken coop with a 47' x 56' fenced enclosure. This request is not in response to any Code Enforcement complaints. The applicant is requesting to be approved for 24 months.

DEPARTMENT COMMENTS- Fire Department

No comment.

DEPARTMENT COMMENTS- Site Plan Review (County Arborist)

No comment.

DEPARTMENT COMMENTS- Cemetery Preservation

No comment.

DEPARTMENT COMMENTS- School System

No comment.

DEPARTMENT COMMENTS- Stormwater Management

- 1. Flood hazard: Yes
- 2. Flood hazard zone: Zone A
- 3. Drainage Basin: Tributary to Rubes Creek
- 4. FEMA Designated 100-year Floodplain Flood.
- 5. Wetlands: No
- 6. Streambank buffer zone: Yes
- 7. County Buffer Ordinance: 50' each side of creek channel.
- 8. Special site conditions and/or additional comments:
 - The proposed livestock enclosure is located within 20 feet of a stormwater conveyance. This is too close to provide adequate mitigation of non-point source pollution.
 - This parcel is the subject of a current variance case (V-49 June) for multiple setback encroachments. The existing greenhouse structure is located within a recorded drainage easement. If the variance is granted and the structure is allowed to remain, a hold harmless agreement will need to be provided by the owner.

DEPARTMENT COMMENTS- Transportation

No comment.

DEPARTMENT COMMENTS- Planning Division

No comment.

DEPARTMENT COMMENTS- Water and Sewer

No comments. Existing water and sewer customer

STAFF ANALYSIS

There are twelve criteria that must be considered for a Temporary Land Use Permit. However, nine of the twelve criteria have to do with "commercial uses" within a residential area do not apply to chickens. The three criteria that may be considered are below in bold, and the Staff analysis following is not.

(1) Safety, health, welfare and moral concerns involving the surrounding neighborhood.

This request may affect the safety, health, or welfare of the surrounding neighborhoods. There have been concerns about negative effects of chicken manure, and possible attractions of predators and/or rodents.

(2) Effect on property values surrounding property.

This request could have the potential to affect property values in the area. Previous chicken cases have had opposition that have presented testimony relating to concerns about negative effects on property values when located within a platted residential subdivision.

(3) Circumstances surrounding neighborhood complaints.

This application is not the result of a Code Enforcement violation.

Additionally, Staff will review the ten requirements of the poultry ordinance for compliance regarding this recommendation and these are listed below by lettered italics and the staff analysis for these are in bold:

(a) There shall be a maximum ratio of one poultry per 5,000 square feet of lot area on any lot less than two acres.

The applicant would be permitted to have six hens based on the submitted survey. The applicant's request is for six hens.

(b) Only hens are kept on the property.

The applicant has requested six hens on the property.

- (c) The poultry shall be kept/maintained within a fenced area to the rear of the house. The applicant will have the hens in a coop with a 47' x 56' fenced enclosure.
- (d) Coops, or other buildings used for the poultry shall be located at least 30 feet off any property line. Coops are considered an accessory structure and all conditions for accessory structures in that zoning district shall also apply. Where a conflict exists, this section shall control.

The applicant has indicated that the chicken coop will be 30 feet off any property line. The final location is to be determined by the Board of Commissioners.

STAFF ANALYSIS (Continued)

- (e) The owner(s) of the poultry shall keep the property maintained in a fashion that eliminates the potential negative effects resulting from the poultry, including but not limited to, odors, pollution, noise, insects, rodents and other wild animals. This could be monitored by Code Enforcement.
- (f) The poultry shall not cause a nuisance, as defined by state law. This could be monitored by Code Enforcement.
- (g) The slaughter of any hen on site is prohibited. The applicant understands and will comply.
- (h) The fee for the land use permit for backyard poultry shall be \$75.00 with renewal fees being \$50.00.


The required fees have been paid.

- (i) The duration of any land use permit approved for poultry as pets or food source shall not exceed two years, renewable for up to two-years terms thereafter. This is to be determined by the Board of Commissioners.
- (j) At least thirty calendar days prior to the hearing before the board of commissioners, applicant shall notify all contiguous property owners in writing. The applicant is aware of the required notification to all contiguous property owners in writing.

The staff analysis and recommendation made by the Planning and Zoning Staff are only the opinions of the Planning and Zoning Staff and are by no means the final decision. The Cobb County Board of Commissioners makes the final decisions on all Rezoning and Land Use Permits at an advertised public hearing.



Application No.	L
PC Hearing Date:	
BOC Hearing Date:	



NO

Requirements for Temporary Land Use Permit Application.

Applicant's information for requesting poultry on less than 2 acres

- 1. How many hens do you propose (no male birds allowed)? (φ)
- 2. Can you comply with the County Code Sec-134-36 (d)(5)(a-j) below? YES____

Signature

County Code adopted by the Board of Commissioners February 23, 2016:

Sec. 134-36 (d)(5)(a-j). Temporary Land Use Permits.

Poultry on less than two acres subject to the following minimum requirements:

- a) There shall be a maximum ratio of one poultry per 5,000 square feet of lot area on any lot less than two acres;
- b) Only hens are kept on the property;
- c) The poultry shall be kept/maintained within a fenced area to the rear of the house;
- d) Coops, or other buildings used for the poultry shall be located at least 30 feet off any property line. Coops are considered an accessory structure and all conditions for accessory structures in that zoning district shall also apply. Where a conflict exists, this section shall control;
- e) The owner(s) of the poultry shall keep the property maintained in a fashion that eliminates the potential negative effects resulting from the poultry, including but not limited to, odors, pollution, noise, insects, rodents and other wild animals;
- f) The poultry shall not cause a nuisance, as defined by state law;
- g) The slaughter of any hen on site is prohibited;
- h) The fee for the land use permit for backyard poultry shall be \$75.00 with renewal fees being \$50.00; and
- i) The duration of any land use permit approved for poultry as pets or food source shall not exceed two years, renewable for up to two-year terms thereafter.
- j) At least two weeks prior to the hearing before the planning commission, applicant shall notify all contiguous property owners in writing.

(Page revised 7-03-2017)

1. e	CONSENT O	F CONTIGUOUS OCCU		LUP-9 (2018) Consent of Neighbors	
			•		
		TO ACCOMPANY APPLICATION FOR LAND USE PERAIIT By signature, it is hereby acknowledged that I give my consent/or have no objection that			
	By signature, it is hereby acknowledged that I give my consent/or have no objection that Lagger Son intends to make an application for a Land Use Permit for the purpose of				
	Bictyard Foultryon the premises described in the application.				
	0	Chicken	-		
	Signature	Printed name	Address		
	1. Tu Celle	Frane Colbert	1622 Blackwell RD, A	19 right 6A 30066	
	2. Maria Contillo	Lazaro Carrillo	1642 Blockwell	no nome 6A 30066 Id liaviettu6.A 30066	
	3.				
	4.	D) E			
	5.		APR 1 2 2018		
	6.	COBE	GENCY		
	7.				
	8.				
	9				
	10.				
	11				
	12.				
	13				
	14				
	15.				
	16.				
	17.				
	18.				
	19.				
	20.				

· . .

÷

(Attach additional pages if necessary)

Revised October 1, 2009

ية ية شر	CONSENT O	F CONTIGUOUS OCCU	PANTS OR LAND OV	LUP-9 (2018) Consent of Neighbors	
	TO ACCOMPANY APPLICATION FOR LAND USE PERMIT				
	By signature, it is hereby acknowledged that I give my consent/or have no objection that				
	Forguson	intends to make an application f	for a Land Use Permit for th	e purpose of	
	DACKyard	toutry on	the premises described in t	he application.	
	Signature	Printed name	Address		
	1. Kothis	KARIN DAVIS	1435 5 RIDGE 1	DR. MATCHELLE GA THE	
	2. * No 200ster	es please *	/		
	3.	DEGENVE			
	4.	APR 1 2 2018			
	5.	COBE CO. OCTAV DEV AGENCY			
	6.	April to o violent			
	7				
	8				
	9				
	10.				
	11.				
	12				
	13.				
	14				
	15.				
	16.				
	17.			·	
	18.				
	19.				
	20.				

(Attach additional pages if necessary)

Revised October 1, 2009

Case# LUP-9

	Planning Con	mission Decision	
NO. OPPOSED:	APPROVED	DENIED	DELETED TO
NO. IN SUPPORT	MOTION BY:	SECONDED:	VOTE:
Names of those Op	posed: 	Comments:	
			dated
			dated dated
	Board of Comr	nissioners Decision	
NO. OPPOSED:	APPROVED	DENIED	DELETED TO
NO. IN SUPPORT	MOTION BY:	SECONDED:	VOTE:
Names of those Op	posed:	Comments:	
	Stipulation letter from	m	dated
	Stipulation letter from		dated
	Stipulation letter from	m	dated