## MAY 15, 2018 ZONING HEARING "OTHER BUSINESS" COMMISSION DISTRICT 3

## **ITEM OB-014**

## **PURPOSE**

To consider a site plan and stipulation amendment for Edison Chastain Office, LLC regarding rezoning application Z-20 of 2015 for property located on the west side of Bells Ferry Road and on the east side of Chastain Meadows Parkway, in Land Lots 498, 499, 510 and 511 of the 16<sup>th</sup> District. (Held by the Board of Commissioners from the April 17, 2018 hearing)

## **BACKGROUND**

The subject property was rezoned to Office Services (OS) in 2015 for the purpose of office and warehouse distribution. Building 600 was to be warehouse distribution and building 700 was to be an office. Both buildings together have 205,000 square feet with 265 parking spaces. The applicant would like to revise the site plan and the stipulations to accommodate one office building in the area where building 600 was proposed. The proposed office buildings would have 150,000 square feet with 738 parking spaces. Access would still be from Chastain Meadows Parkway, with no access to Bells Ferry Road. The required buffers and fencing would also remain as stipulated in 2015. If approved, all other stipulations would remain in effect.

## **STAFF COMMENTS**

Stormwater Management:

All previous Stormwater Management comments to remain in effect.

## Cobb DOT:

1) Recommend applicant consider entering into a development agreement pursuant to O.C.G.A. 36-71-13 for dedication of the following system improvements to mitigate traffic concerns: a) donation of right-of-way on the west side of Bells Ferry Road, a minimum of 50' from the roadway centerline.

MAY 15, 2018 ZONING HEARING OTHER BUSINESS ITEM 14 COMMISSION DISTRICT 3 PAGE 2

## **Cobb DOT comments continued**

- 2) Recommend applicant consider entering into a development agreement pursuant to O.C.G.A. 36-71-13 for dedication of the following system improvements to mitigate traffic concerns: a) donation of right-of-way on the east side of Chastain Meadows Parkway, a minimum of 10' from the back of curb.
- 3) Recommend applicant be required to meet all Cobb County Development Standards and Ordinances related to project improvements.
- 4) Recommend a deceleration lane on Chastain Meadows Parkway for the northernmost entrance. Recommend length and design be determined during plan review, subject to Cobb County DOT approval.
- 5) Recommend a deceleration lane on Chastain Meadows Parkway for the southernmost entrance. Recommend length and design be determined during plan review, subject to Cobb County DOT approval.
- 6) Recommend a traffic study. The traffic study should include existing and base year (full build out year) Build and No Build analysis; and horizon year (base year + 10 years) Build and No Build analysis. Study assumptions (such as study intersections, trip distribution and annual growth rate) should be agreed to by Cobb DOT before completing the study. Further DOT comments and recommendations may be provided for the development after the traffic study is received and reviewed.

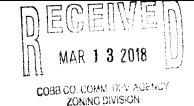
## **RECOMMENDATION**

The Board of Commissioners conduct a Public Hearing and consider the proposed site plan and stipulation amendment.

## **ATTACHMENTS**

Other Business Application and zoning stipulations.

(Site Plan and Stipulation Amendmen Application for "Other	
Cobb County, Georgia	•
(Cobb County Zoning Division - 770-528-2035)	OB Application No.: OB- 14 -2018
(Cobb County Zoning Division - 770-528-2035)	April 17, 2018
Applicant: Edison Chastain Office, LL	Phone #: (770) 436-3400
(applicant's name printed)	11 MAN MAN AGENCY (770) 430-3400
Address: Suite 750, 3350 Riverwood Parkway	Atlante COMA DEV ACIENCY  A Atlante COMA DEV ACIENCY  A Atlante COMA DEV ACIENCY  A Transport of the Coma Device of the Coma De
MOORE INGRAM JOHNSON & STEELE, L	LP -
(representative's name printed)	Emerson Overlook, Suite 100, 326 Roswell Street
Copies and	Marietta, GA 30060
BY Phone #: (770)	<u>) 429-1499</u> E-Mail: <u>jkm@mijs.com</u>
(representative's signature) Georgia Bar No. 51972	8
Signed, sealed and delivered in presence of:	
Carolin E. Cook	
Notary Public )	My commission expires: January 10, 2019
Titleholder(s): BK Properties, LP	Phone #: (770) 951-2278
(property owner's nam	
2 Iddit C33. Building 2, Suite 200, 1627 Powers Ferry Ri	oad, Atlanta, GA 30339 E-Mail: kkeappler@quintuscorp.net
See Attached Exhibit "A"	
(Property owner's signature)	
Signed, sealed and delivered in presence of:	
	My commission expires:
Notary Public	
Commission District: 3 (Birrell)	Zoning Const
Commission District. 3 (Birrell)	<b>Zoning Case:</b> <u>Z-20 (2015)</u>
Size of property in acres: 29.94+/-	Original Date of Hearing: 02/17/2015
-	Hearing Dates: 04/21/2015; 05/19/2015
Location: Northeasterly side of Chastain Meado	ows Parkway and the westerly side of Bells Ferry Road, south of
	t intersection, etc.) Big Shanty Road
Land Lot(s): 498, 499, 510, 511	District(s):16th
State <u>specifically</u> the need or reason(s) fo	or Other Business:
See Exhibit "B" attached hereto and incorpo	prated herein by reference.
No. 1	



# <u>EXHIBIT "A"</u> - <u>ATTACHMENT TO APPLICATION FOR "OTHER BUSINESS"</u> (SITE PLAN AND STIPULATION AMENDMENT)

**OB Application No.:** 

OB- | 4 -2018

Application No.:

Z-20 (2015)

Original Hearing Date:

February 17, 2015

Date of Zoning Decision:

**April 21, 2015** 

Current Hearing Date:

May 19, 2015 April 17, 2018

### BEFORE THE COBB COUNTY BOARD OF COMMISSIONERS

Applicant: Property Owner:

**Edison Chastain Office, LLC** 

BK Properties, LP,

a Georgia limited partnership

BK Properties, LP a Georgia limited partnership

BY: QUINTUS ASSOCIATES, LIMITED, a Georgia limited partnership, its General Partner

BY:

William E. Keapple General Partner

Date Executed:

March\_ 12, 2018

Address:

Building 2, Suite 200

1827 Powers Ferry Road Atlanta, Georgia 30339

Telephone No.:

(770) 951-2278

Signed, sealed, and delivered in the presence of:

Notaty Public

Commission Expires:

[Notary Seal]





OB Application No.: OB-\_\_\_\_\_-2018

**Application No.: Z-20** (2015)

Original Hearing Date: February 17, 2015

Date of Zoning Decision: April 21, 2015

May 19, 2015

Current Hearing Date: April 17, 2018

Applicant: Edison Chastain Office, LLC

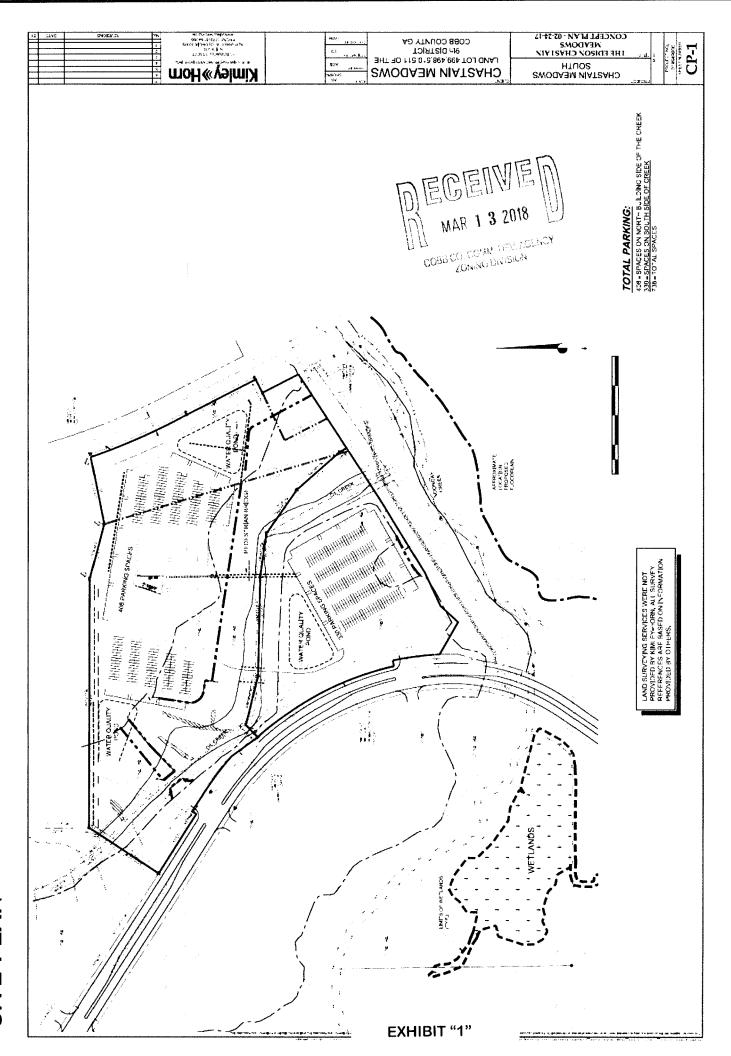
Property Owner: BK Properties, LP,

a Georgia limited partnership

## BEFORE THE COBB COUNTY BOARD OF COMMISSIONERS

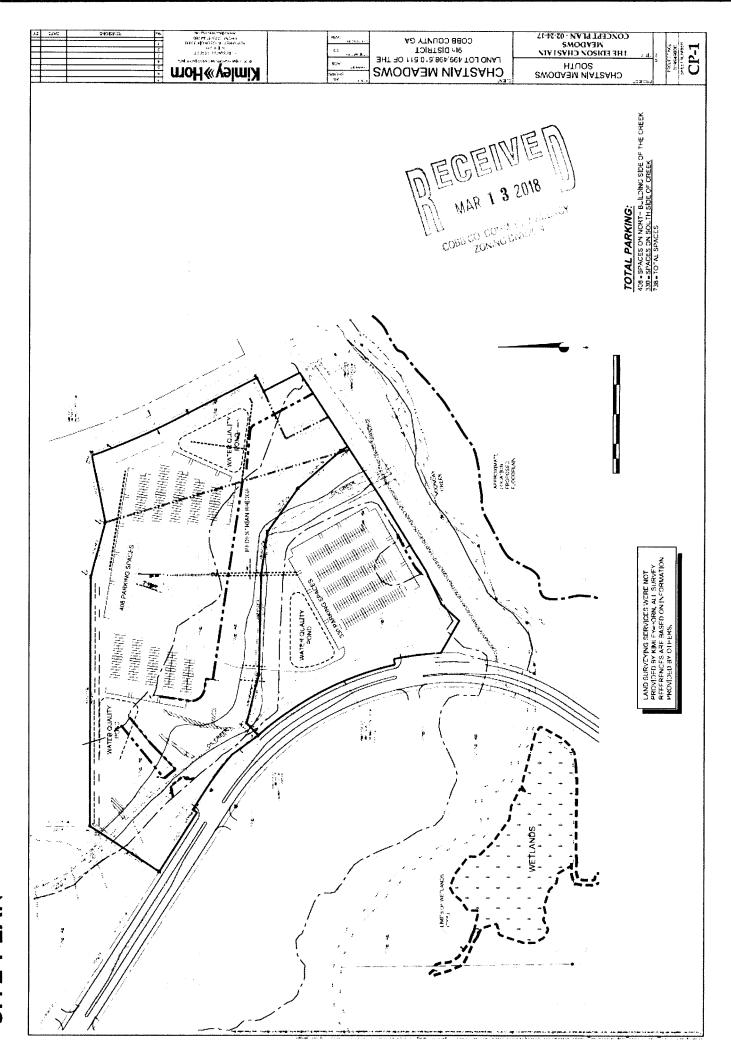
Edison Chastain Office, LLC, as Applicant in this Application for "Other Business" (hereinafter "Applicant"), proposes amendments to the previously approved site plan and stipulations of four (4) parcels which comprise an overall tract totaling approximately 29.94 acres, more or less, located on the northeasterly side of Chastain Meadows Parkway and the westerly side of Bells Ferry Road, south of Big Shanty Road, Land Lots 498, 499, 510, and 511, 16<sup>th</sup> District, 2<sup>nd</sup> Section, Cobb County, Georgia (hereinafter collectively the "Property" or the "Subject Property"). In 2015, the Property Owner, BK Properties, LP, filed an Application for Rezoning for the Subject Property seeking rezoning from the then existing zoning categories of Office and Institutional ("OI"), Neighborhood Shopping ("NS"), Office Services ("OS"), and R-20 to the Office Services ("OS") for the purpose of developing the Property for office and warehouse distribution. On April 21, 2015, and May 19, 2015, the Cobb County Board of Commissioners approved the rezoning sought by the Owner to the OS zoning classification, specific to a previously submitted Site Plan and certain stipulations enumerated in the final, official minutes.

Applicant is now pursuing development of the Property for an office development. Applicant seeks approval by the Cobb County Board of Commissioners for revisions to the previously approved Site Plan and amendments to stipulations and conditions related to the Subject Property. With this Application for "Other Business," Applicant presents for approval the Conceptual Site Plan prepared for Applicant by Kimley Horn & Associates, Inc. dated February 24, 2017 [sic], a reduced copy of which is attached hereto as Exhibit "1" for ease of reference, and is further submitted with the overall Application package. However, since the previously approved stipulations will be amended, the stipulations proposed for the development of the Subject Property pursuant to the Conceptual Site Plan will be enumerated in a separate letter of agreeable stipulations and conditions which will be filed with the Cobb County Zoning Office prior to the scheduled hearing before the Cobb County Board of Commissioners.



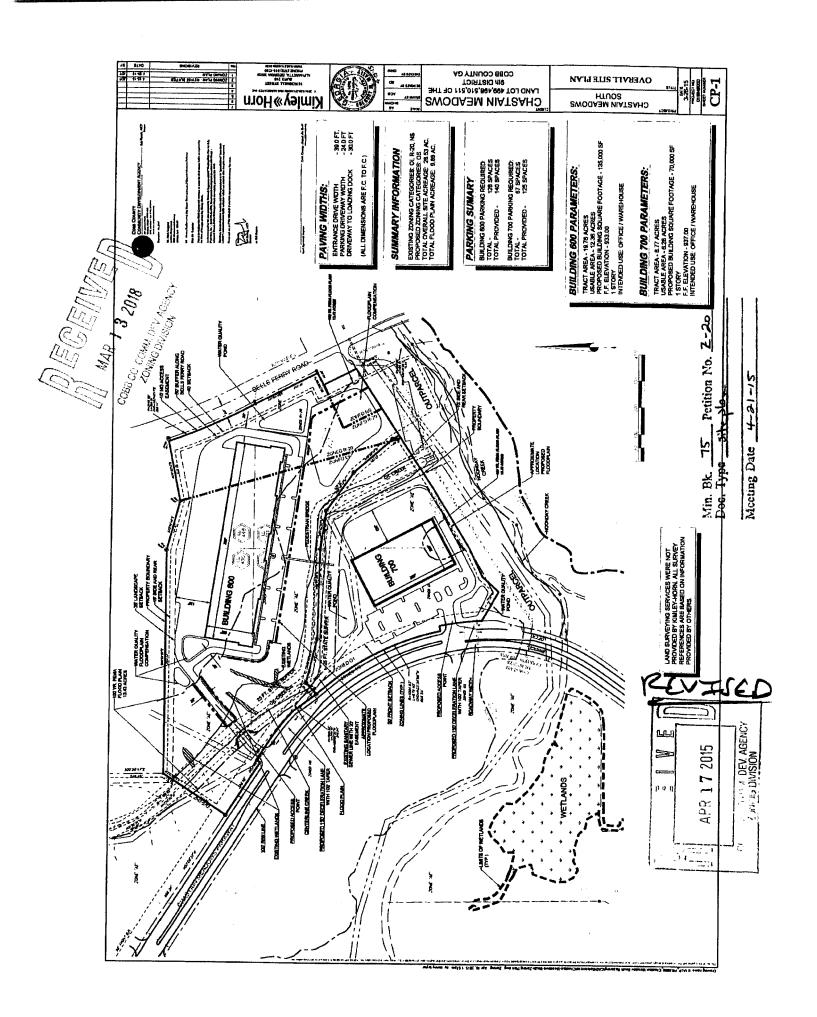


# REVISED SITE PLAN SUBMITTED FOR AMENDMENT AND APPROVAL BY BOARD OF COMMISSIONERS PURSUANT TO APPLICATION FOR "OTHER BUSINESS" – APRIL 17, 2018





# SITE PLAN APPROVED BY BOARD OF COMMISSIONERS PURSUANT TO APPLICATION FOR REZONING NO. Z-20 (2015) – APRIL 21, 2015





# OFFICIAL MINUTES OF COBB COUNTY BOARD OF COMMISSIONERS ZONING HEARING AS TO APPLICATION FOR REZONING Z-20 (2015) – APRIL 21, 2015

## MINUTES OF ZONING HEARING COBB COUNTY BOARD OF COMMISSIONERS **APRIL 21, 2015** 9:00 A.M.

The Board of Commissioners Zoning Hearing was held on Tuesday, April 21, 2015 at 9:00 a.m. in the second floor public meeting room of the Cobb County building, Marietta, Georgia. Present and comprising a quorum of the Board were: ECELYE MAR 1 3 2018

Vice Chair JoAnn Birrell Commissioner Lisa Cupid Commissioner Bob Ott Commissioner Bob Weatherford

Chairman Tim Lee – not present

**Z-20** BK PROPERTIES, LP (owner) requesting Rezoning from O&I, NS and R-20 to OS for the purpose of Office and Warehouse Distribution in Land Lots 498, 499, 510, and 511 of the 16th District. Located on the northeasterly side of Chastain Meadows Parkway, and the westerly side of Bells Ferry Road, south of Big Shanty Road. (Previously continued by Staff until the March 3, 2015 Planning Commission hearing and previously continued by the Planning Commission from their March 3, 2015 hearing)

> The public hearing was opened and Mr. Kevin Moore, Mr. Michael Stine, Dr. Hilda Hatzell, Ms. Martha Williams, Mr. Mike Williams, and Ms. Rolanda Williams addressed the Board. Following presentation and discussion, the following motion was made:

> MOTION: Motion by Birrell, second by Weatherford, to approve Z-20 to the OS zoning category, subject to:

- Specific to site plan received by the Zoning Division April 17, 2015, with the 700 building for office use only (attached and made a part of these minutes)
- Letters of agreeable conditions from Mr. Kevin Moore dated December 4, 2014, March 20, 2015, April 2, 2015, and April 17, 2015 (attached and made a part of these minutes)
- Establish a 50 foot buffer on the Bells Ferry Road side of the property and delete this buffer to the R-20 zoning category
- Establish a 35 foot buffer and berm with black chain-link vinyl coated fence along the northern property line and delete this buffer to the R-20 zoning
- Truck deliveries allowed Monday through Friday from 7:00 a.m. until 6:00 p.m. (no Saturday or Sunday deliveries) to the 600 building only
- All work to be done inside
- No outdoor storage
- No access to Bells Ferry Road



## MINUTES OF ZONING HEARING COBB COUNTY BOARD OF COMMISSIONERS APRIL 21, 2015 9:00 A.M.

The Board of Commissioners Zoning Hearing was held on Tuesday, April 21, 2015 at 9:00 a.m. in the second floor public meeting room of the Cobb County building, Marietta, Georgia. Present and comprising a quorum of the Board were:

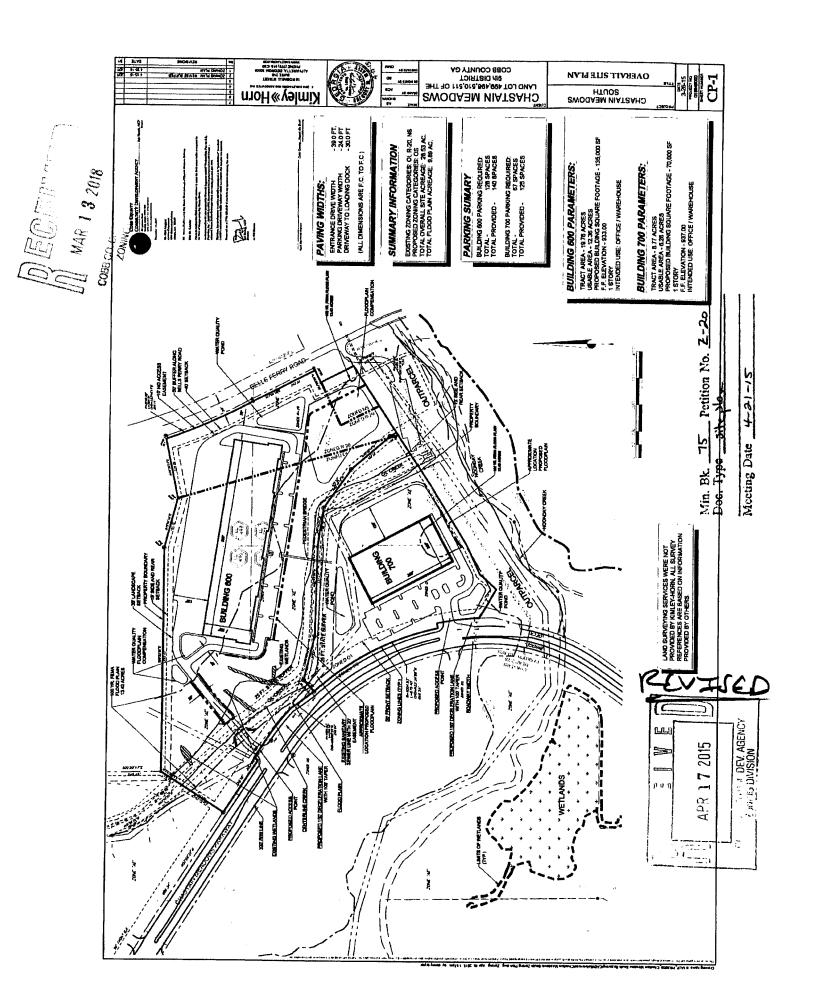
Vice Chair JoAnn Birrell Commissioner Lisa Cupid Commissioner Bob Ott Commissioner Bob Weatherford

Chairman Tim Lee - not present

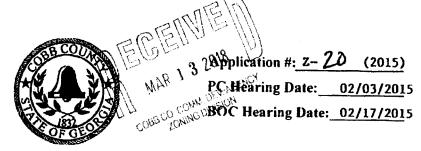
## Z-20 (CONT.)

- Maintenance of greenspace/park of 2.5 acres
- Water and Sewer Division comments and recommendations, not otherwise in conflict
- Stormwater Management Division comments and recommendations, not otherwise in conflict
- Cobb DOT comments and recommendations, not otherwise in conflict
- Owner/developer to enter into a Development Agreement pursuant to O.C.G.A. §36-71-13 for dedication of system improvements to mitigate traffic concerns

VOTE: TIED 2-2, Lee absent, Cupid and Ott opposed



Mouting Litts 4-21-15



## Summary of Intent for Rezoning

Part 1.	Reside	ntial Rezoning Information (attach additional information if needed)	******
	a)	Proposed unit square-footage(s): Not Applicable.	
	b)	Proposed building architecture:	
	c)	Proposed selling prices(s):	<u> Eco</u> = 4254
	d)	List all requested variances:	
			•
• • • • • • •	••••••	++++++++++++++++++++++++++++++++++++++	
Part 2.	Non-res	sidential Rezoning Information (attach additional information if needed)	
	a)	Proposed use(s): Office and warehouse distribution as allowe	d under
	the	OS zoning category	
	b)	Proposed building architecture: Architecturally designed tilt wall	concrete
	cons	truction similar in design to the existing buildings within	<del></del>
	c)	Proposed hours/days of operation: Monday-Friday - 7 a.m6 p.m.;	
	Satu	rdays - 8 a.m2 p.m. Hours may vary as determined by indi	vidual tenants.
	d)	List all requested variances: This project lies within the Town Con	tom Orion law
	Dist:	rict, and the master planned, parkwide signage, landscaping scaping, street, and site lights do not conform with the Over	, and
	Appl	icant requests that current parkwide standards be allowed for	or this development.
Part.		Pertinent Information (List or attach additional information if needed)	
	Appl	icant will be providing a flood plain study with the Applica	ition
	for l	Rezoning to allow for manipulation of the flood plain throug	gh flood
	plair	n compensation. This report will be submitted to Cobb Count ideration and approval by mid-December 2014.	
•••••	*******	***************************************	
Part 4.	ls any	of the property included on the proposed site plan owned by the Local, State, or Federa	d Government?
	(Please	list all Right-of-Ways. Government owned lots. County owned parcels and/or remnan	ts, etc., and attach a
	plat cle	arly showing where these properties are located). None known at this time.	<del></del>
• • • • • • • • • • • • • • • • • • • •	*****		*****
Part 5.	Is this a Notice o	pplication a result of a Code Enforcement action? No $X$ ; Yes (If yes, attach a copy of Violation and/or tickets to this form).	of the
		MOORE INGRAM JOHNSON & STEELE, LLP	
	Applica	nt signature: BY: Date: December 4,	2014
	Annlica	J./Kevin Moore; Georgia Bar No. 519728  nt name (printed); Attorneys for Applicant and Property Owner	
Appl 1		specifically reserves the right to amend any information se	t forth in
the S	ummar	y of Intent for Rezoning, or any part of the Application fo	r Rezoning,
at an	y tim	e during the rezoning process.	Revised August 21, 2013

MOORE INGRAM JOH

JOHN H. MOORE JOYCE W. HARPER STEPHEN C. STEELE CAREY E. OLSON WILLIAM R. JOHNSON 14 CHARLES E. PIERCE ROBERT D. INGRAM<sup>†</sup> WILMA R. BUSH J. BRIAN O'NEIL GREGORY H. FULLER G. PHILLIP BEGGS TODD I. HEIRD\* ELDON L. BASHAM MATTHEW J. HOWARD JERE C. SMITH CARLA G. WESTER® CLAYTON O. CARMACK AMY L. JETT KEVIN B. CARLOCK<sup>†</sup> RYAN M. INGRAM ALEXANDER T. GALLOWAY IIIT SHAWN G. SHELTON J. KEVIN MOORE D. AUSTIN GILLIS RODNEY R. MCCOLLOCH SUSAN 8, STUART SARAH H. BEST\* BRIAN D. SMITH RYAN C. EDENS\* HARRY R. TEAR III JULIE C. FULLER\* W. TROY HART! JODI B. LODEN\* JEFFREY A. DAXE

KIM A. ROPERT

VICTOR P. VALMUS

ANGELA H. RMITH T

ANGELA D. TARTLINE

CHRISTOPHER C. MINGLEDORFF

ALEXANDER B. MORRISON® DOUGLAS W. BUTLER, JR. KRISTEN C. STEVENSON TAMMI L. BROWN DAVID A. HURTADO J. MARSHALL WEHUNT JONATHAN J. SMITH

TRISTAN B. MORRISON\*\*\*\*

WILLIAM B. WARIHAY!

MARIETTA, GEORGIA EMERSON OVERLOOK 326 ROSWELL ST MARIETTA, GEORGIA 3008 TELEPHONE (770) 428-1486

KNOXVILLE, TENNESSEE 08 N. GEDAR BLUFF RD • STE 60 KNOXVILLE, TENNESSEE 37823 TELEPHONE (865) 692-9039

JACKSONVILLE, FLORIDA ERWOOD PARK BLVD • BLDG 20 JACKBONVILLE, FLORIDA 3225 TELEPHONE (904) 428-1485 10151 DEER

> NASHVILLE, TENNESSEE 3200 WEST END AVE - STE 500 NASHVILLE, TENNESSEE 37203 TELEPHONE (615) 425-7347

LEXINGTON, KENTUCKY 2333 ALEXANDRIA DRIVE LEXINGTON, KENTUCKY 4050 TELEPHONE (502) 410-8021

CHARLESTON, SOUTH CAROLINA 885 ISLAND PARK DR • STE B CHARLESTON, SOUTH CAROLINA 29492 TELEPHONE (843) 302-0002

ORLANDO, FLORIDA 7360 W. SAND LAKE RD • STE 500 ORLANDO, FLORIDA 32819 TELEPHONE (407) 367-6233

COLLEEN K. HORN\*\*\*\*\* DAVID J. OTTEN JONATHAN S. FUTRELL NORBERT D. HUMMEL, IV DAVID P. CONLEY B. CHASE ELLEBY TYLER R. MORGAN

MARIANNA L. JABLONSKI\* LOURDES SANCERNI-FULTONS LEAH C. FOX\* ALISHA I. WYATT-BULLMAN J. DANIEL COLE RYAN S. ROBINSON JOSEPH D. SHELLEY LESLIE S. SMITH CHRISTOPHER L. JOHNSON CHRISTIAN H. LAYCOCK LIZA D. HARRELL" JESSICA A. KING JOHN A. EARLY CHRISTOPHER W. SHERMAN\* JESS E. MAPLES\*. FREDERICK F. FISHER... KENNETH D. HALL

RAHUL SHETH GRANT 8. TALL NIGEL P. VORBRICH\* KIMBERLY E. THOMPSON E. SHANE BRANHAM\* BRENT R. LAMAN® CHRISTOPHER R. BROOKS

OF COUNSEL: JOHN L. SKELTON, JR.<sup>†</sup>

ALSO ADMITTED IN TH ALSO ADMITTED IN PL ALSO ADMITTED IN CA ALSO ADMITTED IN TX ALSO ADMITTED IN KY ALSO ADMITTED IN SC ALBO ADMITTED IN NO ALBO ADMITTED IN IN ADMITTED ONLY IN TH ADMITTED ONLY IN FL ADMITTED ONLY IN SC ADMITTED ONLY IN KY

March 20, 2015

## Hand Delivered

Mr. Jason A. Campbell Planner III Zoning Division Cobb County Community Development Agency Suite 400 1150 Powder Springs Road Marietta, Georgia 30064

RE:

Applicant/Property Owner:

Application for Rezoning - Application No. Z-20 (2015)

BK Properties, LP

Property:

29.94 acres, more or less, located on the northeasterly side of Chastain Meadows Parkway, the westerly side of Bells ferry Road, southerly of Big Shanty Road, Land Lots 498, 499, 510, and 511, 16th District,

2<sup>nd</sup> Section, Cobb County, Georgia

Min. Bk. 75 Petition No. Z-20 Dac. Type letter Meeting Date 4-21-15

Dear Jason:

On behalf of the Applicant and Property Owner, BK Properties, LP, enclosed are revised Site Plans prepared for the Applicant by Kimley-Horn and Associates, Inc. dated and last revised March 16, 2015, with regard to the above-referenced Application for Rezoning. These revised Site Plans supersede those initially submitted with the subject Application on or about December 4, 2014, as well as any other subsequent plans. We, therefore, respectfully request the revised Site Plans submitted herewith be taken into consideration with the Application from this date forward.

Mr. Jason A. Campbell Planner III Zoning Division Cobb County Community Development Agency Page 2 of 2 March 20, 2015

Petition No. Meeting Date 4-21-15

Continued

Thank you for your assistance in this request. If you should have any questions or require additional information, please do not hesitate to contact me.

With kindest regards, I remain

Very truly yours,

MOORE, INGRAM, JOHNSON & STEELE, LLP

JKM:cc **Enclosures** 

Canton Road Neighbors (With Copy of Enclosure)

> BK Properties, LP (With Copy of Enclosure)

MARIETTA, GEORGIA
EMERSON OVERLOOK
328 ROSWELL BT
MARIETTA, GEORGIA 50060
TELEPHONE (770) 429-1499
NOXVILLE, TENNESS\*\*
N. GEDAR BLUFF
N. GEDAR BLUFF
N. GEORGIA MOORE INGRAM JOHN

JOHN H. MOORE STEPHEN C. STEELE WILLIAM R. JOHNSON ! ROBERT D. INGRAM<sup>1</sup> J. BRIAN O'NEIL G. PHILLIP BEGGS ELDON L. BASHAM MATTHEW J. HOWARD JERE C. BMITH CLAYTON O. CARMACK KEVIN B. CARLOCK<sup>†</sup> ALEXANDER T. GALLOWAY #17 J. KEVIN MOORE RODNEY R. MCCOLLOCH SUSAN S. STUART BRIAN D SMITH HARRY R. TEAR III W. TROY HART !! JEFFREY A. DAXE KIM A. ROPERT VICTOR P. VALMUS

ANGELA H. SMITH

ANGELA D. TARTLINE

CHRISTOPHER C. MINGLEDORFE

JOYCE W. HARPER CAREY E. OLSON: CHARLES E. PIERCE WILMA R. BUSH GREGORY H. FULLER TODD I. HEIRD ALEXANDER B. MORRISON DOUGLAS W. BUTLER, JR. CARLA C. WESTER® AMY L. JETT RYAN M. INGRAM SHAWN G. SHELTON D. AUSTIN GILLIS KRISTEN C. STEVENSON SARAH H. BEST\*1 RYAN C. EDENS\* JULIE C. FULLER\* JODI B. LODEN® TAMMI L. BROWN DAVID A. HURTADO J. MARSHALL WEHUNT HTIME ,L NAHTANOL

TRISTAN B. MORRISON\*\*\*\*

WILLIAM B. WARIHAY!

KNOXVILLE, TENNESSEE 08 N. CEDAR BLUFF RD • STE 800 KNOXVILLE, TENNESSEE 37923 TELEPHONE (865) 692-9039

JACKSONVILLE, FLORIDA ERWOOD PARK BLVD • BLDG 200 JACKSONVILLE, FLORIDA 32256 TELEPHONE (804) 428-1465 18151 DEEL

MASHVILLE, TENNESSEE 3200 WEST END AVE • STE 500 NASHVILLE, TENNESSEE 37203 TELEPHONE (615) 425-7347

LEXINGTON, KENTUCKY 2333 ALEXANDRIA DRIVE LEXINGTON, KENTUCKY 40504 TELEPHONE (502) 410-8021

CHARLESTON, SOUTH CAROLINA 865 ISLAND PARK DR = STE B CHARLESTON, SOUTH CAROLINA 29492 TELEPHONE (843) 302-8002

ORLANDO, FLORIDA 7580 W. BAND LAKE RD • STE ORLANDO, FLORIDA 32819 TELEPHONE (407) 367-6233

April 2, 2015

TYLER R. MORGAN MARIANNA L. JABLONSKI LOURDES SANCERNI-FULTON LEAH C. FOX\* ALISHA I. WYATT-BULLMAN<sup>1</sup> J. DANIEL COLE RYAN S. ROBINSON JOSEPH D. SHELLEY LESLIE S. SMITH CHRISTOPHER L. JOHNSON CHRISTIAN H. LAYCOCK

LIZA D. HARRELL"

JESS E. MAPLES\*

KENNETH D. HALL

FREDERICK F. FISHER ...

CHRISTOPHER W. SHERMAN

JESSICA A. KING

JOHN A. EARLY

RAHUL SHETH GRANT S. TALL NIGEL P. VORBRICH\* KIMBERLY E. THOMPSON E. SHANE BRANHAM BRENT R. I AMAN' CHRISTOPHER R. BROOKS


OF COUNSEL: JOHN L. SKELTON, JR.1

ALSO ADMITTED IN TH ALSO ADMITTED IN FL ALBO ADMITTED IN CA ALSO ADMITTED IN TX ALSO ADMITTED IN AL ALEG ADMITTED IN KY ALBO ADMITTED IN SC ALSO ADMITTED IN NO ALSO ADMITTED IN IN ADMITTED ONLY IN TH ADMITTED ONLY IN FL

ADMITTED ONLY IN SC ADMITTED ONLY IN KY

## Hand Delivered

Mr. Jason A. Campbell Planner III Zoning Division Cobb County Community Development Agency Suite 400 1150 Powder Springs Road Marietta, Georgia



RE: Application for Rezoning - Application No. Z-20 (2015)

Applicant/Property Owner:

BK Properties, LP

Property:

29.94 acres, more or less, located on the northeasterly side of Chastain Parkway, the westerly side of Bells Ferry Road. southerly of Big Shanty Road, Land Lots 498. 499, 510, and 511, 16<sup>th</sup> District, 2<sup>nd</sup> Section,

Cobb County, Georgia

Petition No. 2-20 Min. Bk. 75 Doc, Type Meeting Date 4-21-15

Dear Jason:

The undersigned and this firm represent BK Properties, LP, the Applicant and Property Owner (hereinafter collectively referred to as "Applicant"), in its Application for Rezoning with regard to a total tract of 29.94 acres, more or less, located on the northeasterly side of Chastain Meadows Parkway and the westerly side of Bells Ferry Road; southerly of Big Shanty Road, Land Lots 498, 499, 510, and 511, 16th District, 2nd Section, Cobb County, Georgia (hereinafter referred to as the "Property" or the "Subject Property"). After meetings with planning and zoning staff; discussions and meetings with area residents and representatives of area community associations; reviewing the staff comments and recommendations; and reviewing the uses of surrounding properties, we have been authorized by the Applicant to submit this letter of

Mr. Jason A. Campbell
Planner III
Zoning Division
Cobb County Community Development Agency
Page 2 of 6
April 2, 2015

Petition No. 2-20
Meeting Date 4-21-15
Continued

agreeable stipulations and conditions, which, if the Application for Rezoning is approved, as submitted, shall become a part of the grant of the requested zoning and shall be binding upon the Subject Property. The proposed stipulations are as follows:

- (1) Applicant seeks rezoning of the Subject Property from the existing zoning categories of Office Institutional ("OI"), Neighborhood Shopping ("NS"), and R-20 to the proposed zoning category of Office/Services ("OS"), site plan specific to the revised Overall Site Plan prepared for Applicant by Kimley Horn and Associates, Inc., dated and last revised March 16, 2015, and submitted to the Zoning Office on March 20, 2015. A reduced copy of the revised Overall Site Plan is attached hereto for ease of reference as Exhibit "A" and incorporated herein by reference.
- (2) The buildings within the proposed development shall be architecturally designed tilt wall concrete construction, substantially similar in design and exterior elevation to existing buildings within the Chastain Meadows Parkway complexes. Photographs of the proposed buildings are attached collectively as Exhibit "B" and incorporated herein by reference.
- (3) Security lighting on the proposed buildings shall be wall packs, hooded, environmentally sensitive and shall be fitted with non-glare lenses and cut off shields to prevent light from extending beyond the property line.
- (4) Lighting fixtures for customer and parking areas shall be environmentally sensitive, shoe-box style and shall be fitted with non-glare lenses and cut off shields to prevent light from extending beyond the property line. All lighting shall comply with Cobb County Code requirements.
- (5) Access to the proposed development shall be from Chastain Meadows Parkway only. There shall be no access to the proposed development from Bells Ferry Road. A ten (10) foot "no access" easement shall be conveyed to Cobb County along the Subject Property's road frontage on Bells Ferry Road.
- (6) Signage for the proposed development shall be located on Chastain Meadows Parkway and shall be consistent with the design, finish, materials, and colors used for buildings within the center. Signage shall be ground-based, monument style, and shall comply with Cobb County Zoning Codes and Ordinances. No signage shall be located on Bells Ferry Road.

Mr. Jason A. Campbell Planner III Zoning Division Cobb County Community Development Agency Page 3 of 6 April 2, 2015

Restriction No. 2-20
Meeting Date 4-21-15
Continued

- (7) Stormwater management and detention shall comply in all respects with applicable Cobb County Code; as well as state and federal regulations.
- (8) There shall be a fifty (50) foot landscape buffer adjacent to Bells Ferry Road, with landscaping and berming as more particularly shown and reflected on Exhibit "C," attached hereto and incorporated herein by reference. Additionally, there shall be a twenty-five (25) foot landscape buffer along the northern boundary of the Subject Property. Such landscape buffers shall comply in all respects with applicable Cobb County buffer ordinances to establish visual screening from adjoining properties. All trees to be planted in landscape buffer areas shall be a minimum of six (6) feet in height at planting.
- (9) All landscaping referenced herein shall be approved by the Cobb County Arborist as part of the plan review process and incorporated into the overall landscape plan for the proposed development.
- (10) The District Commissioner shall have the authority to approve minor modifications to these stipulations and the Overall Site Plan as the development proceeds through the Plan Review process and thereafter. For purposes of this paragraph, any modifications that increase density; reduce the size or composition of an approved buffer or landscape strip to adjacent property; relocate a structure closer to a property line; or, increase the height of a building adjacent to property which are in direct contradiction to or conflict with the foregoing stipulations, will come back through the public hearing process as an "Other Business" Application."
- (11) All landscape and buffer areas may be penetrated for purposes of access, utilities, and stormwater management; including, but not limited to, detention/retention facilities, drainage facilities, and any and all slopes or other required engineering features of the foregoing.
- (12) Subject to the submitted Site Plan, Applicant shall comply with all county development standards and ordinances relating to project improvements, including stormwater management, detention, hydrology, and downstream considerations; except as approved by the Board of Commissioners, Department of Transportation, or Community Development Agency, as their authority may allow.

Mr. Jason A. Campbell Planner III Zoning Division Cobb County Community Development Agency Page 4 of 6 April 2, 2015

DECLETT 3 2018
Petition No. 2-20 Meeting Date 4-24-15 Continued

- (13) Applicant agrees to the following system improvements to mitigate traffic concerns:
  - (a) Installation of deceleration lanes, a minimum of one hundred fifty (150) feet in length, together with a one hundred (100) foot taper, at each access point, as shown and reflected on the revised Overall Site Plan.
- (14) Applicant agrees to the establishment of a publicly dedicated green space consisting of approximately 2.6 acres adjacent to Bells Ferry Road and the Noonday Creek Multi-Use Trail head area, as more specifically shown on the Site Plan attached hereto as Exhibit "D" and incorporated herein by reference. Such dedicated green space shall be for public use and enjoyment; however, responsibility of maintenance shall remain with Applicant, or its transferee or assignee (any future owner of the Subject Property). The designated green space shall be prepared in such a manner as to provide passive enjoyment by the public.
- (15) There shall be no vehicular access from the Property to the Noonday Creek Multi-Use Trail or trail head parking area.
- (16) Applicant confirms by this letter that a professional, independent wetlands delineation study of the Property, and surrounding area, has been conducted and completed. The referenced, revised Site Plan incorporates the results of such study. Applicant agrees to comply with any further comments or recommendations of Cobb County Stormwater Division during the plan review and permitting process.
- (17) Applicant agrees to the installation of a privacy fence, a minimum of six (6) feet in height, along any shared residential property, where no such fence currently exists.
- (18) Applicant agrees that semi-trailer truck deliveries shall be limited to the following hours: 7:00 a.m. to 6:00 p.m., Monday Friday.

We believe the requested zoning, pursuant to the revised Overall Site Plan and the stipulations set forth herein, is an appropriate use of the Subject Property. The proposed use takes into consideration the challenges of location and topography posed by the Subject Property; as well as the challenges placed upon the Property by Cobb County and its classifications and

Mr. Jason A. Campbell Planner III Zoning Division Cobb County Community Development Agency Page 5 of 6 April 2, 2015

Petition No. 2-20
Meeting Date 4-21-15
Continued

restrictions within the zoning and future land use categories. We appreciate very much your assistance and consideration; as well as that of the Cobb County Planning Commission and Cobb County Board of Commissioners, in this request.

With kindest regards, I remain

Very truly yours,

MOORE,,INGRAM, JOHNSON & STEELE, LLP

. Kevin Moore

## JKM:cc

#### Attachments

.. (

Cobb County Board of Commissioners:

Timothy D. Lee, Chairman

JoAnn Birrell

Lisa N. Cupid

Robert J. Ott

Bob Weatherford

(With Copies of Attachments)

Cobb County Planning Commission

Mike Terry, Chairman

**Judy Williams** 

Christi S. Trombetti

Galt Porter

Skip Gunther

(With Copies of Attachments)

Carol Brown

Canton Road Neighbors

(With Copies of Attachments)

Mr. Jason A. Campbell Planner III Zoning Division Cobb County Community Development Agency Page 6 of 6 April 2, 2015



c: Phil Blackwell
Christopher Gable
Area Residents
(With Copies of Attachments)

BK Properties, LP (With Copies of Attachments)

Petition No. 2-20
Meeting Date 4-21-15
Continued

## MOORE INGRAM JOHNSON MESTEELE A LIMITED LIABILITY PARTNE WWW.MIJS.COM

JOHN H. MOORE STEPHEN C. STEELE WILLIAM R. JOHNSON ! ROBERT D. INGRAM! J. BRIAN D'NEIL G. PHILLIP BEGGS ELDON L. BASHAM MATTHEW J. HOWARD JERE C. SMITH CLAYTON D. CARMACK KEVIN B. CARLOCK ! ALEXANDER T. GALLOWAY IIIT J. KEVIN MOORE RODNEY R. MCCOLLOCK SUSAN S. STUART BRIAN D. SMITH HARRY R. TEAR III W. TROY HART ! JEFFREY A. DAXE KIM A. ROPERT VICTOR P. VALMUS ANGELA H. SMITH CHRISTOPHER G. MINGLEDORFF+

ANGELA D. TARTLINE

JOYCE W. HARPER CAREY E. OLSON CHARLES E. PIERCE WILMA R. BUSH GREGORY H. FULLER\* TODO I. HEIRD\* ALEXANDER B. MORRISON DOUGLAS W. BUTLER, JR. CARLA G. WESTER AMY L. JETT RYAN M. INGRAM SHAWN G. SHELTON D. AUSTIN CILLIS KRISTEN C. STEVENSON SARAH H. BEST\*1 RYAN C. EDENS JULIE C. FULLER JOD! B. LODEN\* TAMMI L. BROWN DAVID A. HURTADO J. MARSHALL WEHUNT JONATHAN J. SMITH TRISTAN B. MORRISON .... WILLIAM B. WARIHAY

MARIETTA, GEORGIA EMERSON OVERTOON
326 ROSWILL-ET
MARIETTA, GEORGIA 39000
TELEPHONE (770) (20)1899 KNOXVILLE, TENRESEE OR N. CEDAR BLUFF RD & STE 500 KNOXVILLE, TENNESSEE, 37478 TELEPHONE (865) 692-8039

ODE CO COME JACKSONVILLE, FLORIDA (COMMINISTRE PROPERTIES PROPERTIE

NASHVILLE, TENNESSEE 3200 WEST END AVE . STE 500 NASHVILLE, TENNESSEE 37203 TELEPHONE (615) 425-7347

LEXINGTON, KENTUCKY 2333 ALEXANDRIA DRIVE LEXINGTON, KENTUCKY 4050 TELEPHONE (502) 410-6021

CHARLESTON, SOUTH CAROLINA 885 ISLAND PARK DR • STE B CHARLESTON, SOUTH CAROLINA 29492 TELEPHONE (843) 302-0002

ORLANDO, FLORIDA 7380 W. SAND LAKE RD • STE 500 ORLANDO, FLORIDA 32819 TELEPHONE (407) 367-8233 OCLEEN K. HORN .... JONATHAN & FUTRELL NORGERY D. HUMMEL, IV DAVID P. CONLEY 8. CHASE ELLERY LOURDES SANCERNI-FULTON?

YOMING DI TYLER R. MORGAN MARIANNA L. JABLONSKI® LEAH C. FOX\* ALISHA I. WYATT-BULLMAN! J. DANIEL COLE RYAN S. ROBINSON JOSEPH D. SHELLEY LESLIE S. SMITH CHRISTOPHER L. JOHNSON CHRISTIAN H. LAYCOCK LIZA D. HARRELL " JESSICA A. KING JOHN A. EARLY CHRISTOPHER W. SHERMAN\* JESS E. MAPLES

FREDERICK F. FISHER...

KENNETH D. HALL

RAHUL SHETH GRANT B. TALL NIGEL P. VORBRICH! KIMBERLY E. THOMPSON E. SHANE BRANHAM BRENT R. LAMAN СНЯІЗТОРНЕЯ Я. ВПОСКЗ


OF COUNSEL! JOHN L. SKELTON, JR.

AL IN CONTINUE OF THE ALSO ADMITTED IN FI ALSO ADMITTED IN CA ALBO ADMITTED IN TX ALSO ADMITTED IN AL ALSO ADMITTED IN KY ALSO ADMITTED IN SC ALEG ADMITTED IN NO ALSO ADMITTED IN IN ADMITTED ONLY IN TH ADMITTED ONLY IN FL ADMITTED ONLY IN KY

April 17, 2015

## Hand Delivered

Mr. Jason A. Campbell Planner III Zoning Division Cobb County Community Development Agency Suite 400 1150 Powder Springs Road Marietta, Georgia 30064



7	•
ĸ	H٠
1	1

Application for Rezoning - Application No. Z-20 (2015) Applicant/Property Owner: Property:

BK Properties, LP

Min. Bk. 75 Petition No. Z-20 Doc. Type Meeting Date

29.94 acres, more or less, located on the northeasterly side of Chastain Meadows Parkway, the westerly side of Bells ferry Road, southerly of Big Shanty Road, Land Lots 498, 499, 510, and 511, 16th District, 2<sup>nd</sup> Section, Cobb County, Georgia

#### Dear Jason:

On behalf of the Applicant and Property Owner, BK Properties, LP, enclosed are revised Site Plans prepared for the Applicant by Kimley-Horn and Associates, Inc. dated March 26, 2015, and last revised April 15, 2015, with regard to the above-referenced Application for Rezoning. Please note this new, revised Plan provides for an expanded buffer of thirty-five (35) feet along the northerly boundary of the Subject Property, consistent with the Planning Commission's recommendations.

Mr. Jason A. Campbell Planner III Zoning Division

Cobb County Community Development Agency

Page 2 of 2 April 17, 2015 Petition No.

Z-20 +-21-15

Meeting Date

Continued

These revised Site Plans supersede those submitted with the Application on or about December 4, 2014, and revised Site Plans filed on March 20, 2015; as well as any other subsequent Plans. We, therefore, respectfully request the revised Site Plans submitted herewith be taken into consideration with the Application from this date forward; and specifically, shall supersede and replace in full the Site Plan referenced in the letter of agreeable stipulations and conditions dated and filed with your office April 2, 2015.

Thank you for your assistance in this request. If you should have any questions or require additional information, please do not hesitate to contact me.

With kindest regards, I remain

Very truly yours,

MOORE, INGRAM, JOHNSON & STEELE, LLP

. Kevin Moore

JKM:cc Enclosure

c: Cobb County Board of Commissioners:

Timothy D. Lee, Chairman JoAnn Birrell Lisa N. Cupid Robert J. Ott Bob Weatherford (With Copy of Enclosure)

Canton Road Neighbors (With Copy of Enclosure)

Phil Blackwell Bells Ferry Civic Association (With Copy of Enclosure)

BK Properties, LP (With Copy of Enclosure)

# OFFICIAL MINUTES OF COBB COUNTY BOARD OF COMMISSIONERS ZONING HEARING AS TO APPLICATION FOR REZONING Z-20 (2015) – MAY 19, 2015

MINUTES OF ZONING HEARING COBB COUNTY BOARD OF COMMISSIONERS MAY 19, 2015 9:00 A.M.

The Board of Commissioners Zoning Hearing was held on Tuesday, May 19, 2015 at 9:00 a.m. in the second floor public meeting room of the Cobb County building, Marietta, Georgia. Present and comprising a quorum of the Board were:

Chairman Tim Lee Commissioner JoAnn Birrell Commissioner Lisa Cupid Commissioner Bob Ott Commissioner Bob Weatherford

## PENDING CASE

Due to a tie vote at the April 21, 2015 Board of Commissioners Zoning Hearing and according to Section 11-D of the *Board of Commissioners Zoning and Land Use Procedures*, petition Z-20 (BK Properties, LP) was considered *pending* (see page 7 of the April 21, 2015 Board of Commissioners Zoning Hearing). Therefore, the following vote was taken:

VOTE: ADOPTED 3-2, Cupid, Ott opposed

2017 PAID AD VALOREM PROPERTY TAX RECIEPTS FOR SUBJECT PROPERTY (TAX PARCEL NOS. 16049800600; 16049900020; 16051000010; AND 16051100020)



 CARLA JACKSON CHELLY MCDUFFIE
 TAX COMMISSIONER CHIEF DEPUTY

 Phone:
 770-528-8600

 Fax:
 770-528-8679

Printed: 3/13/2018

MAR 1 3 2016 obb County Online Tax Receipt

Thank you for your pave
COBB CO COMMO DIVISION Payer: BK PROPERTIES LP

#### **BK PROPERTIES LP**

Payment Date: 10/11/2017

Tax Year	Parcel ID	Due Date		Appeal Amount		Taxes Due
2017	16049800600	10/15/2017	Pay:	N/A	or	\$0.00
Interest	Penalty	Fees	Total Due	Amount Paid		Balance
\$0.00	\$0.00	\$0.00	\$0.00	\$15,386.31		\$0.00




Scan this code with your mobile phone to view this



CARLA JACKSON CHELLY MCDUFFIE Phone:

TAX COMMISSIONER CHIEF DEPUTY 770-528-8600 770-528-8679



#### **BK PROPERTIES LP**

Payment Date: 10/11/2017

Tax Year	Parcel ID	Due Date		Appeal Amount		Taxes Due
2017	16049900020	10/15/2017	Pay:	N/A	or	\$0.00
Interest	Penalty	Fees	Total Due	Amount Paid		Balance
\$0.00	\$0.00	\$0.00	\$0.00	\$3,843.31		\$0.00



Scan this code with your mobile phone to view this



 CARLA JACKSON
 TAX COMMISSIONER

 CHELLY MCDUFFIE
 CHIEF DEPUTY

 Phone
 770-528-8600

 Fax:
 770-528-8679

Printed: 3/13/2018 Thank you for your payment! COMPANION STORY

BK PROPERTIES LP

#### **BK PROPERTIES LP**

Payment Date: 10/11/2017

Tax Year	Parcel ID	Due Date		Appeal Amount		Taxes Due
2017	16051000010	10/15/2017	Pay:	N/A	or	\$0.00
Interest	Penalty	Fees	Total Due	Amount Paid		Balance
\$0.00	\$0.00	\$0.00	\$0.00	\$10,433.08		\$0.00



Scan this code with your mobile phone to view this




 CARLA JACKSON
 TAX COMMISSIONER

 CHELLY MCDUFFIE
 CHIEF DEPUTY

 Phone:
 770-528-8600

 Fax:
 770-528-8679



BK PROPERTIES LP

#### **BK PROPERTIES LP**

Payment Date: 10/11/2017

Tax Year	Parcel ID	Due Date		Appeal Amount		Taxes Due
2017	16051100020	10/15/2017	Pay:	N/A	or	\$0.00
Interest	Penalty	Fees	Total Due	Amount Pald		Balance
\$0.00	\$0.00	\$0.00	\$0.00	\$1,664.82		\$0.00



Scan this code with your mobile phone to view this bill!