#### MARCH 20, 2018 ZONING HEARING "OTHER BUSINESS" COMMISSION DISTRICT 2

#### **ITEM OB-013**

#### **PURPOSE**

To consider a site plan and stipulation amendment for Bass Development Corp regarding rezoning application Z-14 of 2013 for property located at the southeastern intersection of Wesley Chapel Road and Chapel Heights Drive in Land Lots 256 and 321 of the 16<sup>th</sup> District (3902 Chapel Heights Drive).

#### **BACKGROUND**

The subject property was rezoned to R-15 in 2013 for a subdivision. In 2016 the property came back through the Other Business process to amend the site plan and stipulations to facilitate development. This amendment relates to the house on lot 15, which is at the southeastern corner of Wesley Chapel Road and Chapel Heights Drive. The applicant has constructed a driveway within the 15' landscape easement area along Wesley Chapel Road. This 15' landscape easement area was approved as part of the 2016 Other Business item. The applicant would like to keep the driveway where it is so cars can pull easily in and out of the garage. If approved, all other stipulations would remain in effect.

#### **STAFF COMMENTS**

Cobb DOT: 1. Per Cobb County Development Standards, recommend driveway be relocated a minimum of 50' from the Wesley Chapel Road intersection; 2. Recommend a deceleration lane on Wesley Chapel Road for the entrance to the Chapel Heights Subdivision, as shown on the final subdivision plat; and 3. Recommend signage be located outside of the right-of-way and roadway easement. Recommend signage be located where it will not impede the line of sight for the driveways or roadways.

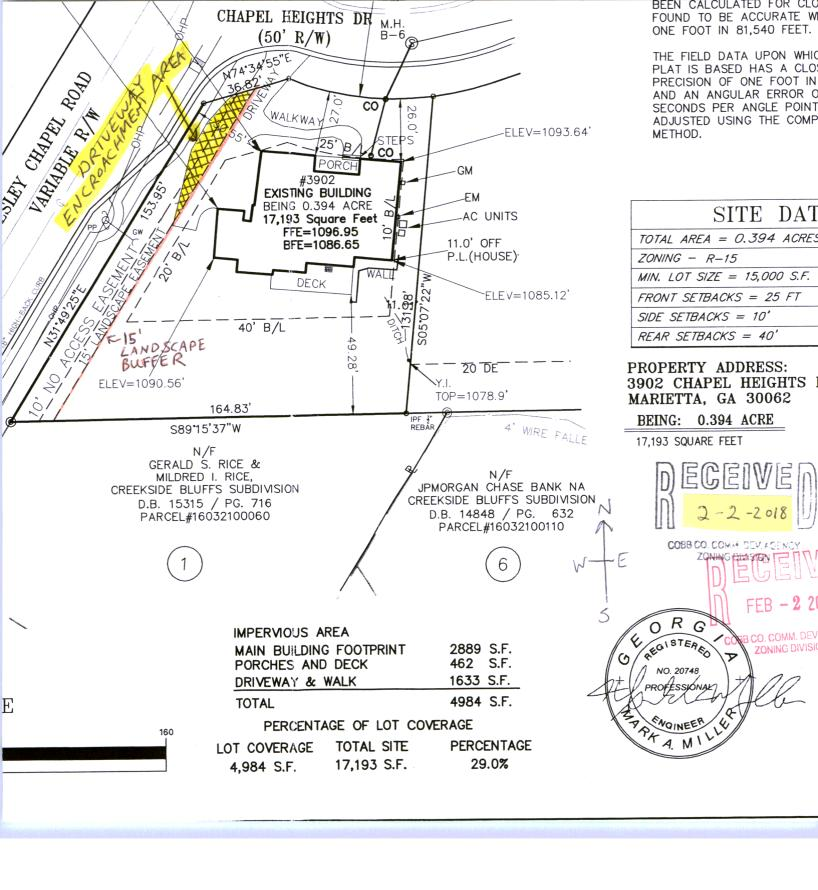
#### RECOMMENDATION

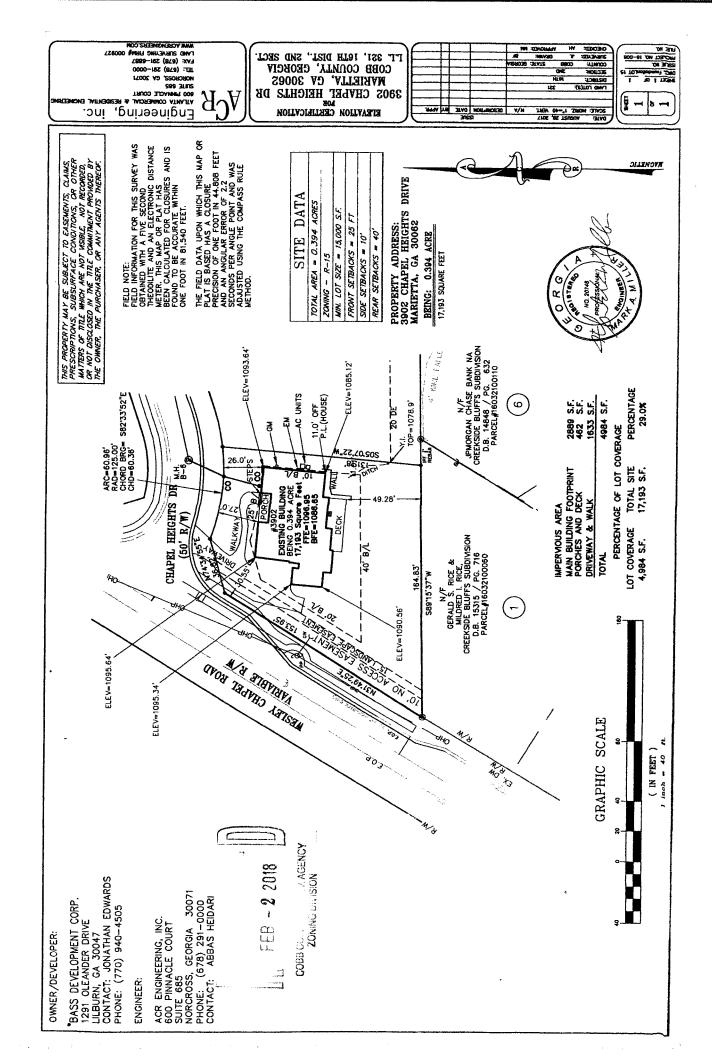
The Board of Commissioners conduct a Public Hearing and consider the proposed site plan and stipulation amendment.

#### **ATTACHMENTS**

Other Business Application and zoning stipulations.

# **Application for "Other Business"** Cobb County, Georgia COBBICC U (Cobb County Zoning Division - 770-528-2035) BOC Hearing Date Requested: MARSH 20, 2018 Applicant: BASS SEVELOPMENT CORP Phone #: 770-915-8879 Address: 1291 OLEANDER DR LIBURY CA. JULY E-Mail: T Strs 1291 @ RISH SCUTTIONS Tom SASS Address: 1291 GLEANBOR DR LIBURO, GA. 30047 (representative's name, printed) Phone #: 770-294-9884 E-Mail: 770-294-9884 (representative's signature) Signed, sealed and delivered in presence of: My commission expires: Notary P<del>ublic</del> Titleholder(s): Sts Sissipping Color Phone #: (property owner's name printed) Address: 1291 OLEAN DER DR L. BURN CA FLOW E-Mail: T-Strs @1291@ SENEWY, LE (Property owner's signature) Signed, sealed and delivered in presence of: My commission experes Notary Public Commission District: \_\_\_\_\_\_\_\_ **Zoning Case:** Size of property in acres: $\frac{399}{}$ Original Date of Hearing: $\frac{9}{}$ Location: 3902 CHAPEL HEIGHTS DR. MARIETTA, GA 30062 (street address, if applicable; nearest intersection, etc.) Land Lot(s): 256 / 31/ District(s): /6 State specifically the need or reason(s) for Other Business: Land sand





PAGE <u>3</u> OF <u>11</u>	APPLICATION NO	Z-14
ORIGINAL DATE OF APPLICATION: _	04-16-13	
ADDI ICANTS NAME	RICHARD DUNCAN	

THE FOLLOWING REPRESENTS THE FINAL DECISIONS OF THE COBB COUNTY BOARD OF COMMISSIONERS

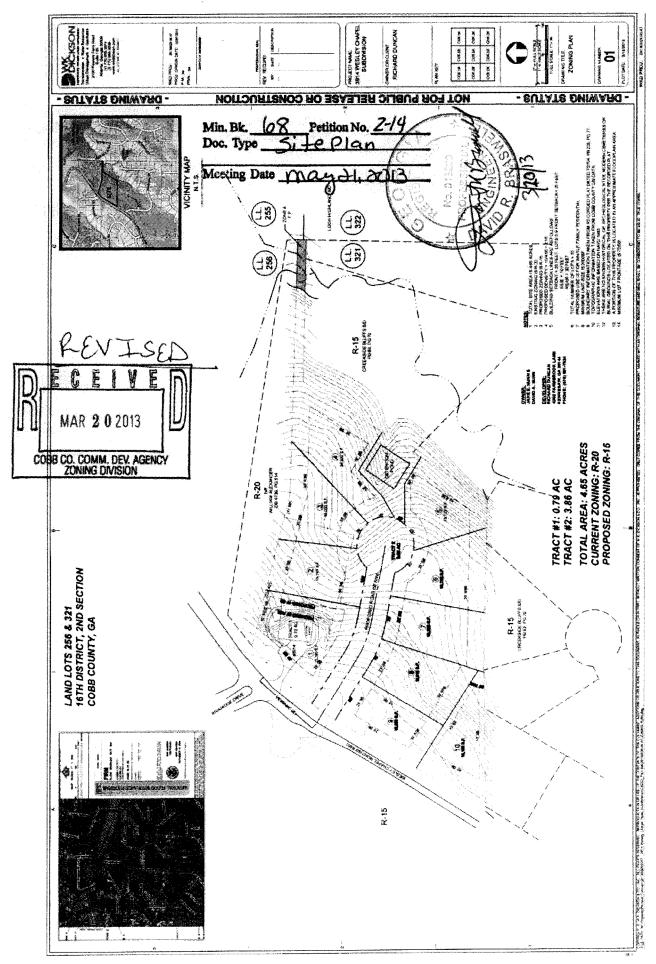
#### **BOC DECISION OF 05-21-13 ZONING HEARING:**

RICHARD DUNCAN (David Nunn and Jane Nunn, owners) requesting Rezoning from R-20 to R-15 for the purpose of a Subdivision in Land Lots 256 and 321 of the 16<sup>th</sup> District. Located on the east side of Wesley Chapel Road, north of Bluffview Drive (3914 Wesley Chapel Road). (Previously held by the Board of Commissioners from their April 16, 2013 hearing)

The public hearing was opened and Mr. Richard Duncan and Mr. Tom Richards addressed the Board. Following presentation and discussion, the following motion was made:

MOTION: Motion by Birrell, second by Ott, to approve Rezoning to the R-15 zoning district subject to:

- Revised site plan received by the Zoning Division March 20, 2013, with the District Commissioner approving minor modifications, noting that the lot layout/configuration may change in Plan Review due to stormwater considerations (attached and made a part of these minutes)
- Maximum of ten homes
- Letter of agreeable conditions from Mr. Richard Duncan corrected date of May 15, 2013 (attached and made a part of these minutes), with the following changes:
  - > Item No. 8 amend end of paragraph: "... detention landscaping and fencing, and a 6 foot chain link fence in the rear of lots 4 and 5."
  - > Item No. 13 add to end of first sentence: "... swales required for stormwater practices and 6 foot chain link fencing behind lots 4 and 5."
  - > Item No. 16 Strike references to "on lot 5" from this paragraph
  - > Item No. 19 add to the end: "After Plan Review, Staff to present stormwater and sewer plans to the District Commissioner for final approval."
  - > Item No. 22 Revise last sentence to read: "The payment of \$28,000.00 will be given to Loch Highland upon issuance of a Land Disturbance Permit."
- Letter of intent regarding sewer tie-in from Mr. Frank Schaffer dated May 17, 2013 (attached and made a part of these minutes)
- Loch Highland agreement letter dated April 19, 2013 (attached and made a part of these minutes)
- Allowance for Georgia native plant rescue prior to Land Disturbance (clearing and grading)
- Planning Commission recommendations, not otherwise in conflict
- Water and Sewer Division comments and recommendations
- Stormwater Management Division comments and recommendations, regarding Stormwater at Plan Review the Stormwater Management Division comments and recommendations will control
- Cobb DOT comments and recommendations
- Owner/developer to enter into a Development Agreement pursuant to O.C.G.A. §36-71-13 for dedication of system improvements to mitigate traffic concerns



, The second sec

	PAGE_5_OF_	
Min. Bk. 💪	Petition No. Z-/	/
Doc. Type	Letter of acrea	bk
Condit	sons	
Mosting Date	May 21, 2013	

# Stipulation Letter

# Stipulation letter for Z-14 Zoning

#### Richard Duncan

### April May 15, 2013

- 1) Applicant seeks rezoning for the subject property from the existing zoning category of R-20 to the proposed zoning category of R-15.
- 2) The subject property will be developed for a single-family residential development consisting of ten(10) maximum lots, including lot one with the existing house. Applicant agreed that all lots shall have a minimum of 15,000 square feet.
- 3) Applicant agrees the minimum size for the homes in the proposed development will be a minimum of 2,800 square feet of heated and cooled living space.
- 4) Lot one is requesting a variance for the side setback on the East side(or to the right of the house) of the property to be ten foot, which is standard for a side setback; but being that the road frontage on Wesley Chapel Road is shorter than the road frontage on the proposed new road, it makes that side setback become a rear setback. The house that is on lot one will be facing the new proposed road, because it was built with the new proposed subdivision and road in mind.
- 5) Houses will be traditional in style; with three side brick to conform to the exterior style of existing home on lot one. Stone or brick water table will be included as part of the architecture of the homes, with the elevations to be approved by the District Commissioner.
- 6) The entrance signage for the proposed community shall be ground based, monument-style signage, and shall consist of brick with stone accent.

- 7) Except for in front of lot ten, along Wesley Chapel Road, there will be a brick wall with stone accents. Landscaping of the frontage of the proposed community along Wesley Chapel Road, shall be professionally designed and implemented, which shall include the installation of an irrigation system.
- 8) There will be a mandatory HOA that will allow for maintenance and upkeep of entrance sign, wall and landscaping, detention landscaping and fencing, and chain link fence in the rear of lots 4 and 5.
- 9) Other than the house which will remain on lot one, there are three other existing buildings. These building are being used as a dog kennel, and we are requesting that they be allowed to operate up to 12 months after the rezoning of the property to give them time to relocate their business. If the applicant has not installed curb, gutter and detention with landscaping and pulled at least one construction permit within 18 months of rezoning, the property will revert to the R-20 zoning district.
- 10) At the start of construction, there will be a four to five foot rock check dam in the area of the drainage basin or outlet structure of the proposed detention pond, to help preserve the integrity of the nearby stream, which feeds into Loch Highland Lake. At the end of the final construction of the project the rock check dam will be torn down, spread and used as the detention rip rap outlet flow.
- 11) Applicant agrees that if there is a detention pond it will be Earth and Dike, and will be surrounded by a black vinyl chain link fence with a minimum height of 6 feet. Where allowed, there will be landscaping to serve as a visual screening from adjacent residential neighborhoods.
- 12) On lots five through nine, we are asking that front setbacks be 25 feet instead of 35 feet, to help minimize slope impact and reduce impervious area. We agree that the 10 feet referred to above be added to the rear setback.

- 13) Applicant agrees to a 10 foot construction buffer along the rear of lots two through seven and lot ten, with exceptions to clearing needed for sewer hookups, detention pond area, drainage easement and swales required for stormwater practices. Applicant agrees that prior to landscaping each individual lot, to meet with the Cobb County arborist to determine any dead or dying trees that might need to be removed from the buffer area. Applicant agrees to remove these trees and replant any holes created in the buffer, except where Cobb County prohibits said plantings, with a type and size of tree approved by the County Arborist and District Commissioner. Replacement Inspection of buffer, by arborist, will be done prior to issuance of CO.
- 14) Applicant agrees that all worker's vehicles will be parked on site, and not on Wesley Chapel Road, or on any other surrounding subdivision streets.
- 15) Applicant agrees that all lot's landscaping will be sodded front and sides, and rear unless the rear yard is left in its vegetative state.
- 16) Applicant agrees to replant trees in the disturbed area of construction easement of sewer line. The size, caliber, and type of trees to be replanted will be subject to County Arborist and District Commissioner approval. In addition, applicant agrees to landscape sewer outfall on lot 5, where planting is allowed by Cobb County Water and Sewer Department. No planting on sewer outfall past the landscaped area on lot 5.
- 17) Applicant agrees to plant one tree of four inch caliper per lot, except for existing lot one.
- 18) All utilities servicing the residences within the proposed community will be underground.
- 19) Applicant agrees to comply with all Cobb County Stormwater Management comments and recommendations, and also Cobb County

PAGE SOF\_
Fetition No 2-14
Mediang Date 5-21-13
Combined

DOT comments and recommendations applicable to the subject property.

- 20) Applicant agrees to comply with all Cobb County development standards and ordinances relating to project improvements.
- 21) Applicant agrees that Construction hours are to be 7:00 a.m. to 7:00 p.m., Monday through Friday-October 1<sup>st</sup> through March 31<sup>st</sup>, 7:00 a.m. to 8:00 p.m., Monday through Friday-April 1<sup>st</sup> through September 30<sup>th</sup>; 9:00 a.m. to 6:00 p.m. on Saturdays; with no outside work on Sunday unless approved by the District Commissioner.
- 22) Applicant agrees to donate \$28,000 to Loch Highland for their lake maintenance fund. This amount includes Cobb County's fee in lieu of detention as well as funds provided in lieu of performance of pre and post sediment study. Within doing so, Loch Highland will sign a hold harmless agreement with Cobb County, Richard Duncan, and Riversouth Land Management for waiver of the sediment studies and any future impacts from this site. The payment of \$28,000 will be given to Loch Highland before any construction begins.
- 23) Applicant agrees that all sample results obtained through the National Pollution Discharge Elimination monitoring should be forwarded to Loch Highland Homeowners Association to insure that pollution of the streams does not occur during construction.
- 24) Applicant agrees to place a double row of silt fencing and a mulch berm around three sides of the property which impact the surrounding neighbors of the new development, with an exception of lot one.
- 25) Applicant agrees to remove the existing driveway on lot 1 that exits onto Wesley Chapel Road, and close the existing curb cut upon completion of subdivision street.
- 26) Applicant agrees to install a 6 foot black vinyl chain length fence along the rears of lots 4 and 5.

27) Applicant agrees to use sewer tie-in on the manhole on Mr. Schaffer's property located at 3820 Bluff View Dr. in Creekside Bluffs.

PAGE OF\_

# Letter of Intent

I, Frank Schaffer, have agreed to grant Richard Duncan, with Riversouth Land Management, a sewer easement and flow easement agreement for the new proposed subdivision in zoning case Z-14, on my property located at 3820 Bluffview Dr., Marietta, GA 30062.

5-17-2013

Frank Schaffer

Date

Racey A. Vect 5.17.2013

Notary

Date

NOV 27 2016

ARY PURITHINITIAN

PAGE // OF //

Min. Bk. 68 Petition No. Z-14
Doc. Type Agreement

Nichaig Date may 21, 8013

from Mr. Duncan added to that amount. Also, Loch Highland agrees to the fee in lieu of the pre and post lake study, and additional donations do a hold harmless agreement with Cobb County, Richard Duncan and lake maintenance fund includes the fee in lieu of the detention pond, maintenance fund instead of the \$25,000 dollar bond. The \$28,000 all his entities, for waiver of the sediment studies and any future We at Loch Highland agree to accept the \$28,000 for the lake impacts from this site.

Loch Highland Representative

Date

# Application for "Other Business" Cobb County, Georgia

OB-52

(Cob County Zoning Division - 770-528-2035)	BOC Hearing Date Requested: 8-19-14
Applicant: DUNCAN LANC	1000000 Phone #: 670 591 7624
Address: 4302 FARILLER LOK LA	E-Mail: almonn Kindinvest (Vyahu. W
Bignard Duncan Address:	122 Marnierick in Minusauvia, 64 30174
(replesentative's name, printed)	
Phone #: (19)	in The MELESTER LIVE South 59 @vahoo-COM
(rep resentative's signature)	3 32 x CO
Sigratd, sealed and delivered in presence of:	### ### ### ##########################
Melessa Kap Kinli rel	My Commission xxxxx s: 5141 27 2014
Notary Public	
Titleholder(s): Jane Dunn	Phone #: 678/521-7024
Address: 2014 Wenty Chart Ro	Phone #: 678/52/-7024  rinted with the E-Mail: Janenum 10 bellsouth net
Vore Near	WENJEE
(Property owner's signature)	The state of the s
Signed, sealed and delivered in presence of:	NO SOL
Notary Public	My commission experies 1 201
Notary Lubic	COBB COULTY
Commission District:	Zoning Case: 7-14 of 2013
Date of Zoning Decision: My 21,2013	Original Date of Hearing: <u>APVI 16, 2013</u>
Location: 3/114 Westey Chapet Ra	Marketta GA 300WB
(street address, if applicable; nearest in	
Land Lot(s): 254 and 321	District(s):
State specifically the need or reason(s) for	Other Business:
To make changes to stipular	ins and 9. Of the stipulation Letter.
Contraction Company Applicant re	Quests that stipulation 7 be changed
to state that there will be decaya+	ive Geneina along Weney Chapel, insend
of a boyax wall with some accords.	Manage Apparent resuests that
Apulation (1 he accordance levis	ed to give an additional 12 months
xtore the property reverts back	10 K H)

MINUTES OF ZONING HEARING COBB COUNTY BOARD OF COMMISSIONERS AUGUST 19, 2014 PAGE 21

#### OTHER BUSINESS (CONT.)

#### (CONT.)

- · Allowance of an additional use of a church ministry
- All previous stipulations and conditions, not otherwise in conflict, to remain in effect

#### VOTE: ADOPTED unanimously

O.B. 52 To consider amending the stipulations for Duncan Land Investments regarding rezoning application Z-14 of 2013 (Richard Duncan), for property located on the east side of Wesley Chapel Road, north of Bluffview Drive in Land Lots 256 and 321 in the 16th District.

Mr. Pederson provided information regarding a stipulation amendment. The public hearing was opened and Mr. Richard Duncan and Ms. Jill Flamm addressed the Board. Following presentation and discussion, the following motion was made:

MOTION: Motion by Birrell, second by Lee, to <u>approve</u> Other Business Item No. 52 for stipulation amendments regarding application Z-14 of 2013 (Richard Duncan), subject to:

- Amend Item No. 7 from the letter of agreeable conditions from Mr. Richard Duncan dated May 15, 2013 to allow a wooden shadow box fence with brick columns and no dog ears (attached and made a part of these minutes)
- Letter of agreeable conditions from Mr. Richard Duncan dated August 12, 2014 (attached and made a part of these minutes)
- Photographs of fence and monument sign submitted on August 19, 2014 with final approval by District Commissioner (attached and made a part of these minute)
- Extend reversionary clause until November 21, 2015
- No land disturbance permits to be issued until landscape plan showing sewer easement is reviewed by staff and approved by District Commissioner
- All previous stipulations and conditions, not otherwise in conflict, to remain in effect

VOTE: ADOPTED unanimously

	PAGE_5_OF
Min. Bk. <u>68</u>	Petition No 7-14
Duc. Type	tten of acreache
COndition	hay 21, 2013

## Stipulation Letter

### Stipulation letter for Z-14 Zoning

Richard Duncan

April May 15, 2013

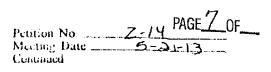
Min. Bk. 74	Petition	No.	<u>086</u>	<u>a</u>
Doc. Type <u>let</u>	F <b>AN</b> 04 (	A 4 1	VL_	
Meeting Date	81	9	14	

- 1) Applicant seeks rezoning for the subject property from the existing zoning category of R-20 to the proposed zoning category of R-15.
- 2) The subject property will be developed for a single-family residential development consisting of ten(10) maximum lots, including lot one with the existing house. Applicant agreed that all lots shall have a minimum of 15,000 square feet.
- 3) Applicant agrees the minimum size for the homes in the proposed development will be a minimum of 2,800 square feet of heated and cooled living space.
- 4) Lot one is requesting a variance for the side setback on the East side(or to the right of the house) of the property to be ten foot, which is standard for a side setback; but being that the road frontage on Wesley Chapel Road is shorter than the road frontage on the proposed new road, it makes that side setback become a rear setback. The house that is on lot one will be facing the new proposed road, because it was built with the new proposed subdivision and road in mind.
- 5) Houses will be traditional in style; with three side brick to conform to the exterior style of existing home on lot one. Stone or brick water table will be included as part of the architecture of the homes, with the elevations to be approved by the District Commissioner.
- 6) The entrance signage for the proposed community shall be ground based, monument-style signage, and shall consist of brick with stone accent.

7) Except for in front of lot ten, along Wesley Chapel Road, there will be a brick wall with stone accents. Landscaping of the frontage of the proposed community along Wesley Chapel Road, shall be professionally designed and implemented, which shall include the installation of an irrigation system.

- 8) There will be a mandatory HOA that will allow for maintenance and upkeep of entrance sign, wall and landscaping, detention landscaping and fencing, and chain link fence in the rear of lots 4 and 5.
- 9) Other than the house which will remain on lot one, there are three other existing buildings. These building are being used as a dog kennel, and we are requesting that they be allowed to operate up to 12 months after the rezoning of the property to give them time to relocate their business. If the applicant has not installed curb, gutter and detention with landscaping and pulled at least one construction permit within 18 months of rezoning, the property will revert to the R-20 zoning district.
- 10) At the start of construction, there will be a four to five foot rock check dam in the area of the drainage basin or outlet structure of the proposed detention pond, to help preserve the integrity of the nearby stream, which feeds into Loch Highland Lake. At the end of the final construction of the project the rock check dam will be torn down, spread and used as the detention rip rap outlet flow.
- 11) Applicant agrees that if there is a detention pond it will be Earth and Dike, and will be surrounded by a black vinyl chain link fence with a minimum height of 6 feet. Where allowed, there will be landscaping to serve as a visual screening from adjacent residential neighborhoods.
- 12) On lots five through nine, we are asking that front setbacks be 25 feet instead of 35 feet, to help minimize slope impact and reduce impervious area. We agree that the 10 feet referred to above be added to the rear setback.

Petition No	0852		
Meeting Date		19	14
Continued			,



- 13) Applicant agrees to a 10 foot construction buffer along the rear of lots two through seven and lot ten, with exceptions to clearing needed for sewer hookups, detention pond area, drainage easement and swales required for stormwater practices. Applicant agrees that prior to landscaping each individual lot, to meet with the Cobb County arborist to determine any dead or dying trees that might need to be removed from the buffer area. Applicant agrees to remove these trees and replant any holes created in the buffer, except where Cobb County prohibits said plantings, with a type and size of tree approved by the County Arborist and District Commissioner. Replacement Inspection of buffer, by arborist, will be done prior to issuance of CO.
- 14) Applicant agrees that all worker's vehicles will be parked on site, and not on Wesley Chapel Road, or on any other surrounding subdivision streets.
- 15) Applicant agrees that all lot's landscaping will be sodded front and sides, and rear unless the rear yard is left in its vegetative state.
- 16) Applicant agrees to replant trees in the disturbed area of construction easement of sewer line. The size, caliber, and type of trees to be replanted will be subject to County Arborist and District Commissioner approval. In addition, applicant agrees to landscape sewer outfall on lot 5, where planting is allowed by Cobb County Water and Sewer Department. No planting on sewer outfall past the landscaped area on lot 5.
- 17) Applicant agrees to plant one tree of four inch caliper per lot, except for existing lot one.
- 18) All utilities servicing the residences within the proposed community will be underground.
- 19) Applicant agrees to comply with all Cobb County Stormwater Management comments and recommendations, and also Cobb County

DOT comments and recommendations applicable to the subject property.


- 20) Applicant agrees to comply with all Cobb County development standards and ordinances relating to project improvements.
- 21) Applicant agrees that Construction hours are to be 7:00 a.m. to 7:00 p.m., Monday through Friday-October 1<sup>st</sup> through March 31<sup>st</sup>, 7:00 a.m. to 8:00 p.m., Monday through Friday-April 1<sup>st</sup> through September 30<sup>th</sup>; 9:00 a.m. to 6:00 p.m. on Saturdays; with no outside work on Sunday unless approved by the District Commissioner.
- 22) Applicant agrees to donate \$28,000 to Loch Highland for their lake maintenance fund. This amount includes Cobb County's fee in lieu of detention as well as funds provided in lieu of performance of pre and post sediment study. Within doing so, Loch Highland will sign a hold harmless agreement with Cobb County, Richard Duncan, and Riversouth Land Management for waiver of the sediment studies and any future impacts from this site. The payment of \$28,000 will be given to Loch Highland before any construction begins.
- 23) Applicant agrees that all sample results obtained through the National Pollution Discharge Elimination monitoring should be forwarded to Loch Highland Homeowners Association to insure that pollution of the streams does not occur during construction.
- 24) Applicant agrees to place a double row of silt fencing and a mulch berm around three sides of the property which impact the surrounding neighbors of the new development, with an exception of lot one.
- 25) Applicant agrees to remove the existing driveway on lot 1 that exits onto Wesley Chapel Road, and close the existing curb cut upon completion of subdivision street.
- 26) Applicant agrees to install a 6 foot black vinyl chain length fence along the rears of lots 4 and 5.

0.453	PAGE 9 OF
Petition No. 0853 Meeting Date 8 19 14	2-14
Continued (	The state of the s

27) Applicant agrees to use sewer tie-in on the manhole on Mr. Schaffer's property located at 3820 Bluff View Dr. in Creekside Bluffs.

Stipulation Letter

Stipulation letter for OB-52





#### Richard Duncan

August 12, 2014

- 1) Applicant seeks rezoning for the subject property from the existing zoning category of R-20 to the proposed zoning category of R-15.
- 2) The subject property will be developed for a single-family residential development consisting of ten(10) maximum lots, including lot one with the existing house. Applicant agreed that all lots shall have a minimum of 15,000 square feet.
- 3) Applicant agrees the minimum size for the homes in the proposed development will be a minimum of 2,800 square feet of heated and cooled living space.
- 4) Lot two is requesting a variance for the side setback on the East side(or to the right of the house) of the property to be ten foot, which is standard for a side setback; but being that the road frontage on Wesley Chapel Road is shorter than the road frontage on the proposed new road, it makes that side setback become a rear setback. The house that is on lot one will be facing the new proposed road, because it was built with the new proposed subdivision and road in mind.
- 5) Houses will be traditional in style; with three side brick to conform to the exterior style of existing home on lot one. Stone or brick water table will be included as part of the architecture of the homes, with the elevations to be approved by the District Commissioner.
- 6) The entrance signage for the proposed community shall be ground based, monument-style signage, and shall consist of brick with stone accent.

- 7) Except for in front of lot ten, Along Wesley Chapel Road, there will be a brick wall with stone accents. Landscaping of the frontage of the proposed community along Wesley Chapel Road, shall be professionally designed and implemented, which shall include the installation of an irrigation system. (Stip#7 is the stip. I am requesting changes to)
- 8) There will be a mandatory HOA that will allow for maintenance and upkeep of entrance sign, wall and landscaping, detention landscaping and fencing, and chain link fence in the rear of lots 5 and 6.
- 9) Other than the house which will remain on lot two, there are three other existing buildings. These building are being used as a dog kennel, and we are requesting that they be allowed to operate up to 12 months after the rezoning of the property to give them time to relocate their business. [The end of Stip#9(Reversion Clause) is the other stipulation I am requesting changes to] If the applicant has not installed curb, gutter and detention with landscaping and pulled at least one construction permit within 18 months of rezoning, the property will revert to the R-20 zoning district.
- 10) At the start of construction, there will be a four to five foot rock check dam in the area of the drainage basin or outlet structure of the proposed detention pond, to help preserve the integrity of the nearby stream, which feeds into Loch Highland Lake. At the end of the final construction of the project the rock check dam will be torn down, spread and used as the detention rip rap outlet flow.
- 11) Applicant agrees that if there is a detention pond it will be Earth and Dike, and will be surrounded by a black vinyl chain link fence with a minimum height of 6 feet. Where allowed, there will be landscaping to serve as a visual screening from adjacent residential neighborhoods.
- 12) On lots six through ten, we are asking that front setbacks be 25 feet instead of 35 feet, to help minimize slope impact and reduce


impervious area. We agree that the 10 feet referred to above be added to the rear setback.

- 13) Applicant agrees to a 10 foot construction buffer along the rear of lots three through ten, with exceptions to clearing needed for sewer hookups, detention pond area, drainage easements, swales required for stormwater practices and fencing along the rear of lots 5 and 6. Applicant agrees that prior to landscaping each individual lot, to meet with the Cobb County arborist to determine any dead or dying trees that might need to be removed from the buffer area. Applicant agrees to remove these trees and replant any holes created in the buffer, except where Cobb County prohibits said plantings, with a type and size of tree approved by the County Arborist and District Commissioner. Replacement Inspection of buffer, by arborist, will be done prior to issuance of CO.
- 14) Applicant agrees that all worker's vehicles will be parked on site, and not on Wesley Chapel Road, or on any other surrounding subdivision streets.
- 15) Applicant agrees that all lot's landscaping will be sodded front and sides, and rear unless the rear yard is left in its vegetative state.
- 16) Applicant agrees to replant trees in the disturbed area of construction easement of sewer line. The size, caliber, and type of trees to be replanted will be subject to County Arborist and District Commissioner approval. In addition, applicant agrees to landscape sewer outfall on lot 6, where planting is allowed by Cobb County Water and Sewer Department. No planting on sewer outfall past the landscaped area on lot 6.
- 17) Applicant agrees to plant one tree of four inch caliper per lot, except for existing lot one.
- 18) All utilities servicing the residences within the proposed community will be underground.

- 19) Applicant agrees to comply with all Cobb County Stormwater Management comments and recommendations, and also Cobb County DOT comments and recommendations applicable to the subject property.
- 20) Applicant agrees to comply with all Cobb County development standards and ordinances relating to project improvements.
- 21) Applicant agrees that Construction hours are to be 7:00 a.m. to 7:00 p.m., Monday through Friday-October 1<sup>st</sup> through March 31<sup>st</sup>, 7:00 a.m. to 8:00 p.m., Monday through Friday-April 1<sup>st</sup> through September 30<sup>th</sup>; 9:00 a.m. to 6:00 p.m. on Saturdays; with no outside work on Sunday unless approved by the District Commissioner.
- 22) Applicant agrees to donate \$28,000 to Loch Highland for their lake maintenance fund. This amount includes Cobb County's fee in lieu of detention as well as funds provided in lieu of performance of pre and post sediment study. Within doing so, Loch Highland will sign a hold harmless agreement with Cobb County, Richard Duncan, and Riversouth Land Management for waiver of the sediment studies and any future impacts from this site. The payment of \$28,000 will be given to Loch Highland before any construction begins.
- 23) Applicant agrees that all sample results obtained through the National Pollution Discharge Elimination monitoring should be forwarded to Loch Highland Homeowners Association to insure that pollution of the streams does not occur during construction.
- 24) Applicant agrees to place a double row of silt fencing and a mulch berm around three sides of the property which impact the surrounding neighbors of the new development, with an exception of lots one and two.
- 25) Applicant agrees to remove the existing driveway on lot 1 that exits onto Wesley Chapel Road, and close the existing curb cut upon completion of subdivision street.

- 26) Applicant agrees to install a 6 foot black vinyl chain length fence along the rears of lots 5 and 6.
- 27) Applicant agrees to use sewer tie-in on the manhole on Mr. Schaffer's property located at 3820 Bluff View Dr. in Creekside Bluffs.

Min. Bk. 74 Petition No. 0652 Doc. Type photograph Meeting Date \_



<b>Application for "O</b>	ther Business"	OB-021-2016
Cobb County, Georg (Cobb County Zoning Division - 770-528	ia 8-2035) BOC Hearing Date R	Requested: 4-19-16
Applicant: E-Rock Devi	elopment LIC Phone	#:
Address: 2731 - Time W	More Ha Ga 3086 E-Mai	d:
Jonathan E Edwards	Address: 2731 Jins Ri	11 Merile Ha Ga 30066
(representative's name, printed)  Phone (representative's signature)	e#: <u>770~940~450\</u> E-Mail:	onathon-Edwards 500 Yehr
Signed, sealed and delivered in presence of	of: B. RAHMAN  NOTARY PUBLIC  Cobb County GEORGIA  My Comm. Expires  12/06/2019	s: 12/06/2014
Notary Public		
(		678/521-7024
Address: 3914 Wesley	<u>Chasel Rd</u> E-Mai	il: June nunn Lebell south ne
(Property owner's signature)  * See other signature.		Farha Siddiqui NOTARY PUBLIC
Signed, sealed and delivered in presence of		bb County, GEORGIA  My Comm. Expires s:
Notary Public		11/01/2820
Commission District: 3	Zoning Case:	2-14
Size of property in acres:	Original Date of He	aring:
Location: 3914 Western	ble; nearest intersection, etc.)	netta, GA 30062
		s): 184
State specifically the need or reasonable addition		nend site plan and stipulombu.

# **Application for "Other Business" Cobb County, Georgia**

(Cobb County Zoning Division - 770-528-203	35) BOC Hearing Date Requested:
Applicant:	Phone #:
(applicant's name printed)	E-Mail:
Add	dress:
(representative's name, printed)	
Phone #:	E-Mail:
(representative's signature)	
Signed, sealed and delivered in presence of:	
Notary Public	My commission expires:
Titleholder(s): Capital Design	Homes, UC Phone #: 170 642 827
Address: 1235 Happier Paul	E-Mail: donatala@(Drin(. 4)
Signed, sealed and delivered in present of the Notary Public	My commission expires:
Commission District:	Zoning Case:
Size of property in acres:	Original Date of Hearing:
Location:	
(street address, if applicable; Land Lot(s):	nearest intersection, etc.)  District(s):
State <u>specifically</u> the need or reason	(s) for Other Business:
A STATE OF THE STA	

# **Application for "Other Business"**

Cobb County, Georgia

(Cobb County Zoning Division - 770-528-203	BOC Hearing Date Requested:
Applicant:	Phone #:
(applicant's name printed)	E-Mail:
Add	dress:
(representative's name, printed)	
Phone #:	E-Mail:
(representative's signature)	
Signed, sealed and delivered in presence of:	
	My commission expires:
Notary Public	
	ments 11 ( Phone #: 770-64)-8272
Address: 1235 Hightower	Frail Suit 300 E-Mail: donatala @ CDG in C. WY
Atla	anta, 6A 30380
(Property owner's signature)	STUBBI STUBBI
Signed sealed and delivered in presence of	SSION CONTRACTOR OF THE PROPERTY OF THE PROPER
	My commission expires: 10/17
Notary Public Elsa	
Commission District:	Collination Case:
Size of property in acres:	Original Date of Hearing:
Location:	
(street address, if applicable;	nearest intersection, etc.)
Land Lot(s):	District(s):
State <u>specifically</u> the need or reason	(s) for Other Business:

#### MINUTES OF ZONING HEARING COBB COUNTY BOARD OF COMMISSIONERS APRIL 19, 2016 PAGE 21

#### **OTHER BUSINESS (CONT.)**

O.D. Ev (COTTY)

- 1. Replace bullet #2 for Z-8 from the Board of Commissioners Zoning Hearing Minutes dated October 20, 2015 (attached and made a part of these minutes) with the following:
  - "Reasonable noise batement measures to be implemented to abate noise which, as provided in Section 50-256(b) of the Cobb County Code of Ordinances, either disturbs, injures or endangers the comfort, repose, health, peace or sufety of others in the unincorporated areas of the county which is blainly audible 100 feet from the sound's point of origination for the following uses: heavy automotive repair establishments; heavy repair service and trade shops; light manufacturing establishments; machine shops; sawmills (temporary); or tire retreading, recapping facilities or any use which creates noise in violation of Section 50-256(b) of the Cobb County Code of Ordinances."
- 2. All previous sepulations and conditions, not otherwise in conflict, to remain in effect

VOTE: ADOPT: D 5-0

O.B. 21 To consider a site plan and stipulation amendment for E-Rock Development, LLC regarding rezoning application Z-14 of 2013 (Richard Duncan), for property located on the east side of Wesley Chapel Road, North of Bluffview Drive, and on the west side of Andrews Crossing in Land Lots 256 and 321 of the 16<sup>th</sup> District.

Mr. Pederson provided information regarding a site plan and stipulation amendment for the proposed property reconfiguration. The public hearing was opened, and Ms. Jill Flamm addressed the Board. Following presentation and discussion, the following motion was made:

MOTION: Motion by Birrell, second by Ott, to <u>approve</u> O.B. 21 for site plan and stipulation amendment regarding rezoning application Z-14 of 2013 (Richard Duncan), for property located on the east side of Wesley Chapel Road, North of Bluffview Drive, and on the west side of Andrews Crossing in Land Lots 256 and 321 of the 16<sup>th</sup> District, **subject to:** 

#### MINUTES OF ZONING HEARING COBB COUNTY BOARD OF COMMISSIONERS APRIL 19, 2016 PAGE 22

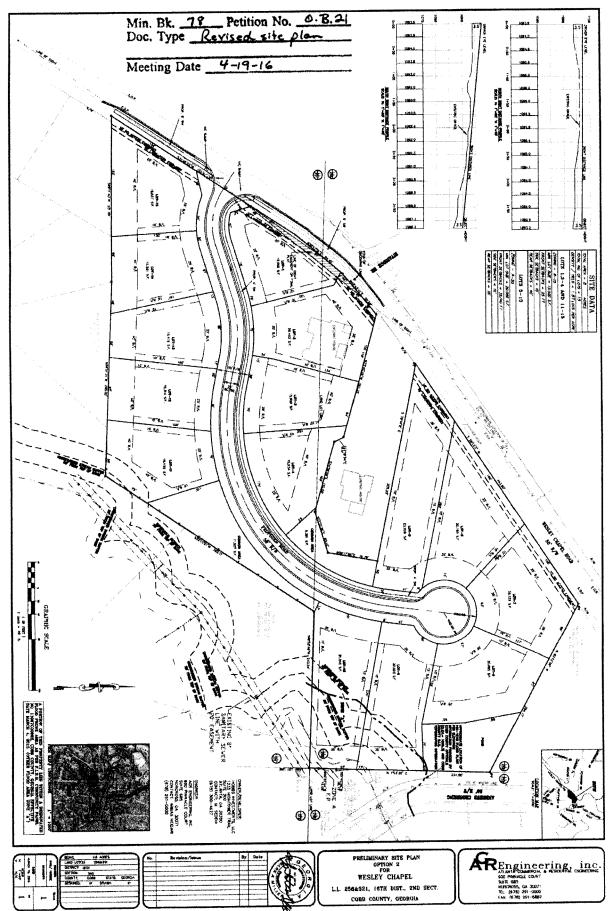
#### **OTHER BUSINESS (CONT.)**

#### O.B. 21 (CONT.)

- 1. Revised site plan received from Mr. Jonathan Edwards on April 18, 2016, with the final site plan to be approved by the District Commissioner (attached and made a part of these minutes)
- 2. Letter of agreeable conditions from Mr. Richard Duncan dated August 12, 2014, (attached and made a part of these minutes), with the following changes:
  - A. Item Nos. 2, 5, 17, and 25 change references to "lot one" to read: "lot two"
  - B. Item Nos. 8, 13, and 26 change references to "lots 5 and 6" to read: "lot 11 and the common area to the east of lot 11"
  - C. Item No. 7 strike the words: "Except for"
  - D. Item No. 12 change references to "lots six through ten" to read: "lots 11 through 15"
  - E. Item No. 13 change references to "lots three through seven and lot ten" to read: "lots 3, 4, 11 through 15"
  - F. Item No. 27 strike in its entirety
  - G. Saturday operating hours to be 10 a.m. until 4:00 p.m., with no work on Sundays
  - H. Formation of HOA
- 3. Water and Sewer Division comments: Additional six lots will increase peak wastewater flow to 6,000 GPD and will increase sewer average daily flow to 2,400. Capacity at plant and lines remain available.
- 4. Stormwater Management Division comments: All previous SWM comments to remain in effect, unless otherwise in conflict. Revised agreement to be negotiated with Loch Highland HOA regarding the additional fee-in-lieu of for the new phase for detention and pre- and post-sediment surveys. Site plan to be revised to increase the lot area for Lot 10 such that it meets the minimum 12,500 sf lot area above/outside the 100-year floodplain.
- 5. Department of Transportation comments: Recommend a deceleration lane on Wesley Chapel Road for the ingress.
- 6. All previous stipulations and conditions, not otherwise in conflict, to remain in effect

**VOTE: ADOPTED 5-0** 

Clerk's Note: Chairman Lee directed Jonathan Edwards to meet with Mr. Pederson regarding a revised stipulation letter (attached and made a part of these minutes) including the above changes that shall be submitted to the Clerk's Office prior to the adoption of these minutes. This letter should include Mr. Edwards signature, with Mr. Pederson initialing to verify accuracy of the revised letter.



Sumitted by the

Min. Bk. 78 Petition No. 6.B.21
Doc. Type letter dated 8-12-14

Meeting Date 4-19-16

# Stipulation Letter Stipulation letter for OB-52

Min. Bk. 74 Petition No. 08 x3
Doc. Type letter of agreeable
anditons
Meeting Date 0/19/14

# Richard Duncan

August 12, 2014

- 1) Applicant seeks rezoning for the subject property from the existing zoning category of R-20 to the proposed zoning category of R-15.
- 2) The subject property will be developed for a single-family residential development consisting of ten(10) maximum lots, including lot one with the existing house. Applicant agreed that all lots shall have a minimum of 15,000 square feet.
- 3) Applicant agrees the minimum size for the homes in the proposed development will be a minimum of 2,800 square feet of heated and cooled living space.
- 4) Lot two is requesting a variance for the side setback on the East side(or to the right of the house) of the property to be ten foot, which is standard for a side setback; but being that the road frontage on Wesley Chapel Road is shorter than the road frontage on the proposed new road, it makes that side setback become a rear setback. The house that is on lot one will be facing the new proposed road, because it was built with the new proposed subdivision and road in mind.
- 5) Houses will be traditional in style; with three side brick to conform to the exterior style of existing home on lot one. Stone or brick water table will be included as part of the architecture of the homes, with the elevations to be approved by the District Commissioner.
- 6) The entrance signage for the proposed community shall be ground based, monument-style signage, and shall consist of brick with stone accent.

Petition No. 0.8.21	
Meeting Date 4-19-16	Petition No. 08 53 Meeting Date B 19 19
Continued	Continued

- 7) Except for in front of lot ten, Along Wesley Chapel Road, there will be a brick wall with stone accents. Landscaping of the frontage of the proposed community along Wesley Chapel Road, shall be professionally designed and implemented, which shall include the installation of an irrigation system. (Stip#7 is the stip. I am requesting changes to)
- 8) There will be a mandatory HOA that will allow for maintenance and upkeep of entrance sign, wall and landscaping, detention landscaping and fencing, and chain link fence in the rear of lots 5 and 6.
- 9) Other than the house which will remain on lot two, there are three other existing buildings. These building are being used as a dog kennel, and we are requesting that they be allowed to operate up to 12 months after the rezoning of the property to give them time to relocate their business. [The end of Stip#9(Reversion Clause) is the other stipulation are requesting changes to If the applicant has not installed curb, gutter and detention with landscaping and pulled at least one construction permit within 18 months of rezoning, the property will revert to the R-20 zoning district.
- 10) At the start of construction, there will be a four to five foot rock check dam in the area of the drainage basin or outlet structure of the proposed detention pond, to help preserve the integrity of the nearby stream, which feeds into Loch Highland Lake. At the end of the final construction of the project the rock check dam will be torn down, spread and used as the detention rip rap outlet flow.
- 11) Applicant agrees that if there is a detention pond it will be Earth and Dike, and will be surrounded by a black vinyl chain link fence with a minimum height of 6 feet. Where allowed, there will be landscaping to serve as a visual screening from adjacent residential neighborhoods.
- 12) On lots six through ten, we are asking that front setbacks be 25 feet instead of 35 feet, to help minimize slope impact and reduce

Petition No.	0.8.2		
Meeting Date_	4-19-16		
Continued		Petition No. 0852 Meeting Date 8/14/14	
*		Continued	

impervious area. We agree that the 10 feet referred to above be added to the rear setback.

- 13) Applicant agrees to a 10 foot construction buffer along the rear of lots three through ten, with exceptions to clearing needed for sewer hookups, detention pond area, drainage easements, swales required for stormwater practices and fencing along the rear of lots 5 and 6. Applicant agrees that prior to landscaping each individual lot, to meet with the Cobb County arborist to determine any dead or dying trees that might need to be removed from the buffer area. Applicant agrees to remove these trees and replant any holes created in the buffer, except where Cobb County prohibits said plantings, with a type and size of tree approved by the County Arborist and District Commissioner. Replacement Inspection of buffer, by arborist, will be done prior to issuance of CO.
  - 14) Applicant agrees that all worker's vehicles will be parked on site, and not on Wesley Chapel Road, or on any other surrounding subdivision streets.
  - 15) Applicant agrees that all lot's landscaping will be sodded front and sides, and rear unless the rear yard is left in its vegetative state.
  - 16) Applicant agrees to replant trees in the disturbed area of construction easement of sewer line. The size, caliber, and type of trees to be replanted will be subject to County Arborist and District Commissioner approval. In addition, applicant agrees to landscape sewer outfall on lot 6, where planting is allowed by Cobb County Water and Sewer Department. No planting on sewer outfall past the landscaped area on lot 6.
  - 17) Applicant agrees to plant one tree of four inch caliper per lot, except for existing lot one.
  - 18) All utilities servicing the residences within the proposed community will be underground.

Petition No	0. B.M					
Meeting Date	4-19-16				and the second	
Continued	,		Petition	No.	0853	
			Meeting	Date	0.19	1.4
*		28.76	Continue	ال		

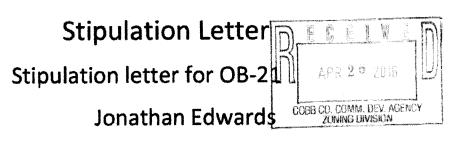
- 19) Applicant agrees to comply with all Cobb County Stormwater
  Management comments and recommendations, and also Cobb County
  DOT comments and recommendations applicable to the subject
  property.
- 20) Applicant agrees to comply with all Cobb County development standards and ordinances relating to project improvements.
- 21) Applicant agrees that Construction hours are to be 7:00 a.m. to 7:00 p.m., Monday through Friday-October 1<sup>st</sup> through March 31<sup>st</sup>, 7:00 a.m. to 8:00 p.m., Monday through Friday-April 1<sup>st</sup> through September 30<sup>th</sup>; 9:00 a.m. to 6:00 p.m. on Saturdays; with no outside work on Sunday unless approved by the District Commissioner.
- 22) Applicant agrees to donate \$28,000 to Loch Highland for their lake maintenance fund. This amount includes Cobb County's fee in lieu of detention as well as funds provided in lieu of performance of pre and post sediment study. Within doing so, Loch Highland will sign a hold harmless agreement with Cobb County, Richard Duncan, and Riversouth Land Management for waiver of the sediment studies and any future impacts from this site. The payment of \$28,000 will be given to Loch Highland before any construction begins.
- 23) Applicant agrees that all sample results obtained through the National Pollution Discharge Elimination monitoring should be forwarded to Loch Highland Homeowners Association to insure that pollution of the streams does not occur during construction.
- 24) Applicant agrees to place a double row of silt fencing and a mulch berm around three sides of the property which impact the surrounding neighbors of the new development, with an exception of lots one and two.
- 25) Applicant agrees to remove the existing driveway on lot 1 that exits onto Wesley Chapel Road, and close the existing curb cut upon completion of subdivision street.

Petition No	0.3.21		
Meeting Date _	4-19-16	Petition No	18.52 01.4 14
Continued		Meeting Date	Talia-
		Continued	

- 26) Applicant agrees to install a 6 foot black vinyl chain length fence along the rears of lots 5 and 6.
- 27) Applicant agrees to use sewer tie-in on the manhole on Mr. Schaffer's property located at 3820 Bluff View Dr. in Creekside Bluffs.

Min. Bk. <u>78</u> Petition No. <u>0. B.21</u>
Doc. Type <u>Revised Stipulation</u>
<u>letter</u>
Meeting Date <u>4-19-16</u>

1



### April 22, 2016

- 1) Applicant seeks rezoning for the subject property from the existing zoning category of R-20 to the proposed zoning category of R-15.
- 2) The subject property will be developed for a single-family residential development consisting of nine (9) lots on the R-15 zoned property, including lot two with the existing house. Applicant agreed that all lots shall have a minimum of 15,000 square feet.
- 3) Applicant agrees the minimum size for the homes in the proposed development will be a minimum of 2,800 square feet of heated and cooled living space.
- 4) Lot two is requesting a variance for the side setback on the East side (or to the right of the house) of the property to be ten foot, which is standard for a side setback; but being that the road frontage on Wesley Chapel Road is shorter than the road frontage on the proposed new road, it makes that side setback become a rear setback. The house that is on lot one will be facing the new proposed road, because it was built with the new proposed subdivision and road in mind.
- 5) Houses will be traditional in style; with three side brick to conform to the exterior style of existing home on lot two. Stone or brick water table will be included on the rear as part of the architecture of the homes, with the elevations to be approved by the District Commissioner.
- 6) The entrance signage for the proposed community shall be ground based, monument-style signage, and shall consist of brick with stone accent.

- 7) Along Wesley Chapel Road, there will be a brick wall with stone accents. Landscaping of the frontage of the proposed community along Wesley Chapel Road, shall be professionally designed and implemented, which shall include the installation of an irrigation system.
- 8) There will be a mandatory HOA that will allow for maintenance and upkeep of entrance sign, wall and landscaping, detention landscaping and fencing, and chain link fence in the rear of lot 11 & Common Area.
- 9) Other than the house which will remain on lot two, there are three other existing buildings. These building are being used as a dog kennel, and we are requesting that they be allowed to operate up to 12 months after the rezoning of the property to give them time to relocate their business. [The end of Stip#9 (Reversion Clause) is the other stipulation I am requesting changes to] If the applicant has not installed curb, gutter and detention with landscaping and pulled at least one construction permit within 18 months of rezoning, the property will revert to the R-20 zoning district.
- 10) At the start of construction, there will be a four to five foot rock check dam in the area of the drainage basin or outlet structure of the proposed detention pond, to help preserve the integrity of the nearby stream, which feeds into Loch Highland Lake. At the end of the final construction of the project the rock check dam will be torn down, spread and used as the detention rip rap outlet flow.
- 11) Applicant agrees that if there is a detention pond it will be surrounded by a black vinyl chain link fence with a minimum height of 6 feet. Where allowed, there will be landscaping to serve as a visual screening from adjacent residential neighborhoods.
- 12) On lots three, four, five through fifteen, we are asking that front setbacks be 25 feet instead of 35 feet, to help minimize slope impact and reduce impervious area. We agree that the 10 feet referred to above be added to the rear setback.

- 13) Applicant agrees to a 10 foot construction buffer along the rear of lots three, four & eleven through fifteen, with exceptions to clearing needed for sewer hookups, detention pond area, drainage easements, swales required for storm water practices and fencing along the rear of lot 11 and common area. Applicant agrees that prior to landscaping each individual lot, to meet with the Cobb County arborist to determine any dead or dying trees that might need to be removed from the buffer area. Applicant agrees to remove these trees and replant any holes created in the buffer, except where Cobb County prohibits said plantings, with a type and size of tree approved by the County Arborist and District Commissioner. Replacement Inspection of buffer, by arborist, will be done prior to issuance of CO.
- 14) Applicant agrees that all worker's vehicles will be parked on site, and not on Wesley Chapel Road, or on any other surrounding subdivision streets.
- 15) Applicant agrees that all lot's landscaping will be sodded front and sides, and rear unless the rear yard is left in its vegetative state.
- 16) Applicant agrees to plant one tree of four inch caliper per lot, except for existing lot two.
- 17) All utilities servicing the residences within the proposed community will be underground.
- 18) Applicant agrees to comply with all Cobb County Storm water Management comments and recommendations, and also Cobb County DOT comments and recommendations applicable to the subject property.
- 19) Applicant agrees to comply with all Cobb County development standards and ordinances relating to project improvements.

Petition No.	0.8.21
Meeting Date	4-19-16
Continued	

4

- 20) Applicant agrees that Construction hours are to be 7:00 a.m. to 7:00 p.m., Monday through Friday-October 1<sup>st</sup> through March 31<sup>st</sup>, 7:00 a.m. to 8:00 p.m., Monday through Friday-April 1<sup>st</sup> through September 30<sup>th</sup>; 10:00 a.m. to 4:00 p.m. on Saturdays; with no outside work on Sunday unless approved by the District Commissioner.
- 21) Applicant agrees to donate \$28,000 to Loch Highland for their lake maintenance fund. This amount includes Cobb County's fee in lieu of detention as well as funds provided in lieu of performance of pre and post sediment study. Within doing so, Loch Highland will sign a hold harmless agreement with Cobb County, Richard Duncan, and Riversouth Land Management for waiver of the sediment studies and any future impacts from this site. The payment of \$28,000 will be given to Loch Highland before any construction begins.
- 22) Applicant agrees that all sample results obtained through the National Pollution Discharge Elimination monitoring should be forwarded to Loch Highland Homeowners Association to insure that pollution of the streams does not occur during construction.
- 23) Applicant agrees to place a double row of silt fencing and a mulch berm around three sides of the property which impact the surrounding neighbors of the new development, with an exception of lots one and two.
- 24) Applicant agrees to remove the existing driveway on lot 2 that exits onto Wesley Chapel Road, and close the existing curb cut upon completion of Subdivision Street.
- 25) Applicant agrees to install a 6 foot black vinyl chain length fence along the rears of lot 11 and common area to the east of lot 11.

Jonathan Edwards signature

John Pederson Initial