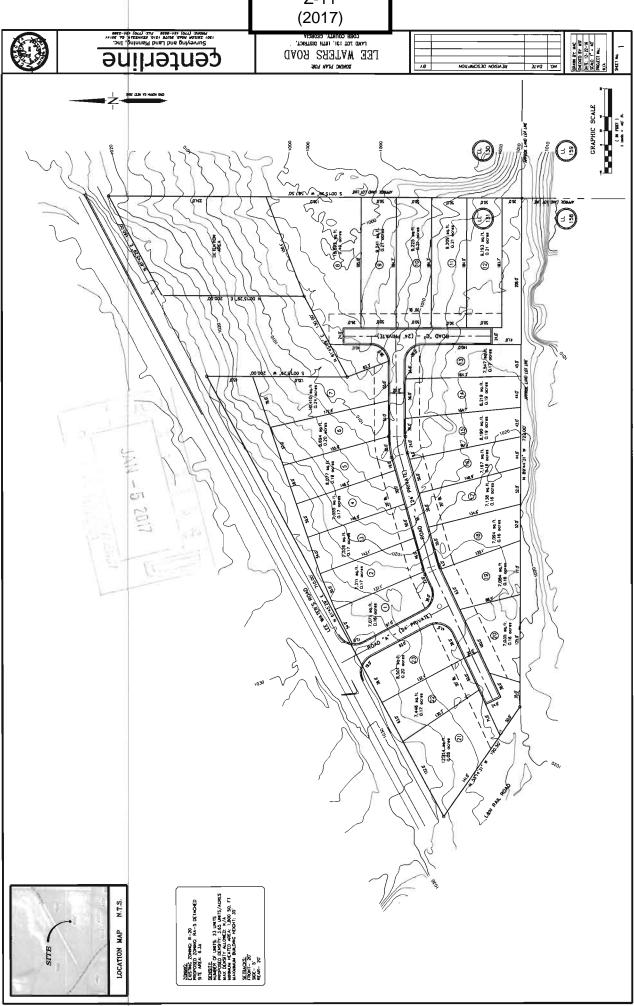
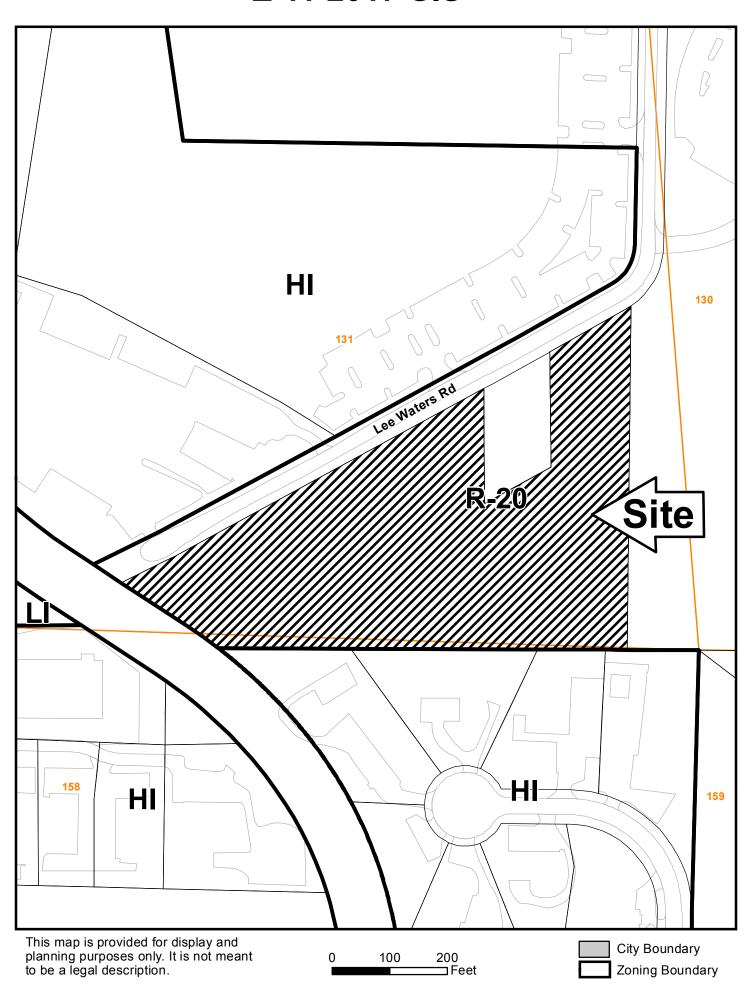
Z-11



APPLICANT	Loyd Development Services			PETITION NO:	Z-11
PHONE#: N/	A EMAIL: john@loyddevelopment.c	com		HEARING DATE (PC): _	03-07-17
REPRESENT	TATIVE: Garvis L. Sams, Jr.			HEARING DATE (BOC):	03-21-17
<u>PHONE#: (7</u>	70) 422-7016 EMAIL: gsams@slhb-la	aw.com		PRESENT ZONING:	R-20
TITLEHOLI	<b>DER:</b> Kenneth E. Jenkins				
				PROPOSED ZONING: _	RA-5
PROPERTY	LOCATION: Southeast side of Lee V	Waters Road	(at its		
terminus), sou	th of Jamerson Road			PROPOSED USE: Single-	-family Detached
				Subdiv	vision
ACCESS TO	PROPERTY: Lee Waters Road			SIZE OF TRACT:	6.3 acres
				DISTRICT:	16
PHYSICAL (	CHARACTERISTICS TO SITE: _	Two (2), exis	sting	LAND LOT(S):	131
single-family	residences			PARCEL(S):	3
				TAXES: PAID X I	OUE
COMPLCIA	US ZONING/DEVELOPMENT			COMMISSION DISTRIC	<b>T:</b> 3
SOUTH: EAST: WEST:	HI/ Shallowford Industrial Park R-20/ Carlton J. Kell High School LI, HI/ Industrial across railroad trace	cks	East: Pul South: In	enservation/ Conservation (blic Institutional (PI) adustrial Compatible (IC) st: Transportation / Communication / Communicatio	
PLANNING APPROVED	N: NO. OPPOSEDPETITION   COMMISSION RECOMMENDATI MOTION BY		POKESM	<b>AN</b>	
BOARD OF	SECONDEDCARRIEDCOMMISSIONERS DECISIONMOTION BY	CRC GC		HI SITI	130 <b>E</b>
REJECTED_	SECONDED	- Hill Country Rd	LI VIII	R-20	
HELD	CARRIED		=//		
STIPULATIO	ONS:	R-20		HI—Stallowford Ind Pleny	40

# **Z-11-2017 GIS**



APPLICANT: Loyd Development Serv	vices PETITION I	NO.: <u>Z-11</u>
PRESENT ZONING: R-20	PETITION F	<b>FOR:</b> RA-5
******	* * * * * * * * * * * * * * * * * * * *	*****
ZONING COMMENTS: Staff M	ember Responsible: Terry Martin, I	MPA
Land Use Plan Recommendation: Indu	ustrial Compatible (IC)	
Proposed Number of Units: 23	Overall Density: 3.65	_Units/Acre
Staff estimate for allowable # of units:		_ Units/Lots
*Estimate could be higher or lower based on engin		pe of property, utilities, roadw

The applicant is requesting a rezoning to the RA-5 Single-family Residential District from the current R-20 Single-family Residential District in order to develop a 23 lot subdivision. The subdivision will contain 24 foot wide private streets. All lots but lots 2 and 5 maintain the required 50 foot road frontage (though private) and 50 foot lot width at the front setback line. Also, front and side setbacks are conforming to the proposed district regulations at 20 feet and 5 feet respectively but the rear setback for lots 8-23 anticipate a waiver of the required 40 feet to 20 feet as these lots are considered exterior and would otherwise be subject to the increased setback. Homes within the subdivision will be traditional in style and range from 2,000 square feet to 3,200 square feet in size.

If approved the following variances will be required:

- 1. Waive the required minimum 50 foot public road frontage for all lots but lots 21-23;
- 2. Waive the minimum lot width at the front setback line from the required 50 feet to 46 feet on lot 2 and 39 feet on lot 5; and
- 3. Waive the rear setback for exterior lots 8-23 from the required 40 feet to 20 feet.

**Cemetery Preservation:** No comment.

<b>APPLICANT:</b>	Loyd Development Services	PETITION NO.: Z-11	
PRESENT ZON	NING: R-20	PETITION FOR: RA-5	
* * * * * * * * *	* * * * * * * * * * * * * * * * * * * *	- * * * * * * * * * * * * * * * * * * *	

## **SCHOOL COMMENTS:**

			Number of
		Capacity	Portable
Name of School	Enrollment	Status	Classrooms
Keheley Elem	512	555	
Elementary McCleskey Middle	683	843	
Middle Kell High	1559	1912	

### High

• School attendance zones are subject to revision at any time.

**Additional Comments:** Approval of this petition will cause concern for Cobb County School District, as it will result in a nominal impact on the enrollment for schools over capacity.

\*\*\*\*\*\*\*\*\*\*

APPLICANT: Loyd Development Services			PETITION NO.:				O.: Z-11						
* * * * * * * * *	* * *	* * *	* * *	* * *	* * * :	* * *	****	: * * *	* * * :	* * * * *	****	****	* * *
FIRE COMME	NTS:	}											
*****	* * *	* * *	* * *	* * *	* * * :	* * *	* * * * *	: * * *	* * * :	* * * * *	* * * * *	****	* * *

Modifications may be required to incorporate the Cobb County Fire Marshal's Office comments.

GUEST PARKING: When projects contemplate less than 20-ft separation between units (10-ft side setbacks), guest parking shall be provided at a ratio of one-half space for each dwelling unit (1 space/ 2 units) distributed throughout the community.

APPLICANT: <u>Loyd Development Services</u> PRESENT ZONING: R-20	PETITION NO.: Z-11 PETITION FOR: RZ-5
***********	**************************************
PLANNING COMMENTS:	
TEMPLIANO COMMENTO.	
The applicant is requesting a rezoning from R-20 to RA-5 for subdivision. The 6.3 acre site is located on the southeast sid Jamerson Road.	· · · · · · · · · · · · · · · · · ·
HB-489 Intergovernmental Agreement Zoning Amendment N Is the application site within one half (1/2) mile of a city bout If yes, has the city of been notified?	•
Comprehensive Plan The parcel is within an Industrial Compatible (IC) future lan The purpose of Industrial Compatible (IC) category is to pro office /warehouse, and distribution uses. Typical land uses it parks and distribution centers.	vide for areas that can support light industrial,
Specific Area Policy Guidelines: There are no specific policy guidelines for this area in the Co	omprehensive Plan.
Adjacent Future Land Use:Northwest : Industrial Compatible (IC) and Park /East: Public Institutional (PI)South: Industrial Compatible (IC)Southwest: Transportation / Communications / Use	
<u>Master Plan/Corridor Study</u> The property is located within the boundary of a the Canton	Road Corridor Study
<u>Historic Preservation</u> After consulting various county historic resources surveys, he trench location maps, staff finds that no known significant application. No further comment. No action by applicant re	historic resources appear to be affected by this
<u>Design Guidelines</u> Is the parcel in an area with Design Guidelines? ☐ Yes If yes, design guidelines area	
<i>Incentive Zones</i> Is the property within an Opportunity Zone? □ Yes The Opportunity Zone is an incentive that provides \$3,500 to jobs are being created. This incentive is available for new or	
Is the property within an Enterprise Zone? ☐ Yes The Enterprise Zone is an incentive that provi incentives for qualifying businesses locating or expanding winvestments.	

<b>APPLICANT: Loyd Development Services</b>	PETITION NO.: Z-11					
PRESENT ZONING: R-20	PETITION FOR: RZ-5					
* * * * * * * * * * * * * * * * * * * *	* * * * * * * * * * * * * * * * * * * *					
PLANNING COMMENTS:	CONT.					
Is the property eligible for incentives through the Commercial and Industrial Property Rehabilitation Program? ■ Yes □ No  The Commercial and Industrial Property Rehabilitation Program is an incentive that provides a reduction in ad valorem property taxes for qualifying redevelopment in eligible areas.						
For more information on incentives, please call the Community 770.528.2018 or find information online at						

PRESENT ZONING R-20				PE'	FITION FOR $RA-5$
* * * * * * * * * * * * * * * * * * * *	* * *	* * * * * * *	* * *	* * *	* * * * * * * * * * * * * * * * * * *
WATER COMMENTS: NOTE: Comments ref	flect o	nly what facilities	s were	in exi	stence at the time of this review.
Available at Development:	<b>~</b>	Yes			No
Fire Flow Test Required:	<b>✓</b>	Yes			No
Size / Location of Existing Water Main(s): 6"	DI / N	I side of Lee Wa	aters F	Rd	
Additional Comments:					
Developer may be required to install/upgrade water mains, based or Review Process.	n fire fl	ow test results or Fire	Departn	nent Co	de. This will be resolved in the Plan
* * * * * * * * * * * * * * * * * * * *	* * *	* * * * * * * *	* * *	* * :	* * * * * * * * * * * * * *
SEWER COMMENTS: NOTE: Comments	reflec	t only what facili	ties we	re in e	existence at the time of this review.
In Drainage Basin:	<b>✓</b>	Yes			No
At Development:		Yes		<b>✓</b>	No
Approximate Distance to Nearest Sewer: +/-	150'	east w/easemen	ıt		
Estimated Waste Generation (in G.P.D.): A	DF=	: 3,680		P	Peak= 9,200
Treatment Plant:		Noon	nday		
Plant Capacity:	<b>✓</b>	Available		Not	Available
Line Capacity:	<b>~</b>	Available		Not	Available
Projected Plant Availability:	<b>~</b>	0 - 5 years		5 - 1	0 years
Dry Sewers Required:		Yes	<b>✓</b>	No	
Off-site Easements Required:	<b>✓</b>	Yes*		No	*If off-site easements are required, Develope must submit easements to CCWS for
Flow Test Required:		Yes	<b>✓</b>	No	review/approval as to form and stipulations prior to the execution of easements by the
Letter of Allocation issued:		Yes	<b>✓</b>	No	property owners. All easement acquisitions are the responsibility of the Developer
Septic Tank Recommended by this Departmen	t: 🗆	Yes	<b>✓</b>	No	
Subject to Health Department Approval:		Yes	<b>✓</b>	No	
Additional					

PETITION NO. Z-011

APPLICANT Loyd Development Services

Comments:

Developer will be responsible for connecting to the existing County water and sewer systems, installing and/or upgrading all outfalls and water mains, obtaining on and/or offsite easements, dedication of on and/or offsite water and sewer to Cobb County, as may be required. Rezoning does not guarantee water/sewer availability/capacity unless so stated in writing by the Cobb County Water System. Permit issuances subject to continued treatment plant compliance with EPD discharge requirements.

<b>APPLICANT: Loyd Development Services</b>	PETITION NO.: <u>Z-11</u>						
PRESENT ZONING: <u>R-20</u>	PETITION FOR: <u>RA-5</u>						
**********	*********						
STORMWATER MANAGEMENT COMMENTS							
FLOOD HAZARD: YES NO POSSIBLY, NO	T VERIFIED						
DRAINAGE BASIN: Rubes Creek FLOOD HAZARD INFO: Zone X  FEMA Designated 100 year Floodplain Flood.  Flood Damage Prevention Ordinance DESIGNATED FLOOD HAZARD.  Project subject to the Cobb County Flood Damage Prevention Ordinance Requirements.  Dam Breach zone from (upstream) (onsite) lake - need to keep residential buildings out of hazard.							
<u>WETLANDS:</u> ☐ YES ☐ NO ☐ POSSIBLY, NOT VE	ERIFIED						
Location:							
☐ The Owner/Developer is responsible for obtaining any requestion of Engineer.	uired wetland permits from the U.S. Army						
STREAMBANK BUFFER ZONE: YES NO P	OSSIBLY, NOT VERIFIED						
<ul> <li>Metropolitan River Protection Area (within 2000' of Chattahe buffer each side of waterway).</li> <li>Chattahoochee River Corridor Tributary Area - County reviews</li> <li>Georgia Erosion-Sediment Control Law and County Ordina</li> <li>Georgia DNR Variance may be required to work in 25 foot</li> <li>County Buffer Ordinance: 50', 75', 100' or 200' each side of</li> </ul>	ew ( <u>undisturbed</u> buffer each side). nce - County Review/State Review. streambank buffers.						
DOWNSTREAM CONDITIONS							
<ul> <li>□ Potential or Known drainage problems exist for developmer</li> <li>□ Stormwater discharges must be controlled not to exceed the drainage system.</li> <li>□ Minimize runoff into public roads.</li> </ul>							
Minimize the effect of concentrated stormwater discharges of	0 1 1						
Developer must secure any easements required to receive naturally	concentrated discharges where none exist						
Existing Lake Downstream - Additional BMP's for erosion sediment controls will be requ	uired.						
Lake Study needed to document sediment levels.	meu.						
Stormwater discharges through an established residential ne Project engineer must evaluate the impact of increased vo project on existing downstream system through Kell High S	lume of runoff generated by the proposed						

APPLICANT: Loyd Development Services	PETITION NO.: Z-11
PRESENT ZONING: <u>R-20</u>	PETITION FOR: <u>RA-5</u>
**********	* * * * * * * * * * * * * * * * * * * *
STORMWATER MANAGEMENT COMME	NTS – Continued
SPECIAL SITE CONDITIONS	
Provide comprehensive hydrology/stormwater control  Submit all proposed site improvements to Plan Revie  Any <b>spring activity</b> uncovered must be addressed by  Structural fill must be placed under the direct	ew. y a qualified geotechnical engineer (PE).
engineer (PE).  Existing facility.	non or a quantities registered everyon georgen
Project must comply with the Water Quality requiren Water Quality Ordinance.	nents of the CWA-NPDES-NPS Permit and County
Water Quality/Quantity contributions of the existing conditions into proposed project.	g lake/pond on site must be continued as baseline
Calculate and provide % impervious of project site.	
Revisit design; reduce pavement area to reduce runo:	ff and pollution.

#### **ADDITIONAL COMMENTS**

- 1. This site is located to the south of Lee Waters Road at its terminus. The existing site is mostly wooded with average slopes ranging from approximately 4 to 15%. The majority of the site drains to the east into and through the adjacent Kell High School athletic fields. Approximately 1.5 acres of the western portion of the site drains to the south into the Shallowford Industrial Park.
- 2. The proposed site plan shows the detention pond located at the northeast corner of the parcel. The natural low point of the site is at the rear of Lot 8. The detention facility may need to be relocated to this location during Plan Review.

APPLICANT: Loyd Development Services	PETITION NO.: Z-11			
PRESENT ZONING: R-20	PETITION FOR: RA-5			
* * * * * * * * * * * * * * * * * * * *	********			
TRANSPORTATION COMMENTS:				

ROADWAY	AVERAGE DAILY TRIPS	ROADWAY CLASSIFICATION	SPEED LIMIT	JURISDICTIONAL CONTROL	MIN. R.O.W. REQUIREMENTS
Lee Waters Road	N/A	Local	25 mph	Cobb County	50'

#### COMMENTS AND OBSERVATIONS

Lee Waters Road is classified as a local and according to the available information the existing right-of-way does not meet the minimum requirements for this classification.

#### RECOMMENDATIONS

Recommend applicant consider entering into a development agreement pursuant to O.C.G.A. 36-71-13 for dedication of the following system improvements to mitigate traffic concerns: a) donation of right-of-way on the south side of Lee Waters Road, a minimum of 25' from the roadway centerline.

Recommend applicant be required to meet all Cobb County Development Standards and Ordinances related to project improvements.

Recommend curb, gutter, and sidewalk along the Lee Waters Road frontage to Kell High School driveway.

Recommend curb and gutter along both sides and sidewalk along one side of proposed development roadway.

Recommend private streets be constructed to the Cobb County Standard Specifications.

If guest parking is required, recommend it be located outside of the right-of-way.

#### STAFF RECOMMENDATIONS

#### **Z-11 LOYD DEVELOPMENT SERVICES**

- A. It is Staff's opinion that the applicant's rezoning proposal will permit a use that is not suitable in view of the use and development of adjacent and nearby properties. The parcel, though currently zoned residential (R-20), lies within an area forecast as IC industrial compatible and is surrounded by other nonresidential uses including heavy industrial users as well as institutional entities such as a public high school (Carlton J. Kell High School) and nonprofit baseball complex (East Cobb Baseball). Though an argument can be made that allowing residential adjacent to existing industrial is not as detrimental as allowing industrial adjacent to existing residential, the County must act to preserve these recognized potential industrial areas while also working to curb potential, future incompatibilities between these uses.
- B. It is Staff's opinion that the applicant's rezoning proposal will have an adverse effect on the usability of adjacent or nearby property. Though disclosures and warnings can be given to all future residential neighbors, the addition of a residential neighborhood such as the one proposed adjacent to established industrial uses allows for the potential of neighbor discord if the new residents experience impacts from theses established industrial activities. Located within an area forecast as industrial compatible, Staff recognizes the benefit of adhering to this designation in an effort to curtail undue adverse effects upon established industrial neighbors in the form of potential future complaints.
- C. It is Staff's opinion that the applicant's rezoning proposal will not result in a use which would cause an excessive or burdensome use of existing streets, transportation facilities, utilities, or schools. This opinion can be supported by the departmental comments contained in this analysis.
- D. It is Staff's opinion that the applicant's rezoning proposal is not in conformity with the policy and intent of the *Cobb County Comprehensive Plan*. As mentioned, the subject property is located within an area designated as IC industrial compatible. These areas are ones the County has recognized as capable of supporting light industrial, office/warehouse, and distribution centers. These uses can be regional-serving employment areas and could provide for transitional uses between more intensive land uses and ones of less intensity. The current request does not further these goals.
- E. It is Staff's opinion that there are existing and changing conditions affecting the use and development of the property which give supporting grounds for denying the applicant's rezoning proposal. Though currently zoned residential, the property is located within an area designated as IC industrial compatible on the future land use map and recognized by the *Cobb County Comprehensive Plan* as a potential area of providing regional employment as industrial uses best suited to its location adjacent to major thoroughfares and the railroad to the west. Established and continued development in the immediate area has been of a nonresidential nature including immediately adjacent industrial uses as well as the public high school to the northeast and the institutional baseball complex to the north.


The proposed 23 lot subdivision includes minor variances that would be required if approved as presented including setback and lot width variances. Though, more importantly, consideration must be given to the potential impact such a residential development may have upon those aforementioned existing industrial users in the area. One may argue that to locate residential next to existing industrial has less potential for negative feedback than does locating industrial next to existing residential and, almost certainly, the developer will wish to include disclosures in the marketing and sales materials of the subdivision indicating its proximity to these existing uses, these in no way can

#### **Z-11 LOYD DEVELOPMENT SERVICES (Continued)**

be seen as guarantees that future residents will not have issues with the nearby industry and this would be a disservice to these established uses that have located within the industrial compatible, industrially zoned area. In this case, in particular, adhering to the *Plan's* recommendation not only ensures that Cobb continues to reserve appropriate area for industrial land users and the employment they may bring, but it also curtails the potential discomfort of future residential neighbors.

Based on the above analysis, Staff recommends DENIAL.

The recommendations made by the Planning and Zoning Staff are only the opinions of the Planning and Zoning Staff and are by no means the final decision. The Cobb County Board of Commissioners makes the final decisions on all Rezoning and Land Use Permits at an advertised public hearing.



process.

# Application No. Z-11

PC: March 7, 2017 BOC: March 21, 2017

## **Summary of Intent for Rezoning\***

a)	Proposed unit square-footage(s):	Ranging from 2,000 square feet to 3,200 square feet.
b)	Proposed building architecture:	Traditional
		renderings/elevations provided under separate cover).
c)	List all requested variances:	As shown on site plan.
Non-		ach additional information if needed)
a)	Proposed use(s): N/A	
<b>u</b> )	1100000 455(5)1	
<b>b</b> )	Proposed building architecture:	
<u>c)</u>	Proposed hours/days of operation	1:
d)	List all requested variances:	
3. Ot	her Pertinent Information (List or at	tach additional information if needed)
ΔI+	hough the subject property is shown on	Cobb County's Future Land Use Map in an area denominated
		pining properties on the south side of Lee Waters Road are
and	nave been residential in use. The appli	icant is proposing a 23 lot single-family detached subdivision.
		oposed site plan owned by the Local, State, or Federal Gover
		nt owned lots, County owned parcels and/or remnants, etc., a
(Plea	ase list all Right-of-Ways, Government clearly showing where these propertion	

of Intent for Rezoning or any portion of the Application for Rezoning at any time during the Rezoning