

REVISE

**JAN 23** 

COBB CO. CUMM. ZONING DIV

The Estates

Land Lot 259, 20th District Cobb County, Georgia

north

2. Waive public road frontage requirement requirement for lot 2 from 75' to 5'. 1. Reduction of public road frontage

10.11 AC

on lots 3, 4, and 5.

30,000 SF

R-30

Total Lots Shown: Fotal Site Area:

Site Data

Present Zoning:

Min. Lot Size:

\*Variance Request:

prepared for:

6M Properties, LLC





- NOTES:
  1. Boundary survey provided by owner, dated April 14, 1981.
  2. Topographic information provided by CODD County (319, 3). According to Flood insulance Rate thap (FIRPL) 130092738 August (8, 1982), no partion of this site lias within the 100 yellow
- Ligora presenta are troun to exist on site.

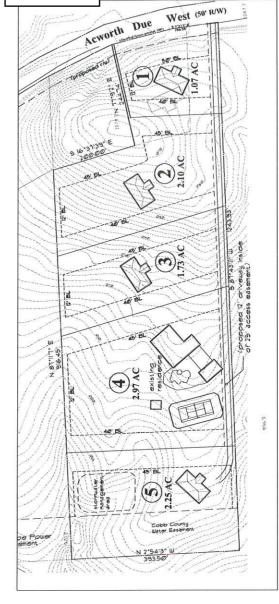
  5. No stream of west and as a volum, so site.

  5. No stream of west and as a volum, so site.

  6. No site.

  1. Lilling, essements exist on site and are shown.

  6. Stormachial in site and will be revised based on "Apricous" or conception in site and will be revised based on "Apricous" or conception.



APPLICANT:	BEB Investments, LLC	PETITION No.: V-1	7			
PHONE:	404-550-3520	DATE OF HEARING:	02-15-2017			
		_	R-30			
REPRESENTA	TIVE: Garvis L. Sains, Jr.	PRESENT ZONING:	K-30			
PHONE:	770-422-7016	LAND LOT(S):	259			
TITLEHOLDE	R: 6M Properties, LLC	DISTRICT:	20			
PROPERTY LO	On the west side of	SIZE OF TRACT:	10.11 acres			
Acworth Due We	est Road, north of Brigade Trail	COMMISSION DISTRI	ICT: 1			
(1049 Acworth D	Oue West Road).					
TYPE OF VAR	IANCE: 1) Waive the minimum road f	rontage from the required 75	5 feet to 5 feet for lot 2;			
2) Allow three lo	ts to have no public road frontage to acce	ss off a private easement for	lots 3-5; 3) Reduce the required			
lot size for a lot of	off a private easement from 80,000 square	feet to 75,358 square feet for	or lot 3 and 4) waive the front			
setback for lots 2	-5 from the required 50 feet to 45 feet.					
OPPOSITION: No. OPPOSED PETITION No SPOKESMAN						
	PEALS DECISION R.	20 days	R-20 West Points Dr.			
	MOTION BYSECONDED	SITE	R-20/OSC			
HELD CA	ARRIED		20			

R-30

STIPULATIONS:

ION No.: V-17

\*

#### **COMMENTS**

**TRAFFIC:** This request will not have an adverse impact on the transportation network.

**DEVELOPMENT & INSPECTIONS:** No comment.

**SITE PLAN REVIEW:** If this variance request is approved, a Land Disturbance Permit must be obtained prior to the issuance of any building permits. The engineer must submit the civil engineering plans for this subdivision to the Site Plan Review Section, Community Development Agency for review and approval. Call 770-528-2147. A final subdivision plat must also be recorded prior to the issuance of any building permits. The surveyor must submit the plat to the Site Plan Review Section, Community Development Agency for review and approval prior to recording.

**STORMWATER MANAGEMENT:** Stormwater management will be required for this development due to existing downstream drainage issues. Design details, location and configuration will be addressed during Plan Review.

**HISTORIC PRESERVATION:** After examining Civil War trench maps, Cobb County historic property surveys, county maps, and various other resources, staff has no comments regarding the impact or treatment of historic and/or archaeological resources.

**DESIGN GUIDELINES:** Staff has determined that the subject sites are not within the boundaries of approved design guidelines study areas; therefore do not have to comply with design guidelines requirements. No comments.

**CEMETERY PRESERVATION:** No comment.

WATER: No conflict.

**SEWER:** No conflict. Applicant should be made aware that for new subdivisions, lots <80,000 ft2 must connect to sanitary sewer.

<b>APPLICANT:</b>	BEB Investments	PETITION No.:	V-17

\*

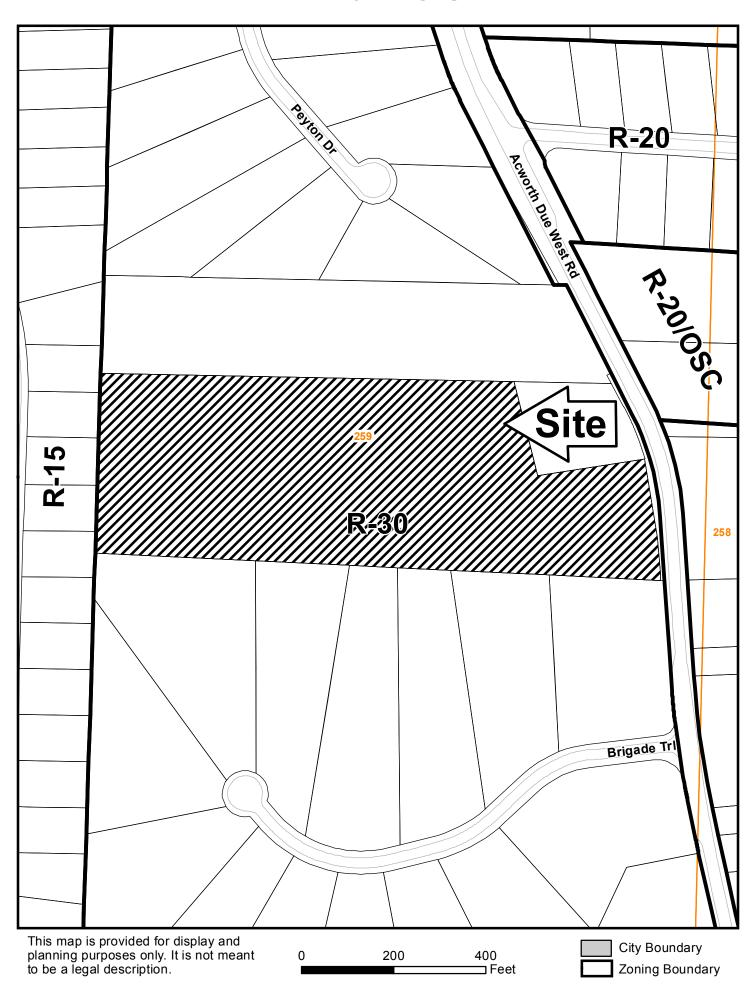
**FIRE DEPARTMENT:** ACCESS: Fire apparatus access roads shall extend to within 150 feet of all portions of the facility or any portion of the exterior wall of the first floor (State Modifications IFC 503.1 2006 Edition).

All access roads shall meet the American Association of State and Highway Transportation Officials (AASHTO) design manual live load standard HS20 (75,000 lbs.) with an unobstructed width of not less than 20 feet, 25 foot inside radius, 50 foot outside turning radius and unobstructed vertical clearance of not less than 13 feet 6 inches.

Maximum slope of the access road in reference to the apparatus is 10% Front to Back and 5% Side to Side. Maximum grade of roadways leading to Fire Access roads refer to the Cobb County Development Standard Section 400: 14% for Non-Residential. Maximum angle of departure is 8.5%.

Dead-end access roads in excess of 150 feet shall be provided with a turn-around (IFC 503.2.5 2006 Edition). Cul-de-sac with or without an island: minimum 60-foot radius to outside curb, measured to inside of curb and a minimum lane width = 24 feet (Cobb County Development Standard 401.09). Single-Family cul-de-sac without island: 38-foot outside radius with island reverts to commercial dimensions. Hammerhead turn-around: total of 110 feet needed (45 feet + 20 feet wide roadway + 45 feet).

## V-17-2017 GIS





Revised: 03-23-2016

# Application for Variance Cobb County

(type or print clearly)

Application No.	V-1+		
Hearing Date: _	February 15, 2017		

Applicant <u>BEB Investments</u> , LLC	Phone # _	404-550-3520	E-mail _	peterbright333@gmail.com
SAMS, LARKIN, HUFF & BALLI, LLP by: Garvis L. Sams, Ir. (representative's name, printed)				
(representative's signature)	Phone #_			gsams@slhb-law.com
My commission expires: 2.27	19 Julia	Signer Si	ed, sealed and de	elivered in presence of:  L. K.;  Notary Public
Titleholder See Attached	Phone #	PUBLIC OF	E-mail _	
Signature(attach additional signatures, if need	.,,	COUNT Street	et, city, state and	zip code)
My commission expires:				Notary Public
Present Zoning of Property R-30  Location On the west side of Acworth I	Due West Ro			
(street	address, if appl	icable: nearest intersec	tion, etc.)	
Land Lot(s)	District _	20th	Size of ?	Tractl0.11 _Acre(s)
Please select the extraordinary and excondition(s) must be peculiar to the piece	•		e piece of	property in question. The
Size of Property X Shape of P	roperty	CTopograph	y of Property	yOther
Does the property or this request need a se	econd electri	cal meter? YES	NO	OX
The Cobb County Zoning Ordinance Sect determine that applying the terms of the hardship. Please state what hardship woul A literal interpretation or enforcement of the proposed development of the subject	Zoning Ord d be created provisions o	inance without the by following the	he variance normal tern	would create an unnecessary as of the ordinance:
List type of variance requested: To waive	the required	I minimum 75' pu	ublic road fro	ontage.

#### V-17 (2017)**ATTACHMENT** E APPLICATION **Exhibit**

Application No.: V- 17
BZA Hearing Date: Feb. 15, 2017

Applicant: BEB INVESTMENTS, LLC

Titleholders: 6M PROPERTIES, LLC

PIN#: 20025900050

PROPERTY OWNER'S CERTIFICATION

The undersigned(s) below, or as attached, is the owner of the property considered in this application.

Its: Manager
Elizabeth Bright

Address:


1049 Acworth Dne West Rd Kennesque GA 30152

Telephone No.: (404) 550 -3520

12-8-16 Date

(Notary Seal)





#### A LIMITED LIABILITY PARTNERSHIP

GARVIS L. SAMS, JR. JOEL L. LARKIN PARKS F. HUFF JAMES A. BALLI

Suite 100 376 Powder Springs Street Marietta, Georgia 30064-3448 770•422•7016 TELEPHONE 770•426•6583 FACSIMILE

ADAM J. ROZEN

SLHB-LAW.COM

January 23, 2017

#### VIA HAND DELIVERY

Mr. John P. Pederson, AICP, Manager Cobb County Zoning Division Community Development Agency 1150 Powder Springs Road, Suite 400 Marietta, GA 30064



Re:

Variance Application of BEB Investments, LLC regarding a 10.11

Acre Tract (V-17)

#### Dear John:

As you know, this firm represents BEB Investments, LLC ("BEB") concerning the above-captioned Variance Application. In that regard, the application is scheduled to be heard and considered by the Cobb County Board of Zoning Appeals on February 15, 2017.

The original site plan filed concurrently with the Variance Application included requests for Variances waiving the required public road frontage of seventy-five feet (75') for Lots 2, 3, 4 & 5. After careful study and discussions with the Stormwater Management Division, BEB has provided us with the authority to formally submit a Revised Site Plan, the requisite number of copies of which are enclosed.

The revised plan includes lot sizes ranging from 1.76 acres – 3.02 acres with one of the lots, on the Acworth Due West Road frontage, being exactly 1 acre in size. Since the existing zoning of the property is R-30 the lot sizes vastly exceed 30,000 square feet. Additionally, the Revised Site Plan modifies the Variance proposal so that the waivers now sought are as follows:

- 1. A reduction of public road frontage for Lot 2 from seventy-five feet (75') to five feet (5').
- 2. In accordance with direction from Stormwater staff, a waiver of public road frontage on Lots, 3, 4 & 5, a more efficient lot layout and is consistent with Ordinance requirements which anticipate a waiver of public road frontage for three lots. With this new site plan we avoid having flag lots for Lots 3, 4 & 5.

### SAMS, LARKIN, HUFF & BALLI

A LIMITED LIABILITY PARTNERSHIP

#### VIA HAND DELIVERY

Mr. John P. Pederson, AICP, Manager Cobb County Zoning Division Community Development Agency January 23, 2017 Page 2

Please do not hesitate to contact me should you have any questions whatsoever regarding the foregoing. With kind regards I am

Very truly yours,

SAMS, LARKIN, HUFF & BALLI, LLP

Garvis L. Sams, Jr. gsams@slhb-law.com

GLS/klk Enclosures

cc: Members, Cobb County Board of Zoning Appeals (via email w/attachment)

Mr. Dana Johnson, AICP, Director (via email w/attachment)

Mr. Lee McClead, Deputy Director (via email w/attachment)

Mr. Jason S. Gaines, AICP, Planning Division Manager (via email w/attachment)

Mr. Jason Campbell, Planner III (via email w/attachment)

Mr. Terry Martin, Planner II (via email w/attachment)

Mr. Donald Wells, Zoning Analyst (via email w/attachment)

Ms. Tannesha Bates, Zoning Analyst (via email w/attachment)

Ms. Amy Diaz, P.E., Cobb County DOT (via email w/attachment)

Ms. Ashley White, P.E., Cobb County DOT (via email w/attachment)

Mr. Tim Davidson, Cobb County Water System (via email w/attachment)

Mr. David Breaden, P.E., Cobb County Stormwater Management

(via email w/attachment)

Ms. Pam Mabry, County Clerk (via email w/attachment)

Ms. Lori Barton, Deputy County Clerk (via email w/attachment)

Ms. Robin Presley, Deputy County Clerk (via email w/attachment)

Mr. and Mrs. Peter Bright (via email w/attachment)

Mr. David Myer, RLA (via email w/attachment)