DECEMBER 20, 2016 ZONING HEARING "OTHER BUSINESS" COMMISSION DISTRICT 2

ITEM OB-060

To consider a stipulation amendment and site plan amendment for Feroz Ali regarding rezoning application Z-159 of 2003 (HRS, INC.), for property located on the east side of Powers Ferry Road, south of Terrell Mill Road, in Land Lots 923 and 938 of the 17th District (1445 Powers Ferry Road). (Continued by Staff from the October 18, 2016 and November 15, 2016 Board of Commissioners hearing)

BACKGROUND

The subject property was zoned to CRC in 2003 for a convenience store with fuel sales, and a carwash. That proposed plan never came to fruition and the old gas station is still on the property. The applicant would like to demolish the old buildings and develop a new 4,500 square foot building. 3,000 square feet of the proposed building would be used for the convenience store and 1,500 square feet of the building would be used for retail. The applicant is showing the buffer area that was approved in the 2003 zoning action. If approved, all other zoning stipulations would remain in effect.

STAFF COMMENTS

Stormwater Management: Subject to approval of stormwater management plan at Plan Review.

RECOMMENDATION

The Board of Commissioners consider the request for the site plan and stipulation amendments.

ATTACHMENTS

Other Business application and stipulations.

Application for "Other Business" Cobb County, Georgia

(Cobb County Zoning Division – 770-528-2035)

BOC Hearing Date Requested:

Oct. 18: 2016

Applicant <u>:</u>	Feroz Ali (applicant's name printed)	Pho	ne #:
A J.J.,		T7. N.	√a:1.
Address:		L -IV	Iail:
SAMS, LARKIN,	HUFF & BALLI, LLP Addr	ess: 376 Powder Springs Street	, Suite 100, Marietta, GA 30064
(representative)			
	Phone #:	770-422-7016 F-Mail	phuff@slhh-law.com.or.arozen@slhh-law.com
(representative's	signature)	770 IZZ 7010 E-Wan.	phuff@slhb-law.com or arozen@slhb-law.com
G! I	and delicement in museum or of		NO NO MA
Signed, sealed a	and delivered in presence of:		
ATULL	alllie	My commission expi	ires: 2 (6 28 \ 7)
Notary Public			8 % 1C
Titleholder(s	s): SM Lalani Properties,	LLC Phone #	GEORGIA
TitleHolder (.	(property owner's n	name printed)	A CORCUMENTAL OF THE PROPERTY
Address:		E-N	Iail:
See attached for	ar cionaturas		
(Property owner)			
Cr. 1 1 1	1112 11		
	and delivered in presence of:		
		My commission exp	ires:
Notary Public			
Commission	District: 2	Zoning Case:	Z-159 of 2003
Size of prop	erty in acres: 0.689		Hearing: Nov. 18, 2003
Size of prop	orty in derest		
Location: O	n the east side of Powers Ferry l	Road, south of Terrell Mill R	Road (1445 Powers Ferry Road)
	(street address, if applicable; ne		
Land Lot(s)	923, 938	Distric	2t(s):17th
State specifi	cally the need or reason(s) for Other Rusiness:	To approve revised site plan
			To approve revised site plan
for the redeve	lopment of a convenience store	with fuci saics.	

^{*}Applicant specifically reserves the right to amend any information set forth in this Other Business Application at any time during the Other Business process.

ATTACHMENT TO APPLICATION FOR OTHER BUSINESS

Application No.: OB - 60BOC Hearing Date: Oct. 18, 2016

Applicant:

Feroz Ali

Titleholder: <u>SM LALANI PROPERTIES, LLC</u>

PIN#:

17093802130

PROPERTY OWNER'S CERTIFICATION

The undersigned(s) below, or as attached, is the owner of the property considered in this application.

Signature of Owner

Date

Printed Name: Fesor All

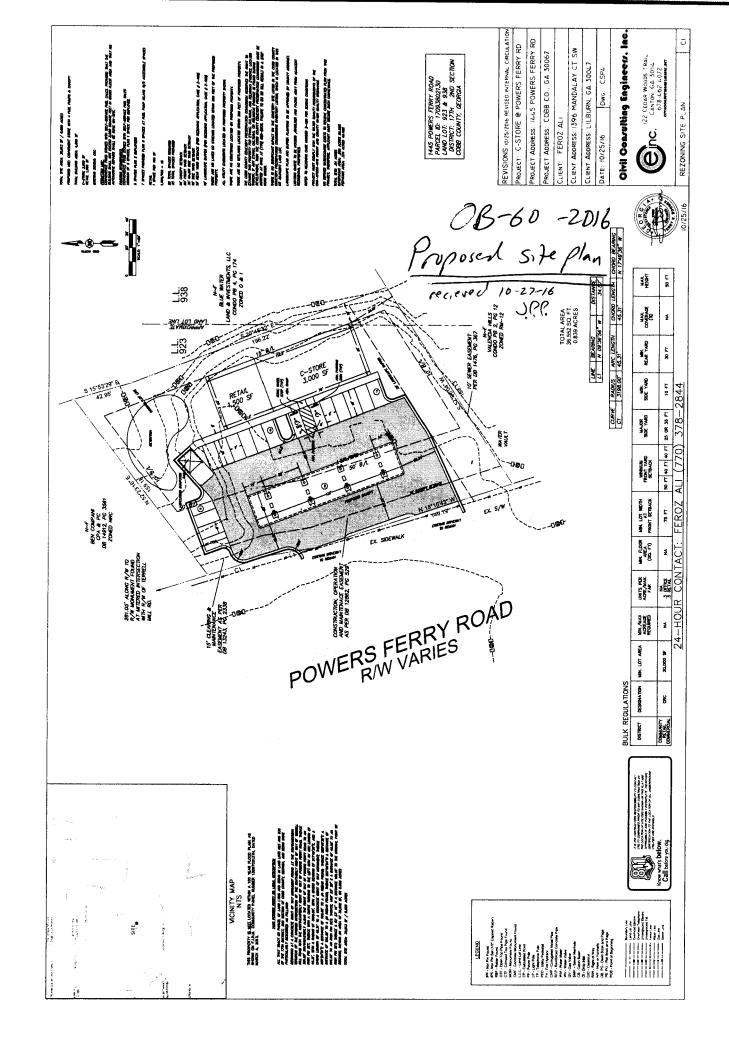
Address:

1396 Mandalay of Sco. Lilburn GA 30047

Telephone No.: (770) 378 - 2944

Signature of Notary Public

(Notary Seal)



PAGE 4 OF 9	APPLICATION NO	Z-159
ORIGINAL DATE OF APPLICATION:	11-18-03	
APPLICANTS NAME:	HRS, INC.	

THE FOLLOWING REPRESENTS THE FINAL DECISIONS OF THE COBB COUNTY BOARD OF COMMISSIONERS

BOC DECISION OF 12-16-03 ZONING HEARING:

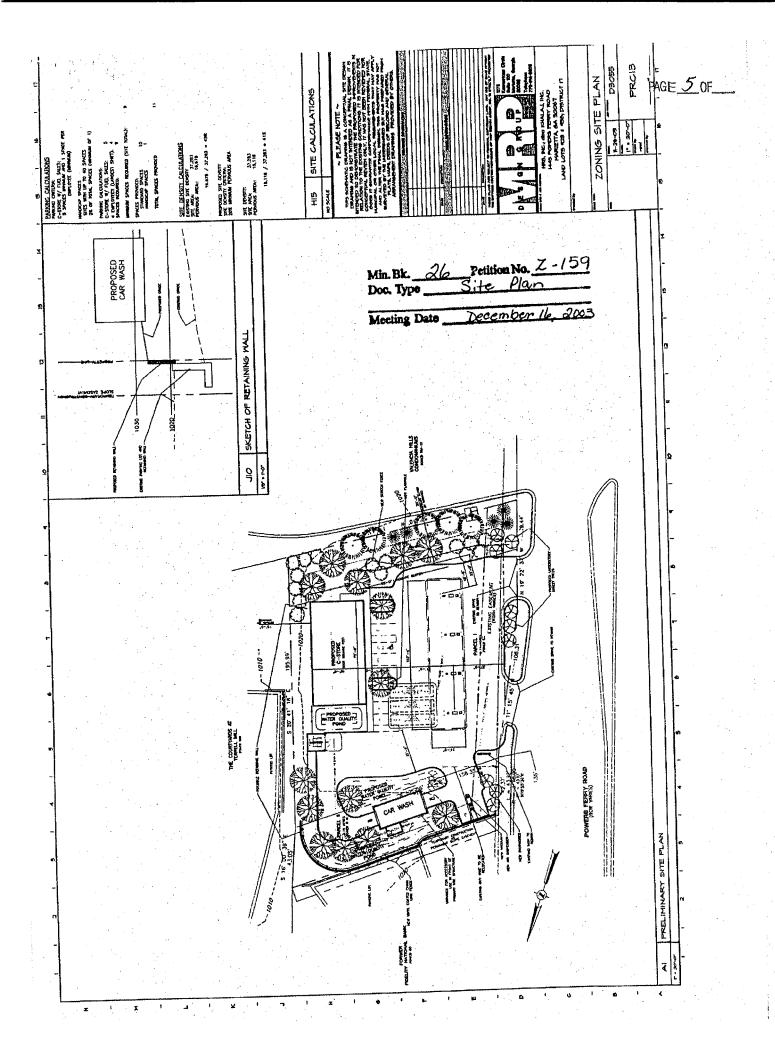
HRS, INC. (Motiva Enterprises, LLC, owner) for Rezoning from GC and OI to CRC for the purpose of a Convenience Store with Fuel Sales and Retail in Land Lots 923 and 938 of the 17th District. Located on the east side of Powers Ferry Road, south of Terrell Mill Road.

MOTION: Motion by W. Thompson, second by Goreham, as part of the Consent Agenda, to **approve** rezoning to the **CRC** zoning district **subject to**:

- site plan dated November 26, 2003 (copy attached and made a part of these minutes)
- letter of agreeable stipulations from Mr. William M. Lotz dated December 1, 2003 (copy attached and made a part of these minutes)
- Water and Sewer Division comments and recommendations
- Stormwater Management Division comments and recommendations
- Cobb DOT comments and recommendations, <u>except</u> that the two existing curb cuts are allowed to remain

VOTE: ADOPTED unanimously

\$12 10 1813





December 1, 2003

Cobb County Planning Commission 191 Lawrence Street Suite 300 Marietta, GA 30060-1661

Dear Commissioners,

On behalf of HRS, Incorporated, Shell Oil Products U.S., and the Valencia Hills Condominium Association, MRP Design Group, Incorporated requests to be placed on the Consent Agenda for the December Planning Commission Hearing for the pending rezoning application, case number Z-159, for 1445 Powers Ferry Road (Land Lots 923 and 938, 17th District, Second Section).

Our client has agreed that the construction and operations of the facility will be in conformance with the attached zoning stipulations, dated December 1, 2003. Furthermore, we will comply with all applicable development regulations as well as the planning, water, sewer and stormwater management comments and recommendations identified in the December staff analysis. We also intend to comply with all transportation comments and requirements except for closure of the south driveway. Due to tanker truck access requirements for delivery of fuel, we respectfully request exception from this requirement.

Sincerely,

Hassan Khalai

Owner HRS, Inc. Roy Babin President

Valencia Hills Condominium

Association

William M. Lotz Project Manager MRP Design Group, Inc.

1275 Kennestone Circle Suite 100 Marietta, Georgia

cc: Cobb County Clerk

Cobb County Board of Commissioners

Telephone (770) 514-8803

Facsimile (770) 514-0142

Internet Website

COUNTY CLERK/ASST. COUNTY CLERK (DEPUTY COUNTY CLERK COBB COUNTY, GEORGIA

Petition No		GE 7 OF_
Meeting Da	Zanina Stroulations	
	referenced in Letter	-

Zoning Stipulations

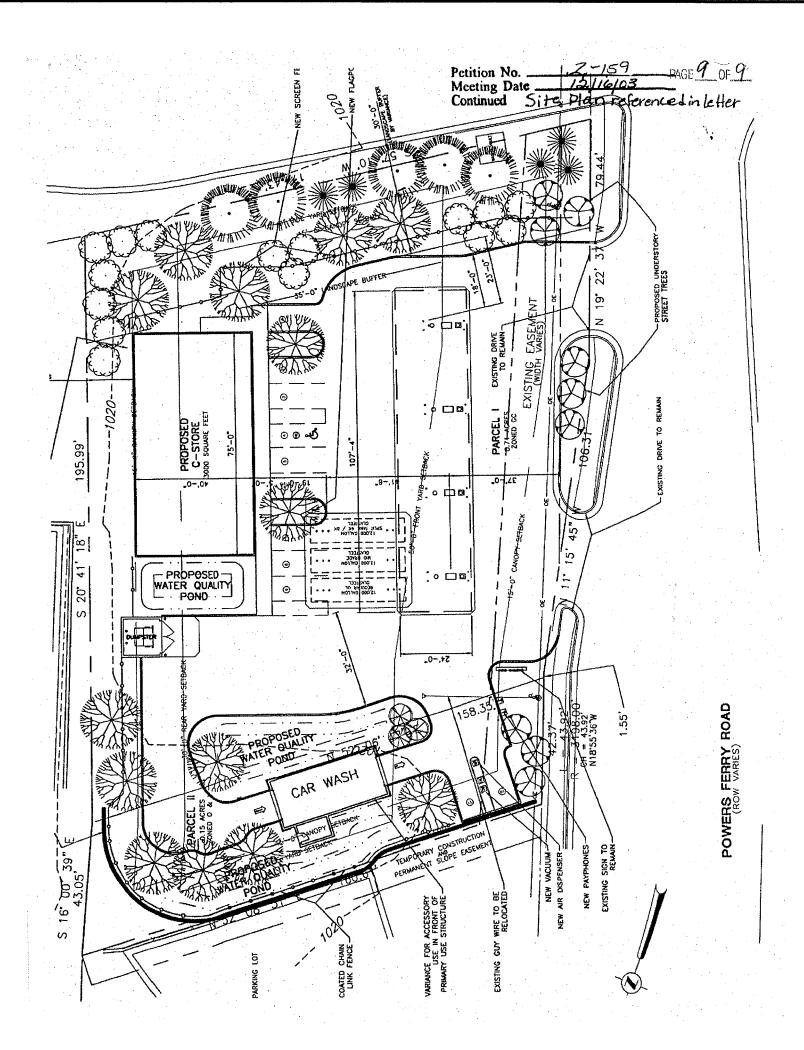
December 1, 2003

Rezoning Application, Case Number Z-159 1445 Powers Ferry Road Land Lots 923 and 938, 17th District

- 1. The proposed improvements will be generally in conformance with the Zoning Site Plan, sheet PRC13, dated November 26, 2003 and attached as Exhibit A.
- 2. The proposed improvements will comply with all applicable federal, state and county development regulations as well as the planning, water, sewer and stormwater management comments and recommendations identified in the December staff analysis.
- 3. The proposed improvements will comply with all transportation comments and requirements identified in the December staff analysis, except for closure of the south driveway.
- 4. The convenience store and car wash buildings will be constructed primarily of brick, stucco and glass, with earth tone colors.
- 5. Review and approval of the landscaping within the required landscape buffer will be by an architectural review committee made up by one representative each from the Valencia Hills Condominium Association, the developer and Cobb County Community Development Department. Agreement of the landscape materials and plan will be based on use of locally available materials as presently in use in other areas of the county.
- 6. Neon advertising signs attached to the windows shall not be allowed. Window advertising decals and posters shall not be allowed. Except for the grand opening banners and the signs as may be mandated by Shell Oil Products U.S. or future fuels suppliers from time to time, portable and temporary signs shall not be allowed.
- 7. The maximum canopy fascia height allowed is 36"; the backlit accent band will be allowed only on the north and west sides of the canopy.
- 8. Advertising signs will not be allowed on the car wash building exterior. Signage shall be limited to signs that are required for proper operation and safety of the car wash equipment.
- 9. The retail operations shall be limited to convenience store type retail sales as presently found in other areas of the county, including fuel sales, convenience food and beverage sales and car wash services. Third party tenants and fast food operations shall not be allowed.
- 10. The dumpster and all refuse storage containers shall be enclosed with an 8'-0" high masonry wall and equipped with lockable metal access gates. Servicing shall be requested during hours of store operation.

Petition No	2-159	0
Meeting Date .	12/16/03	PAGE 0 OF
Continued		

- 11. Delivery of fuel shall be requested during hours of store operation.
- 12. Site lighting will not exceed one-foot candle measured at the property line as required by Cobb County. Light fixtures at the south edge of the canopy shall be equipped with cut off shields to limit glare and light pollution.
- 13. Store operating hours will be 6:00 am to 11:00 pm; seven days a week. Operation of exterior store, canopy and site lights after normal operating hours will be limited to that essential for premises safety and security.
- 14. Canopy downspouts shall be piped to the proposed onsite storm sewer system.
- 15. The required buffer screening fence will be replaced with a 8'-0" tall opaque fence constructed of durable, low maintenance materials such a masonry or vinyl, with colors complementary to the store building materials. Additional fencing, to control litter and wind blown debris, shall be erected along the east and northern property lines.
- 16. The Valencia Hills Condominium Association shall maintain the option to maintain the landscaping between Baleric Drive and the landscape buffer screening fence as described in item 15. described in item 15.
- 17.A permanent sign and access easement shall be granted to the Valencia Hills Condominium Association for the purpose of erecting and maintaining a neighborhood entrance sign. Easement shall be located in the western portion of the 35'-0" landscape buffer, where Baleris Drive intersects Powers Ferry Road.



APPLICANT HRS, Inc

PRESENT ZONING GC. OI

PETITION NO. Z-159

PETITION FOR CRC

NOTE: Comments reflect only what facilities were in existence at the time of this review. WATER COMMENTS: Available at Development? _ No Yes Fire Flow Test Required? Yes □ No Size / Location of Existing Water Main(s): 8" DI/E side Powers Ferry Rd Additional Comments: Developer may be required to install/upgrade water mains, based on fire flow test results or Fire Department Code. This will be resolved in the Plan Review Process. ******** SEWER COMMENTS: No In Drainage Basin? Y Yes Y Yes At Development? No Approximate Distance to Nearest Sewer: At S property line Estimated Waste Generation (in G.P.D.): A D F Peak 1350 Treatment Plant: Sutton ... No Plant Capacity Available? Yes No Line Capacity Available? Yes Projected Plant Availability: 0 - 5 year 5 - 10 years over 10 years Dry Sewers Required? Yes ✓ No Yes* * If off-site easements are Off-site Easements Required? ✓ No required, Developer must submit easements to CCWS for review / Flow Test Required? Yes V No approval as to form and stipulations prior to the execution Letter of Allocation issued? Yes ✓ No of easement(s) by the property owner(s). All easement Septic Tank Recommended by this Department? Yes V No acquisitions are the responsibility of the Developer. Subject to Health Department Approval? Yes ✓ No

Additional Comments:

Any food service will require a grease trap and a car wash a sand/oil/grease trap

Developer will be responsible for connecting to the existing County water and sewer systems, installing and/or upgrading all outfalls and water mains, obtaining on and/or off site easements, dedication of on and/or off site water and sewer to Cobb County, as may be required. Rezoning does not guarantee water/sewer availability/capacity unless so stated in writing by the Cobb County Water System. Permit issuances subject to continued treatment plant compliance with EPD discharge requirements.

APPLICANT: HRS.Inc.	PETITION NO.: Z-159		
PRESENT ZONING: GC/OI	PETITION FOR: CRC		
********	***********************		
DRAINAGE COMMENTS	R 10/20		
Project subject to the Cobb County F Dam Breach zone from (upstream) (River FLOOD HAZARD INFO: None ain Flood. DESIGNATED FLOOD HAZARD. Flood Damage Prevention Ordinance Requirements. onsite) lake - need to keep residential buildings out of hazard.		
WETLANDS: ☐ YES ☒ NO ☐	POSSIBLY, NOT VERIFIED		
Location:			
The Owner/Developer is responsible of Engineer.	for obtaining any required wetland permits from the U.S. Army Corps		
STREAMBANK BUFFER ZONE:	YES NO POSSIBLY, NOT VERIFIED		
buffer each side of waterway). Chattahoochee River Corridor Tribu Georgia Erosion-Sediment Control I Georgia DNR Variance may be requ	(within 2000' of Chattahoochee River) ARC (review 35' undisturbed tary Area - County review (undisturbed buffer each side). Law and County Ordinance - County Review/State Review. nired to work in 25 foot streambank buffers. 100' or 200' each side of creek channel.		
DOWNSTREAM CONDITION	÷		
 Stormwater discharges must be condrainage system. Minimize runoff into public roads. Minimize the effect of concentrated 	ms exist for developments downstream from this site. Introlled not to exceed the capacity available in the downstream storm stormwater discharges onto adjacent properties. Introlled not to exceed the capacity available in the downstream storm stormwater discharges onto adjacent properties. Introlled not to exceed the capacity available in the downstream storm stormwater discharges onto adjacent properties.		
Additional BMP's for erosion sedim Lake Study needed to document sed Stormwater discharges through an e	liment levels. established residential neighborhood downstream. Impact of increased volume of runoff generated by the proposed project		

APPLICANT: HRS. Inc.	PETITION NO.: Z-159
PRESENT ZONING: GC/OI	PETITION FOR: CRC
* * * * * * * * * * * * * * * * * * * *	*******
DRAINAGE COMMENTS CONTINUED	
	Revised 10-15-03 R 10/20
SPECIAL SITE CONDITIONS	•
Provide comprehensive hydrology/stormwater controls to in Submit all proposed site improvements to Plan Review. Any spring activity uncovered must be addressed by a quasification of the direction engineer (PE). Existing facility. Project must comply with the Water Quality requirements Water Quality Ordinance. Water Quality/Quantity contributions of the existing lake conditions into proposed project. Calculate and provide % impervious of project site. Revisit design; reduce pavement area to reduce runoff and provide with the proposed project site.	alified geotechnical engineer (PE). of a qualified registered Georgia geotechnical of the CWA-NPDES-NPS Permit and County e/pond on site must be continued as baseline
INSUFFICIENT INFORMATION	
 □ No Stormwater controls shown □ Copy of survey is not current - Additional comments may exposed. □ No site improvements showing on exhibit. 	be forthcoming when current site conditions are

ADDITIONAL COMMENTS/SUGGESTIONS

- 1. The site is currently a gas station plateau perched above lands to north, east, and south with vegetated downslopes to those properties. No defined watercourse exists to receive concentrated flow from this project, therefore, applicant must secure such conveyance.
- 2. The proposed layout is very intensive with high pavement area for service rendered.
- 3. Concern is expressed regarding proposed retaining wall in rear being erected over and loading an existing retaining wall of unknown competency in the Courtyards at Terrell Mill. At Plan Review engineer must certify to lower wall as well as upper or tear out and reconstruct entire system from bottom up.
- 4. Concern is expressed regarding gap between existing wall to north and proposed north wall of site. This area will deteriorate and/or require high maintenance. Why not fill against existing wall and create landscape area at or near service plateau level?
- 5. Car wash must be rigged to have zero (0) discharge to stormdrain.

Revised Plan 10-14-03 to Zoning shows some reduction in impervious area but more reduction through better efficiency of use will be required at Plan Review. The original approval of this site allowed detention to be contained on the pavement surface. This can still be done, but, a Water Quality Best Management Practice must be added and there is little room left for Best Management Practice. Discharge of original detention was concrete flume downslope into Courtyards at Terrell Mill. According to plan presented this would be raze in favor of new building. This being so, the applicant will be required to renegotiate a new concentrated discharge for new detention. All other comments remain in effect.

APPLICANT: HRS, Inc.	PETITION NO.: Z-159
PRESENT ZONING: GC, OI	PETITION FOR:_CRC
*******	*******
TRANSPORTATION COMMENTS	

The following comments and recommendations are based on field investigation and office review of the subject rezoning case:

ROADWAY	AVERAGE DAILY TRIPS	CLASSIFICATION	MIN. R.O.W. REQUIREMENTS
Powers Ferry Road	39999	Arterial	100'

Based on 2002 estimated traffic counting data taken by GDOT.

Powers Ferry Road is classified as an Arterial and according to the available information, the existing right-of-way does meet the minimum requirements for this classification.

Sidewalk, curb and gutter were installed as part of the last road improvement project.

Close southern driveway.

RECOMMENDATIONS

Recommend combining driveways to make a single access.

Recommend applicant be required to meet all Cobb County Development Standards and Ordinances related to project improvements.