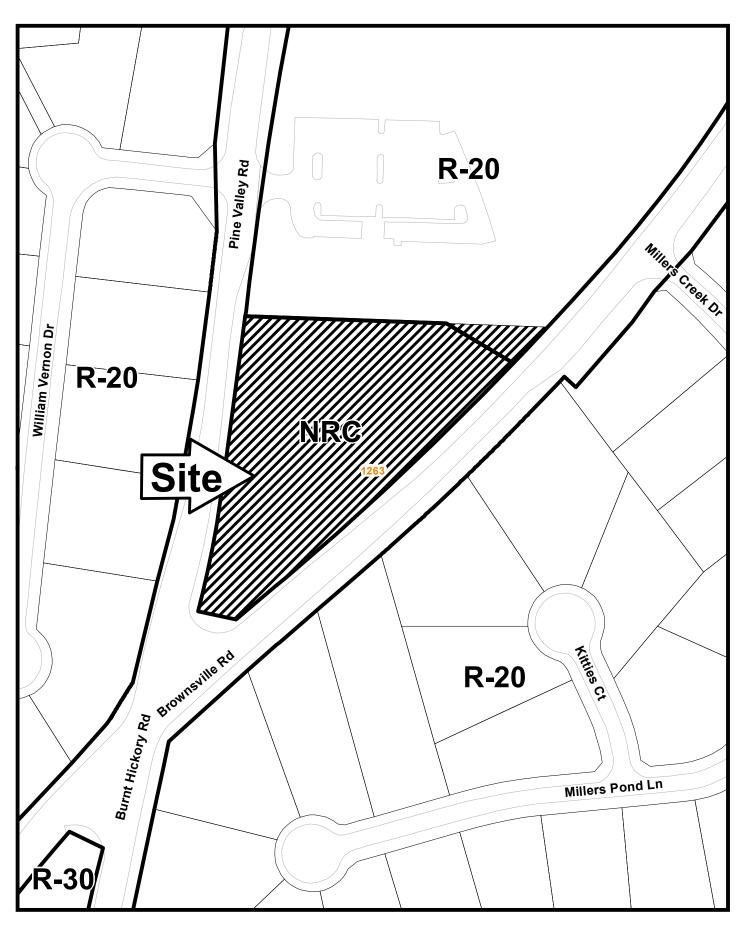
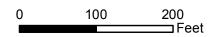


APPLICANT: Boos Development Group, Inc.	PETITION NO:	Z-24
PHONE#: EMAIL: eflynn@boosdevelopment.com		03-01-16
REPRESENTATIVE: John H. Moore	HEARING DATE (BOC):	03-15-16
PHONE#: 770-429-1499 EMAIL: jmoore@mijs.com		NRC, R-20
TITLEHOLDER: Mason Wayne Miller & Mary K. Mil	ler	
	PROPOSED ZONING:	NRC with
PROPERTY LOCATION: Intersection of the northwes	sterly side of	Stipulations
Brownsville Road and the easterly side of Pine Valley Roa	ad. PROPOSED USE:	Retail
ACCESS TO PROPERTY: Brownsville Road and Pine	Valley Road SIZE OF TRACT:	2.01 acres
	DISTRICT:	19
PHYSICAL CHARACTERISTICS TO SITE: Undev	veloped acreage LAND LOT(S):	1263
	PARCEL(S):	1
	TAVEC, DAID V DII	
CONTIGUOUS ZONING/DEVELOPMENT	COMMISSION DISTRICT	: 4
NORTH: R-20/Church SOUTH: R-20/Millers Creek Subdivision EAST: R-20/Millers Creek Subdivision WEST: R-20/Millers Creek Subdivision	Adjacent Future Land Use: North: Very Low Density Residential Neighborhood Activity Center (NAC) Southeast: Very Low Density Residential West: Very Low Density Residential (VL	(VLDR)
OPPOSITION: NO. OPPOSEDPETITION NO:_ PLANNING COMMISSION RECOMMENDATION	SPOKESMAN	
APPROVEDMOTION BY	R-30 R-30 1254 R-30	253
REJECTEDSECONDED	R-20	
BOARD OF COMMISSIONERS DECISION APPROVEDMOTION BY REJECTEDSECONDED HELDCARRIED	R-20 SITE SITE R-20 Mare Pordu	

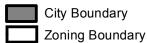
STIPULATIONS:



This map is provided for display and planning purposes only. It is not meant to be a legal description.







APPLICANT: Boos Development Group, Inc.	PETITION NO.: <u>Z-24</u>
PRESENT ZONING: NRC, R-20	PETITION FOR: NRC W/S
* * * * * * * * * * * * * * * * * * * *	***********
ZONING COMMENTS: Staff Member R	Responsible: Jason A. Campbell
Land Use Plan Recommendation: Neighborhoo	od Activity Center
Proposed Number of Buildings: 1 Total	l Square Footage of Development: 8,320
F.A.R.:094 Square Footage/Acre: _4,13	37
Parking Spaces Required: 41 Park	ring Spaces Provided: 42
developing the property for a single retail store. from 8 a.m. until 10 p.m. The building will be rezoned as part of a larger tract that was part of Z	il Commercial (NRC) zoning district for the purpose of The hours of operation will be Sunday through Saturday be traditional/four-sided brick. The subject property was Z-100 of 1996. The property has remained zoned NRC and he subject parcel was planned to be a convenience store.
Cemetery Preservation: No comment.	
* * * * * * * * * * * * * * * * * * * *	* * * * * * * * * * * * * * * * * * * *
FIRE COMMENTS:	

After analyzing the information presented for a Preliminary Review, the Cobb County Fire Marshal's Office is confident that all other items can be addressed during the Plan Review Stage.

APPLICANT: Boos Development Group, Inc.	PETITION NO.:	Z-24
PRESENT ZONING: NRC, R-20	PETITION FOR:	NRC W/S
* * * * * * * * * * * * * * * * * * * *	* * * * * * * * * * * * * *	*****
PLANNING COMMENTS:		
The applicant is requesting a rezoning from NRC to NRC with acre site is located at the intersection of the northwesterly side Pint Valley Road.		
HB-489 Intergovernmental Agreement Zoning Amendment No	otification:	
Is the application site within one half (1/2) mile of a city boundard If yes, has the city of been notified?	rry? □ Yes □ Yes	■ No ■ No / N/A
Comprehensive Plan		
The parcel is within a Neighborhood Activity Center future land. The purpose of the Neighborhood Activity Center (NAC) on eighborhood residents and businesses. Typical land uses for the and grocery stores.	category is to provide	for areas that serv
Specific Area Policy Guidelines:		
There are no specific policy guidelines for this area in the Comp	orehensive Plan.	
Adjacent Future Land Use:		
North: Very Low Density Residential (VLDR) and Neig Southeast: Very Low Density Residential (VLDR) West: Very Low Density Residential (VLDR)	hborhood Activity Cen	ter (NAC)
Master Plan/Corridor Study		
The property is not located within the boundary of a Plan or Cor	ridor Study	
Historic Preservation		
After consulting various county historic resources surveys, historic rench location maps, staff finds that no known significant his application. No further comment. No action by applicant reque	toric resources appear	
<u>Design Guidelines</u>		
Is the parcel in an area with Design Guidelines? Yes If yes, design guidelines area Does the current site plan comply with the design requirements?	■ No	

APPLICANT: Boos Development Group, Inc.	PETITION NO.: Z-24
PRESENT ZONING: NRC, R-20	PETITION FOR: NRC W/S
* * * * * * * * * * * * * * * * * * * *	**********
PLANNING COMMENTS: (Continued)	
Incentive Zones	
Is the property within an Opportunity Zone? ☐ Yes The Opportunity Zone is an incentive that provides \$3,500 jobs are being created. This incentive is available for new o	tax credit per job in eligible areas if two or more
Is the property within an Enterprise Zone? The Enterprise Zone is an incentive that incentives for qualifying businesses locating or expanding investments.	t provides tax abatements and other economic
Is the property eligible for incentives through the Cor Program? The Commercial and Industrial Property Rehabilitation Property ad valorem property taxes for qualifying redevelopment in the commercial and the commercial	■ No ogram is an incentive that provides a reduction in
For more information on incentives, please call the Comm 770.528.2018 or find information online at http://economic.ncm	
Special Districts	
Is this property within the Cumberland Special District #1 (☐ Yes ■ No	hotel/motel fee)?
Is this property within the Cumberland Special District #2 (☐ Yes ■ No	ad valorem tax)?
Is this property within the Six Flags Special Service Distric ☐ Yes ■ No	t?
Is the property within the Dobbins Airfield Safety Zone? ☐ Yes ☐ No If so, which particular safety zone is this property within? ☐ CZ (Clear Zone) ☐ APZ I (Accident Potential ☐ APZ II (Accident Potential Zone II) ☐ Bird / Wildlife Air Strike Hazard (BASH) area	Zone I)

PRESENT ZONING NRC, R-20				PE	ΓΙΤΙΟΝ FOR <u>NR</u>	C with Stips
* * * * * * * * * * * * * * * * * * * *	* * *	* * * * * * * * *	* * :	* * *	* * * * * * * * * * *	* * * * *
WATER COMMENTS: NOTE: Comments ref	lect or	nly what facilities w	ere i	in exi	stence at the time of thi	s review.
Available at Development:	~	Yes			No	
Fire Flow Test Required:	✓	Yes			No	
Size / Location of Existing Water Main(s): 8" I	OI / W	V side of Brownsv	ille l	Rd		
Additional Comments:						
Developer may be required to install/upgrade water mains, based on Review Process.	n fire flo	ow test results or Fire De	epartm	ent Co	ode. This will be resolved in	the Plan
* * * * * * * * * * * * * * * * * * * *	* * *	* * * * * * * * *	* *	* *	* * * * * * * * * * * *	* * * * *
SEWER COMMENTS: NOTE: Comments	reflec	t only what facilitie	s wei	e in o	existence at the time of	this review.
In Drainage Basin:		Yes		✓	No	
At Development:		Yes		✓	No	
Approximate Distance to Nearest Sewer: 4,0	00' E					
Estimated Waste Generation (in G.P.D.): A	D F=	333		F	Peak= 832	
Treatment Plant:		Septic				
Plant Capacity:		Available		Not	Available	
Line Capacity:		Available		Not	Available	
Proiected Plant Availability:		0 - 5 vears		5 - 1	0 vears	10 vears
Drv Sewers Required:		Yes	~	No		
Off-site Easements Required:		Yes*	✓	No	*If off-site easements are r must submit easements to	
Flow Test Required:		Yes	✓	No	review/approval as to form prior to the execution of ea	and stipulations
Letter of Allocation issued:		Yes	~	No	property owners. All eases are the responsibility of th	ment acquisitions
Septic Tank Recommended by this Department	: V	Yes		No		
Subject to Health Department Approval:	✓	Yes		No		
Additional Permit from Health Dept require	ed for	use of septic syst	tem.			

PETITION NO.

Z-024

Boos Development Corp

APPLICANT

Additional Comments:

Developer will be responsible for connecting to the existing County water and sewer systems, installing and/or upgrading all outfalls and water mains, obtaining on and/or offsite easements, dedication of on and/or offsite water and sewer to Cobb County, as may be required. Rezoning does not guarantee water/sewer availability/capacity unless so stated in writing by the Cobb County Water System. Permit issuances subject to continued treatment plant compliance with EPD discharge requirements.

APPLICANT: Boos De	velopment Group, Inc.	PETITION NO.: <u>Z-24</u>
PRESENT ZONING:	NRC, R-20	PETITION FOR: NRC w/ stips
******	********	**********
STORMWATER M	IANAGEMENT COMMENTS	
FLOOD HAZARD:	YES NO POSSIBLY	, NOT VERIFIED
FEMA Designated 10 Flood Damage Preven	weetwater Creek FLOOD 0 year Floodplain Flood. ntion Ordinance DESIGNATED F	FLOOD HAZARD.
	Cobb County Flood Damage Prev m (upstream) (onsite) lake - need	to keep residential buildings out of hazard.
WETLANDS: YES	⊠ NO □ POSSIBLY, NO	T VERIFIED
Location:		
The Owner/Develope Corps of Engineer.	r is responsible for obtaining any	y required wetland permits from the U.S. Army
STREAMBANK BUFFE	ER ZONE: YES NO [POSSIBLY, NOT VERIFIED
undisturbed buffer each Chattahoochee River (Georgia Erosion-Sedia Georgia DNR Variance)	ch side of waterway). Corridor Tributary Area - County	
DOWNSTREAM COND	<u>ITION</u>	
		pments downstream from this site. d the capacity available in the downstream storm
	f concentrated stormwater dischar	rges onto adjacent properties. eive concentrated discharges where none exist
Existing Lake Downst Additional BMP's for	erosion sediment controls will be	required.
		al neighborhood downstream. ed volume of runoff generated by the proposed

APPLICANT: Boos Development G	roup, Inc. PE II	110N NO.: <u>Z-24</u>
PRESENT ZONING: NRC, R-20	PETI	TION FOR: NRC w/ stips
*******	*******	******
STORMWATER MANAGEM	IENT COMMENTS – Continued]
SPECIAL SITE CONDITIONS		
Submit all proposed site improvement		•
	st be addressed by a qualified geotechnic d under the direction of a qualified region of a qualified region.	
Existing facility.	ater Quality requirements of the CWA	A-NPDES-NPS Permit and
Water Quality/Quantity contributio conditions into proposed project.	ons of the existing lake/pond on site mu	ast be continued as baseline
Calculate and provide % impervious Revisit design; reduce pavement are		
INSUFFICIENT INFORMATION		
 No Stormwater controls shown Copy of survey is not current − Add are exposed. No site improvements showing on exposed. 	ditional comments may be forthcoming exhibit.	when current site conditions
ADDITIONAL COMMENTS		

1. This parcel is located just north of the intersections of Pine Valley and Brownsville Roads. The site is almost entirely open with slopes less than 5%. The site drains to the north to the rights-of-way of Pine Valley and Brownsville Roads via the existing roadside drain ditches.

APPLICANT: Boos Development Group, Inc. PETITION NO.: Z-24

PRESENT ZONING: NRC, R-20 PETITION FOR: NRC with Stipulations

TRANSPORTATION COMMENTS

The following comments and recommendations are based on field investigation and office review of the subject rezoning case:

ROADWAY	AVERAGE DAILY TRIPS	ROADWAY CLASSIFICATION	SPEED LIMIT	JURISDICTIONAL CONTROL	MIN. R.O.W. REQUIREMENTS
Brownsville Road	12,900	Arterial	45 mph	Cobb County	100'
Pine Valley Road	6500	Minor Collector	25 mph	Cobb County	60'

Based on 2005 traffic counting data taken by Cobb County DOT for Brownsville Road. Based on 2010 traffic counting data taken by Cobb County DOT for Pine Valley Road.

COMMENTS AND OBSERVATIONS

Brownsville Road is classified as an arterial and according to the available information the existing right-of-way does not meet the minimum requirements for this classification.

Pine Valley Road is classified as a minor collector and according to the available information the existing right-of-way does not meet the minimum requirements for this classification.

RECOMMENDATIONS

Recommend applicant be required to meet all Cobb County Development Standards and Ordinances related to project improvements.

Recommend applicant consider entering into a development agreement pursuant of O.C.G.A. 36-71-13 for dedication of the following system improvements to mitigate traffic concerns: a) donation of right-of-way on the west side of Brownsville Road, a minimum of 50' from the roadway centerline.

Recommend applicant consider entering into a development agreement pursuant of O.C.G.A. 36-71-13 for dedication of the following system improvements to mitigate traffic concerns: a) donation of right-of-way on the east side of Pine Valley Road, a minimum of 30' from the roadway centerline.

Recommend curb, gutter, and sidewalk along the Brownsville Road and Pine Valley Road frontages.

As necessitated by this development, recommend Brownsville Road access include deceleration lane and left turn lane. Recommend design be determined during plan review, subject to Cobb County DOT approval.

Recommend relocating the driveway on Pine Valley a minimum of 250 feet from the intersection of Brownsville Road for full access. If this cannot be achieved, the access will be restricted to right-in/right-out only.

STAFF RECOMMENDATIONS

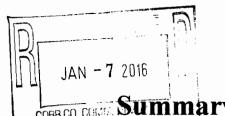
Z-24 BOOS DEVELOPMENT GROUP, INC.

- A. It is Staff's opinion that the applicant's rezoning proposal may permit a use that is suitable in view of the use and development of adjacent and nearby properties. Nearby properties are zoned for institutional (church), and single-family uses.
- B. It is Staff's opinion that the applicant's rezoning proposal will not have an adverse affect on the usability of adjacent or nearby property. The proposed use will be less intense than the uses planned in 1996 when the property was rezoned to NRC.
- C. It is Staff's opinion that the applicant's rezoning proposal will not result in a use which would cause an excessive or burdensome use of existing streets, transportation facilities, utilities, or schools. This opinion can be supported by the departmental comments contained in this analysis.
- D. It is Staff's opinion that the applicant's rezoning proposal is in conformity with the policy and intent of the *Cobb County Comprehensive Plan*, which delineates this property as being in the Neighborhood Activity Center land use category for uses that serve neighborhood residents and businesses. The property to the north is used and developed as a place of worship and the subject property was rezoned in 1996 to NRC, with an anticipated convenience store. The NRC property was never developed and the applicant is requesting NRC with stipulations in order to utilize the property under the NRC zoning and NAC land use category. The NRC zoning district is compatible with the NAC land use category and the proposed use is permitted under NRC.
- E. It is Staff's opinion that there are existing and changing conditions affecting the use and development of the property which give supporting grounds for approving the applicant's rezoning proposal. The property has been zoned NRC since 1996. The proposed use at that time was never developed and the property has not ever been rezoned back to residential. The requested zoning and land use are compatible. With limited hours of operation, the proposed retail store will be less intense than a convenience store that is open 24 hours seven days per week.

Based on the above analysis, Staff recommends **APPROVAL** subject to the following conditions:

- 1. Site plan received by the Zoning Division on January 7, 2016, with the District Commissioner approving minor modifications;
- 2. Fire Department comments and recommendations;
- 3. Water and Sewer Division comments and recommendations:
- 4. Stormwater Management Division comments and recommendations;
- 5. Department of Transportation comments and recommendations;
- 6. Owner/developer to enter into a Development Agreement pursuant to O.C.G.A. §36-71-13 for dedication of system improvements to mitigate traffic concerns; and
- 7. Building architecture to be approved by the District Commissioner.

The recommendations made by the Planning and Zoning Staff are only the opinions of the Planning and Zoning Staff and are by no means the final decision. The Cobb County Board of Commissioners makes the final decisions on all Rezoning and Land Use Permits at an advertised public hearing.



Application No. z- 24

(2016)

Hearing Dates: 03/01/2016

03/01/2016 03/15/2016

COBB CO. COMM. Summary of Intent for Rezoning

	dential Rezoning Information (attach additional information if needed	
a)	Proposed unit square-footage(s): Not Applicable	
b)	Proposed building architecture:	
c)	Proposed selling prices(s):	
d)	List all requested variances:	
Non -	residential Rezoning Information (attach additional information if ne	and ad)
a)	Proposed use(s): Retail	
b)	Proposed building architecture: Traditional/Four-sid	led brick
<u>c)</u>	Proposed hours/days of operation: Sunday - Saturday;	
	8:00 a.m 10:00 p	p.m
d)	List all requested variances: None known at this	time
3. Otl	ther Pertinent Information (List or attach additional information if n	eeded)
113		
	-	
. Is an	ny of the property included on the proposed site plan owned by the L	ocal, State, or Federal Gover
	ny of the property included on the proposed site plan owned by the Lase list all Right-of-Ways, Government owned lots, County owned pa	
(Plea	ase list all Right-of-Ways, Government owned lots, County owned pa	

^{*}Applicant specifically reserves the right to amend any information set forth in this Summary of Intent for Rezoning, or any other part of the Application for Rezoning, at any time during the rezoning process.

ATTACHMENT TO APPLICATION FOR REZONING

IMPACT ANALYSIS STATEMENT

Application No.: Hearing Dates: Z-24 (2016) March 1, 2016 March 15, 2016

COBB CO. COMM. DEV. AGENCY ZONING DIVISION Applicant:

Boos Development Group, Inc.

Titleholders:

Mason Wayne Miller and Mary K. Miller

Analysis of impact of the proposed rezoning with respect to the following:

- (a) The property which is the subject of the Application for Rezoning is a 2.01 acre tract located at the intersection of the northwesterly side of Brownsville Road and the easterly side of Pine Valley Road, Land Lot 1263, 19th District, 2nd Section, Cobb County, Georgia (hereinafter the "Property" or the "Subject Property"). The Subject Property is currently zoned Neighborhood Retail Commercial ("NRC"), and was included in the rezoning of a larger tract for residential and retail use (Z-100 (1996)). The Property has been zoned to the NRC category since 1996 but has remained undeveloped. Applicant now proposes to construct a single retail store on the Property, and rezoning same to the NRC category to revise stipulations and conditions previously approved is necessary. Even though the Subject Property is surrounded by residentially zoned properties, its triangular shape and frontage on two major area roads, Brownsville Road and Pine Valley Road, make it difficult for any use other than retail or commercial development. Also, the Property is located only a few hundred feet from the Cobb/Douglas County line. The modification of the existing NRC zoning, and the stipulations applicable to development, would allow a use suitable for the Property without adversely impacting the uses and development of adjacent and nearby properties.
- (b) This zoning proposal will have no adverse effect on the existing use or usability of adjacent or nearby property. The proposed development will have required fencing and buffering along its boundaries which will minimize any impact and effect; if any, upon adjacent residentially zoned properties. The revised and additional stipulations to be proposed by Applicant will allow for greater protection to residentially zoned properties; and, therefore, lessen any impact. Therefore, the requested rezoning will have a minimal, if any, impact on surrounding properties.
- (c) The Property as zoned does not have a reasonable economic use. Approval of the requested rezoning will allow for development to a more reasonable economic use of the Subject Property.
- (d) This zoning proposal will not cause excessive or burdensome use of existing streets, transportation facilities, utilities, or schools.

- (e) The zoning proposal is in conformity with the Land Use Map of Cobb County, Georgia.
- (f) The Subject Property was rezoned by the Board of Commissioners in 1996 to its existing NRC classification. To allow for rezoning and development as proposed in the present Application for Rezoning would allow for development to a more reasonable and economic retail use. The proposal would not provide a more quality development, but also would allow for buffering and stipulations favorable to surrounding residents.