# DECEMBER 15, 2015 ZONING HEARING "OTHER BUSINESS" COMMISSION DISTRICT 1

#### **ITEM # 60**

To consider granting a Special Exception for a reduction of public road frontage as recommended by the Board of Zoning Appeals from their November 11, 2015 Variance Hearing regarding Variance Application:

V-136 Michael and Loriann Thibodeaux

#### **BACKGROUND**

In accordance with a Zoning Ordinance Amendment adopted by the Board of Commissioners on July 28, 2015, Section 134-94(a)(5), the Board of Commissioners shall consider granting a Special Exception for reduction of road frontage, after approval by the Board of Zoning Appeals. The Variance Analysis is attached for review. The Board of Zoning Appeals considered this appeal at the November 11, 2015 Variance Hearing and recommended approval of the Special Exception.

#### **FUNDING**

N/A

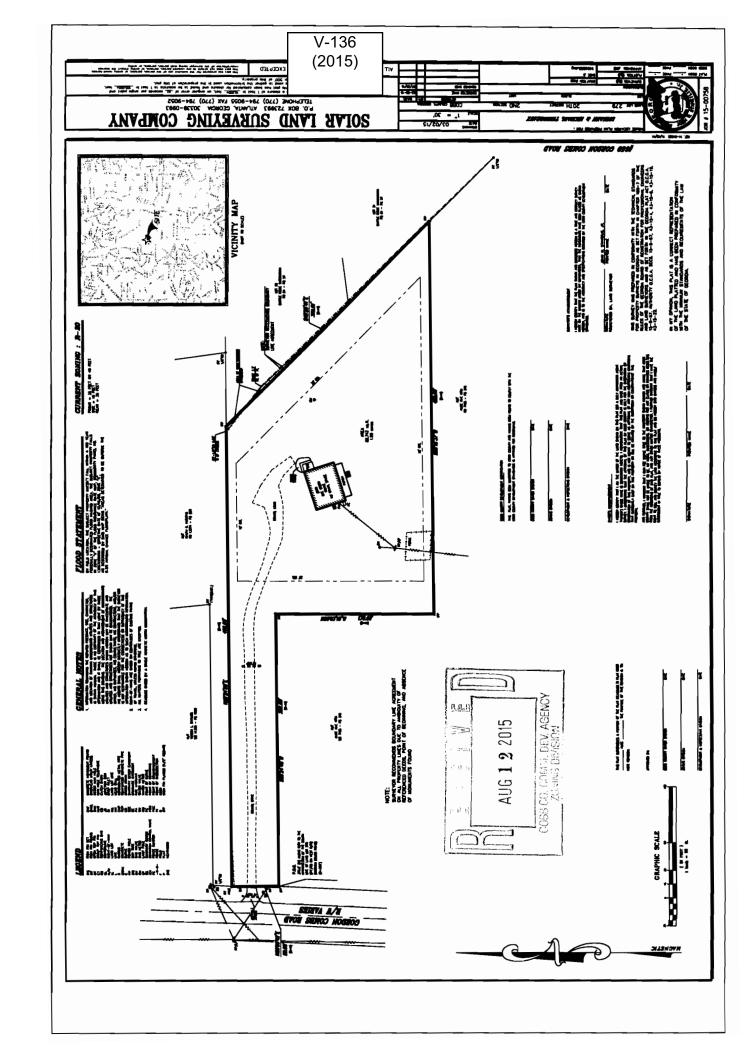
### **RECOMMENDATION**

The Board of Commissioners consider granting a Special Exception for reduction of road frontage as recommended by the Board of Zoning Appeals for Variance case:

V-136 Michael and Loriann Thibodeaux

### **ATTACHMENTS**

Variance analysis



APPLICANT:	Michael and Loriann Thibodeaux	PETITION No.:	V-136			
PHONE:	678-986-1213	DATE OF HEARING:	10-01-2015			
REPRESENTA	Michael and Loriann Thibodeaux	PRESENT ZONING:	R-20			
PHONE:	678-986-1213	LAND LOT(S):	279			
TITLEHOLDE	Michael E. Thibodeaux and Loriann Thibodeaux	DISTRICT:	20			
PROPERTY LO	On the east side of Gord	on SIZE OF TRACT:	1.9 acres			
Combs Road, north of Burnt Hickory Road		COMMISSION DISTRICT:	COMMISSION DISTRICT: 1			
(650 Gordon Cor	nbs Road).					
TYPE OF VARIANCE: 1) Waive the lot frontage from the required 75 feet to 50 feet; 2) waive the minimum lot						
width at the front	setback line from the required 75 feet to	to 50 feet; and 3) waive the front se	tback from the required 40			
feet to 35 feet.						
OPPOSITION: No. OPPOSED PETITION No SPOKESMAN						
<b>BOARD OF AP</b>	PEALS DECISION					
APPROVED _	MOTION BY	R-30				
REJECTED SECONDED						
HELD CA	ARRIED :	R-20 SITE Caisson				

APPLICANT: Michael and Loriann Thibodeaux PETITION No.: V-136

\*

#### **COMMENTS**

**TRAFFIC:** This request will not have an adverse impact on the transportation network.

**DEVELOPMENT & INSPECTIONS:** No comment.

**SITE PLAN REVIEW:** If this variance request is approved, a subdivision plat revision must be recorded prior to the issuance of the certificate of occupancy showing all improvements on the lot and referencing the variance case in the standard plat revision note. The surveyor must submit the plat to the Site Plan Review Section, Community Development Agency for review and approval prior to recording. Call 770-528-2147.

**STORMWATER MANAGEMENT:** No adverse stormwater management impacts anticipated.

**HISTORIC PRESERVATION:** After examining Civil War trench maps, Cobb County historic property surveys, county maps and various other resources, staff has no comment regarding the impact or treatment of historic and/or archaeological resources.

**DESIGN GUIDELINES:** No comment.

**CEMETERY PRESERVATION:** No comment.

WATER: No conflict.

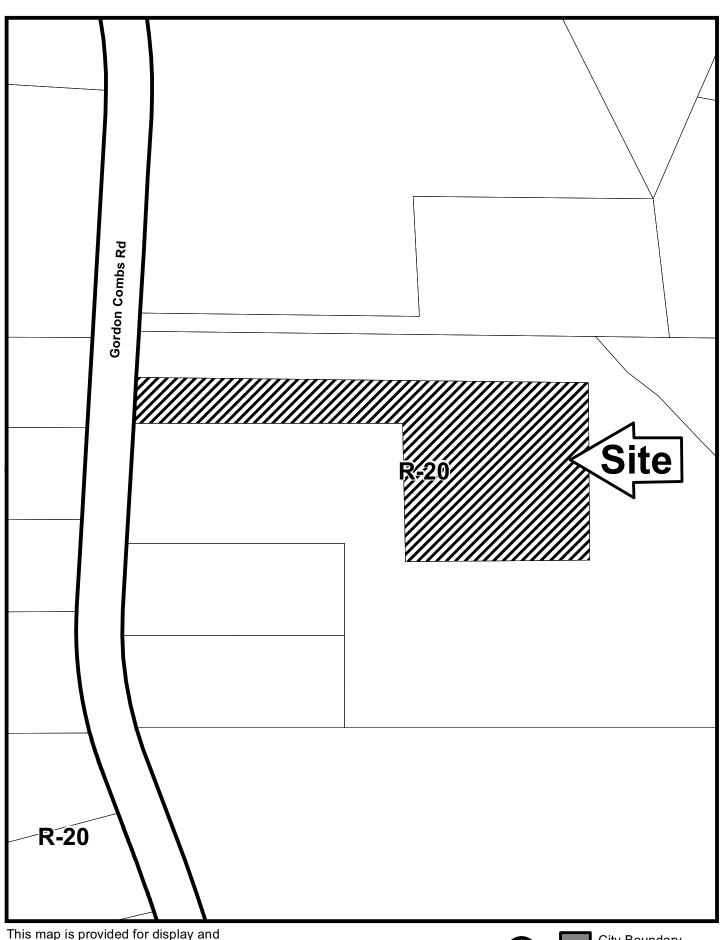
**SEWER:** No conflict. If applicant is interested in connecting property to sewer, they should be aware that the nearest sewer is in an area with special fees.

APPLICANT:	Michael and Loriann Thibodeaux	PETITION No.:	V-136
		•	

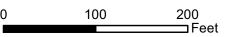
\*

**FIRE DEPARTMENT:** 1. Driveway must have a minimum 12'driving surface width with minimum 25' inside turning radius.

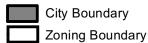
- 2. Fully developed landscaping shall be at least 7'0" from center of drive (14'clear width) and 13'6" vertical clearance. (Indicate on plan minimum setbacks).
- 3. Maximum grade shall not exceed 18%.
- 4. Driveway must extend within 150' of the most remote portion of the structure.
- 5. Driveway is limited to 1000' maximum from roadway unless an approved turn-around is provided. (See note below.)
- 6. Driveway must support 25 Tons (50,000 lbs.)
- 7. Provide emergency access to all gates securing Fire Dept. access with a minimum 12'-0" clear width
- 8. Hydrant within 500' of remote structure, minimum 6" main\* (Required Flow: 1000 gpm @ 20 psi)
- 9. Fire Flow Test from closest existing hydrant\* (Required Flow: 1000 gpm @ 20 psi)



This map is provided for display and planning purposes only. It is not meant to be a legal description.







## Application for Variance **Cobb County**

ZONING DIVISION	(type or print clearly)	Hearing Date: 10-1-15
Applicant Michael & Longan Thibo	Phone # 678-986-16	2/3 E-mail Lthibodeaux @ acornhomeandgarden, com
Lomann Thibodeaux		acornhomeandgarden, com
Michael Thibodeaux	Address 1075 Gord	on Combs RJ. Manather 30064
(representative's name, printed)	(str	eet, city, state and zip code)
Myohon Thinker	Phone # 678-986-1	2/3E-mail Lthibodeaux @
(representative's signature)	SUN HOPKI	you acomhomeandgarden, com
My commission expires: $2016 3016$	TAR	Notary Public
	B. PUBLY	Notary Public
Titleholder Mychael & Lorian Thibodea	<u>~</u> Phone # <u>678 /4866</u> €	Y. E-mail Lthibodeaux@
Signature Jouann Thebookeau	Address HOORG	Gordon Cants Rd Markth 3006
(attach additional signatures, if need	ea) (SUP	ted sealed and delivered in presence of:
My commission expires: DK 18, 2010	318	The stated and derivered in presence of.
	P. PUBL	Notary Public
Present Zoning of Property R-20		
Location 650 Gooden (street	embs Rd	ation ata)
Land Lot(s) 279	_District 20th 21 Sec	<u>Tion</u> Size of Tract <u>1-90</u> Acre(s)
Please select the extraordinary and excondition(s) must be peculiar to the piece		ne piece of property in question. The
Size of Property Shape of Property	ropertyTopograph	ny of PropertyOther
determine that applying the terms of the hardship. Please state what hardship wo applying for Backyard Chickens pursuant Current home is not habitable	Zoning Ordinance without to uld be created by following to Sec. 134-94(4), then leaved and renovation code. Current re	quidelines cannot be met
List type of variance requested: Requested: Requested: Result Shared a personal residence. Lot 2	drive way, Los 1	to be held for future
Setback from Marine Revised: March 5, 2013		Fort (Sec Email dated 8/20/K).