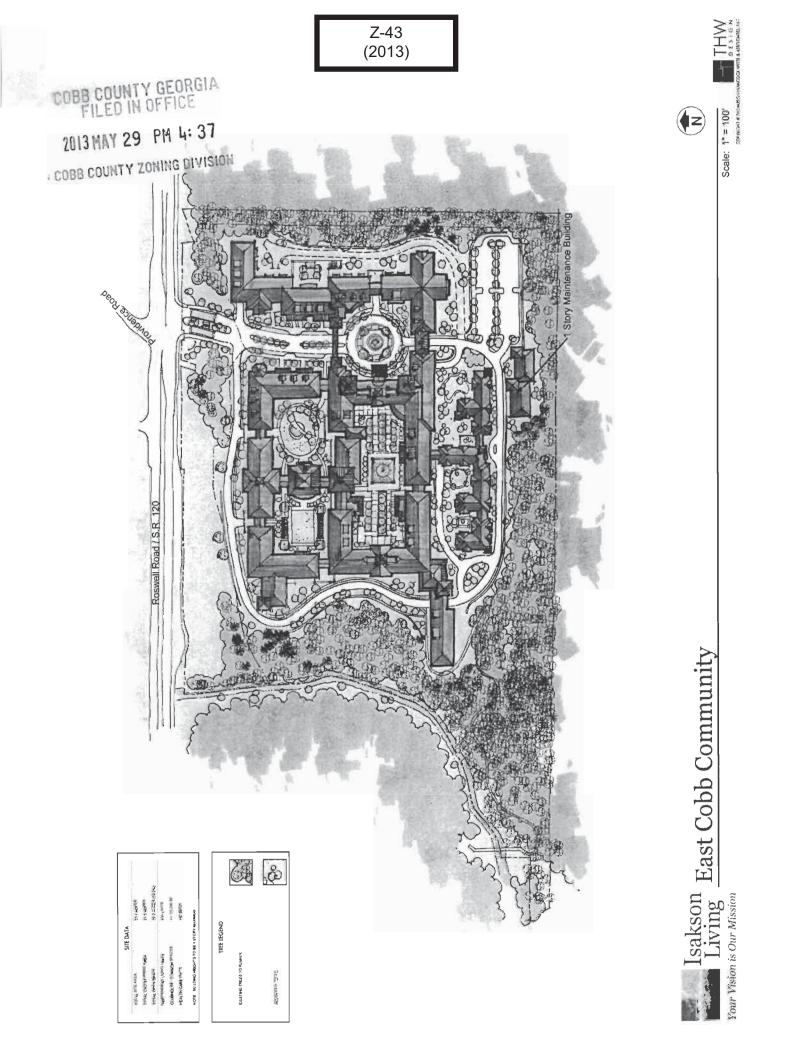
PRELIMINARY ZONING ANALYSIS

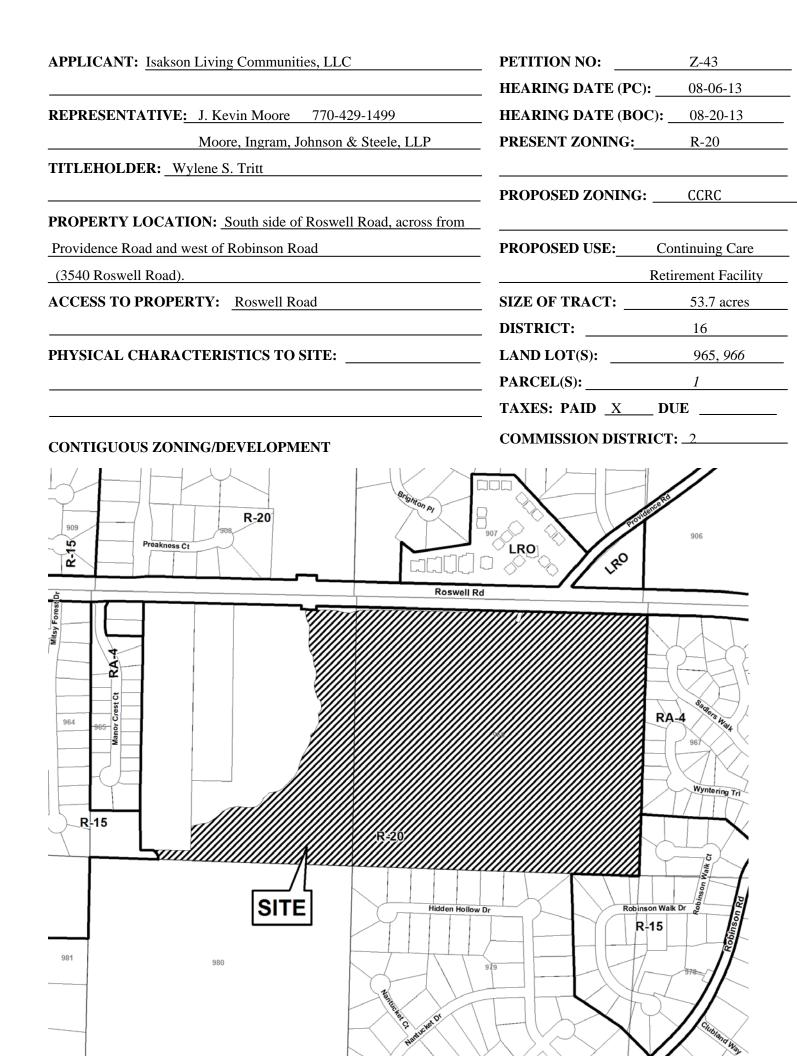
Planning Commission Hearing Date: August 6, 2013 Board of Commissioners Hearing Date: August 20, 2013

Due Date: July 5, 2013

Date Distributed/Mailed Out: June 18, 2013

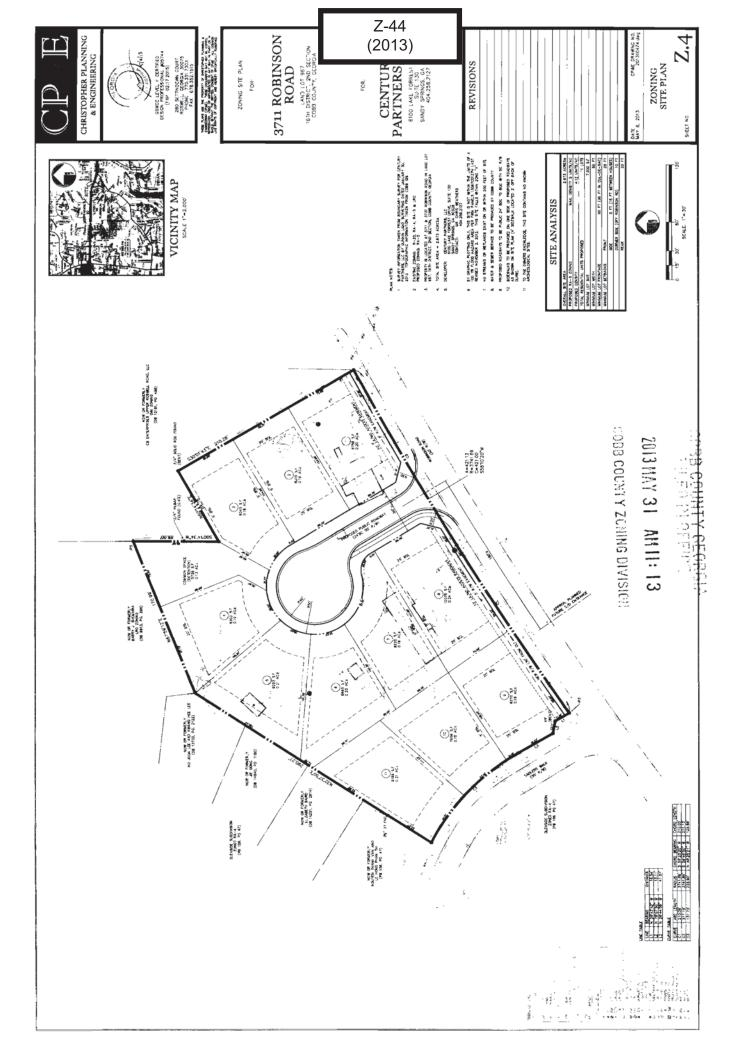


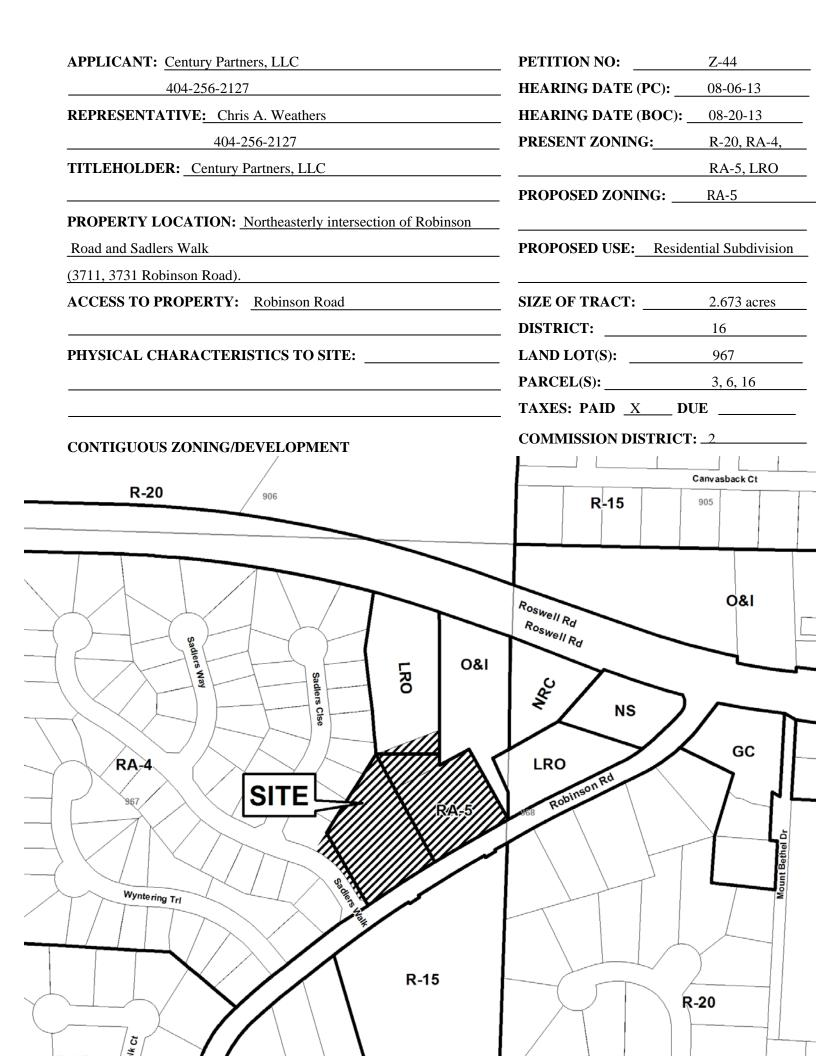




Resid	ential Rezoning Information (attach additional information if needed)
a)	Proposed unit square-footage(s): See detailed information provided by
b)	Proposed building architecture: Applicant and submitted as part of the
c)	Proposed selling prices(s): Application for Rezoning.
d)	List all requested variances:
Non-r	esidential Rezoning Information (attach additional information if needed)
a)	Proposed use(s): Not Applicable
b)	Proposed building architecture:
c)	Proposed hours/days of operation:
d)	List all requested variances:
. Oth	er Pertinent Information (List or attach additional information if needed)
See	e detailed information provided by Applicant and submitted as part of
Арр	lication for Rezoning.
Is an	y of the property included on the proposed site plan owned by the Local, State, or Federal Governmer
	e list all Right-of-Ways, Government owned lots, County owned parcels and/or remnants, etc., and at

*Applicant specifically reserves the right to amend any information set forth in the Summary of Intent, the detailed information, and any portion of the Application for Rezoning at any time during the rezoning process.



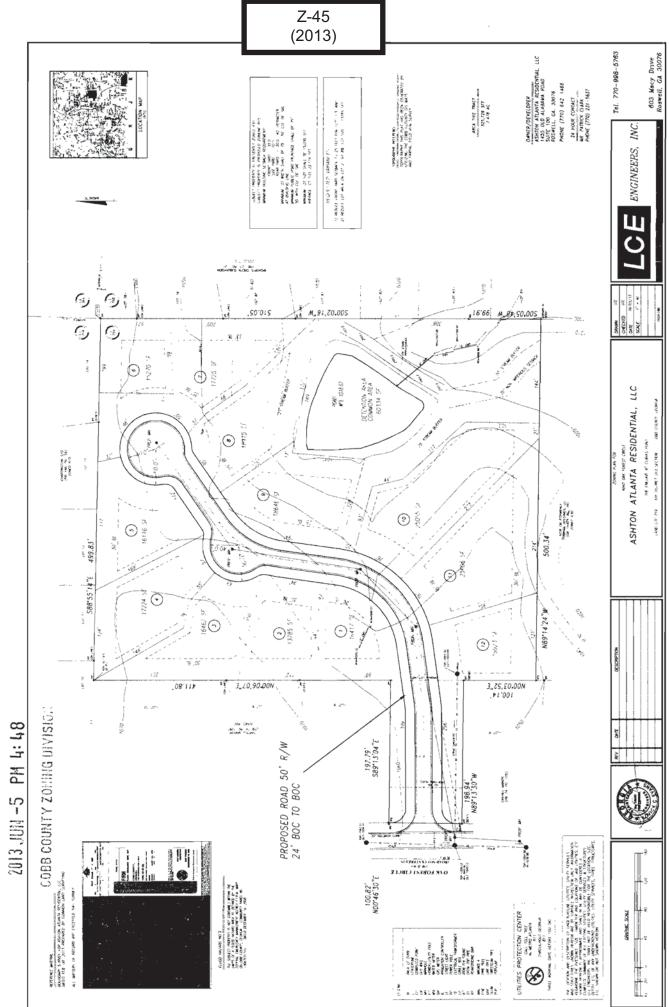


Application No. <u>2-44</u>

Summary of Intent for Rezoning

Part 1. 1	Reside	ential Rezoning Information (attach additional information if needed)	•	
:	a)	Proposed unit square-footage(s): <u>Manimum 2,800 SF</u>	_	
	b)	Proposed building architecture: Traditional	_	
	c)	Proposed selling prices(s): \$ 500's to \$ 700's		
	d)	List all requested variances: <u>Request to be zoned to the site plan</u>	-	
			-	
art 2. 1	Non-re	esidential Rezoning Information (attach additional information if needed)		
	a)	Proposed use(s):	-	
	b)	Proposed building architecture:	-	
	c)	Proposed hours/days of operation:	2013 HAY	
	d)	List all requested variances:	IE AW	1.50 22
			AM	
		Proposed hours/days of operation:	11:13	OFFICE
Part 3	3. Oth	er Pertinent Information (List or attach additional information if needed)	•	
	n/	6	_	
			_	
			_	
Part 4.	Is an	y of the property included on the proposed site plan owned by the Local, State, or Federal Gov	ernm	ent?
		e list all Right-of-Ways, Government owned lots, County owned parcels and/or remnants, etc.		
		learly showing where these properties are located).		

n/4



COBS COUNTY GEORGY . FILED IN OFFICE

APPLICANT: R. David and M. Kay Clark

678-342-2452

REPRESENTATIVE: Patrick Clark

770-231-5637

TITLEHOLDER: R. David Clark and M. Kay Clark

PROPERTY LOCATION: East side of Oak Forest Circle, northeast

of the terminus of Oak Forest Drive, east of Johnson Ferry Road

(4040 Oak Forest Circle).

ACCESS TO PROPERTY: Oak Forest Circle

PHYSICAL CHARACTERISTICS TO SITE:

CONTIGUOUS ZONING/DEVELOPMENT

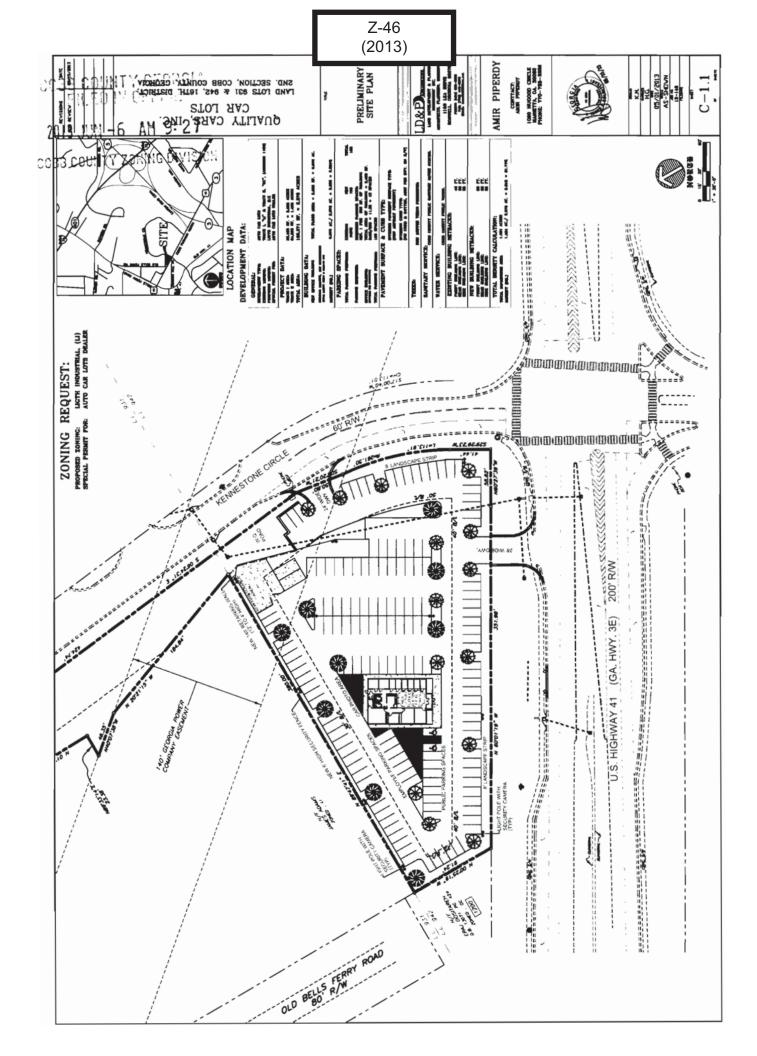
PETITION NO:	Z-45
HEARING DATE (PC):	08-06-13
HEARING DATE (BOC): _	08-20-13
PRESENT ZONING:	R-30
PROPOSED ZONING:	R-15
PROPOSED USE: Resider	ntial Subdivision
SIZE OF TRACT:	7.478 acres
DISTRICT:	16
LAND LOT(S):	759
PARCEL(S):	42
TAXES: PAID X DU	

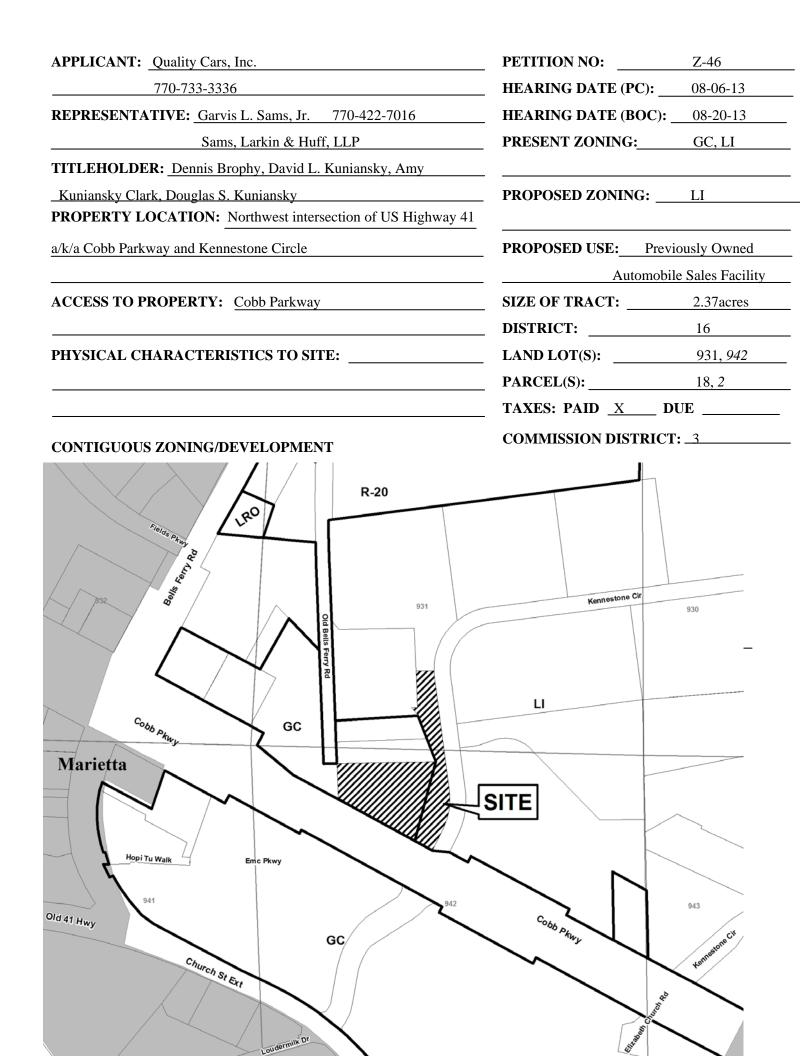
COMMISSION DISTRICT: _2___

Wellington Ln Spruce bough Dr R-20 Charrwood Ct 753 75 Way wood Charrwood Trce SITE Kenwyck Ct 5 R-15 Green Bishops Kessler Ridge Dr R-20 Reforest Dr ୍ଷ orestCit R-30 758 Johnson Ferry Rd Greenridge Dr Wandering Rose L Johnson Ferry Rd R-12 ake Rd

		COBB COUNTY GEORGIA	Ар	plication No.	7-45
	(ZOIS JUN 5 PM 4: 48 Summary of OBB COUNTY ZONING DIVISIC:	Intent for Re	zoning	Aug. 2013
Part 1.	Resid	ential Rezoning Information (attach add	tional information if needed)	
	a)	Proposed unit square-footage(s):	3000 - 3800		
	b)	Proposed building architecture:	NOOD FRAME	MASONARY.	
	c)	Proposed selling prices(s):	0 K - 700K +		
	d)	List all requested variances:			
		REALLE FRONT	REIT BACK TO	25' on cors 1,	8,9.
		REQUER LOF S	TE ON LOF Z	13y 8%. 70 13	785 SF
Part 2.	Non-1	esidential Rezoning Information (attach	additional information if ne	eded)	
	a)	_			
	b)	Proposed building architecture:			
	c)	Proposed hours/days of operation:			
		_			
	d)	List all requested variances:			
		-			
Part.	3. Oti	er Pertinent Information (List or attach	additional information if ne	eded)	
Part 4	. Is ar	y of the property included on the propos			rnment?
		se list all Right-of-Ways, Government or			
		learly showing where these properties a	-		

. •



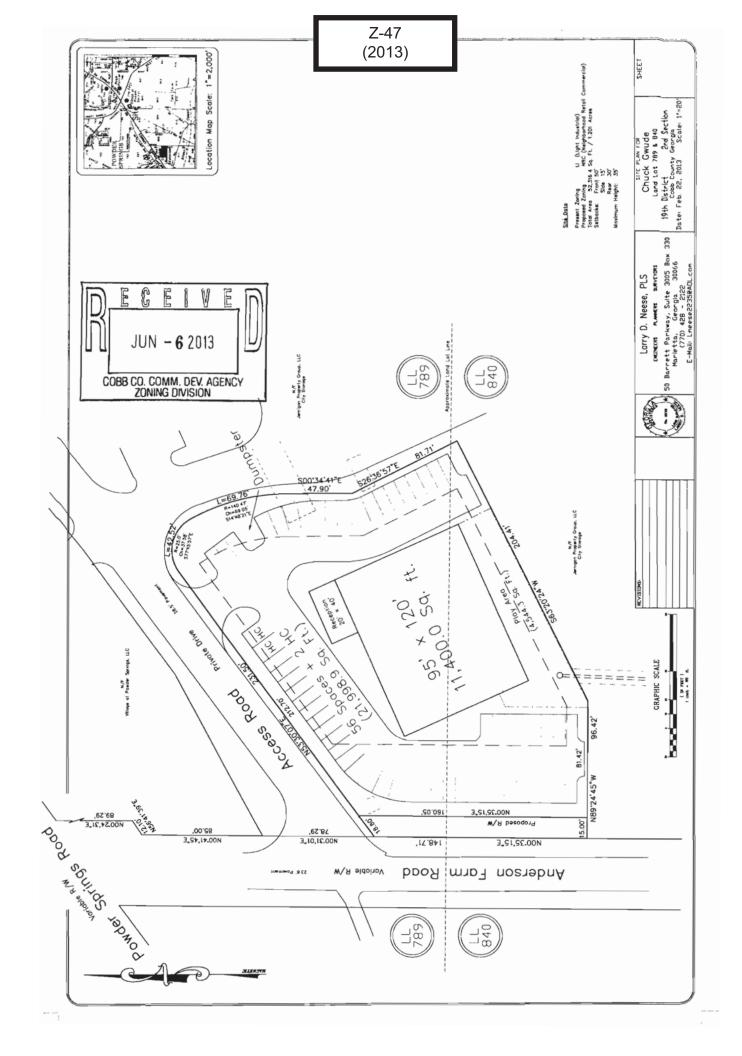


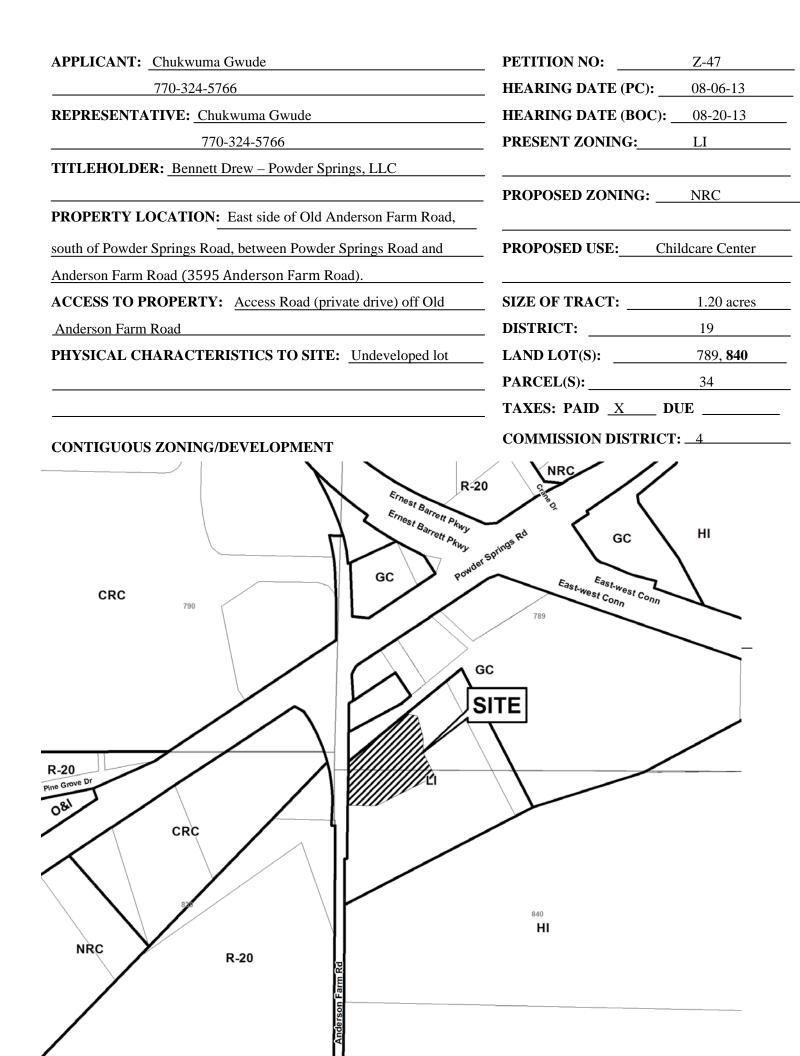
Application No. <u>2-46</u> Aug. 2013

Summary of Intent for Rezoning*

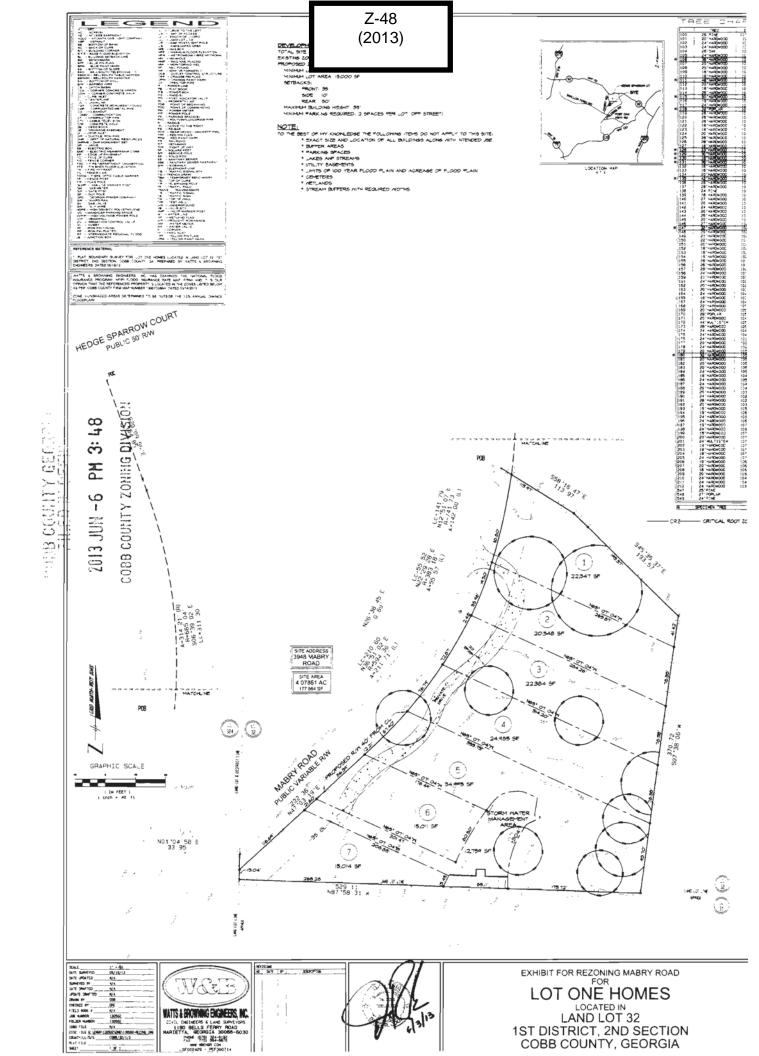
0)	ential Rezoning Information (attach additional information if needed)	1.
a)	ential Rezoning Information (attach additional information if needed) Image: Comparison of the end of the en	
b)	Proposed building architecture:	1
c)	Proposed selling prices(s):	
d)	List all requested variances:	6 AM 9: 27
	esidential Rezoning Information (attach additional information if needed)	
a)	Proposed use(s): Previously owned car sales facility	
b)	Proposed building architecture: In substantial compliance to the architectural rendering	ngs/
elev	tions being filed contemporaneously herewith (building will be approximately 3,200	
c)	Proposed hours/days of operation: 9:00 am - 7:00 pm Sunday - Saturday	
d)	List all requested variances: None at this time.	
	ner Pertinent Information (List or attach additional information if needed)	
art 3. Ot		
	subject property is located in an area under Cobb County's Future Land Use Map	-
The	subject property is located in an area under Cobb County's Future Land Use Map ch is denominated as Industrial Compatible which contemplates the use proposed.	
<u>The</u> wh art 4. Is an (Plea		

provided therein at any time during the rezoning process.





D E C JUN	EIVE -6 2013 Application No.	2-47
COBB CO. CO ZONIN	Summary of Intent for Rezoning	ng.2013
Part 1.	Residential Rezoning Information (attach additional information if needed) a) Proposed unit square-footage(s): b) Proposed building architecture: b) Proposed selling prices(s): c) Proposed selling prices(s): d) List all requested variances:	
Part 2.	Non-residential Rezoning Information (attach additional information if needed) a) Proposed use(s): b) Proposed building architecture:	
	c) Proposed hours/days of operation: <u>6.00 AM - 6.30 PM</u> d) List all requested variances:	
	3. Other Pertinent Information (List or attach additional information if needed) The proposed building will in future Serve as Church of Bod while provid Childcare to majority of worshifters. 4. Is any of the property included on the proposed site plan owned by the Local, State, or Federal Gover (Please list all Right-of-Ways, Government owned lots, County owned parcels and/or remnants, etc., of plat clearly showing where these properties are located).	



APPLICANT: Lot One Homes, Inc.

404-250-6502

REPRESENTATIVE: J. Kevin Moore 770-429-1499

Moore, Ingram, Johnson & Steele, LLP

TITLEHOLDER: Sam R. Hubbard, Jr.

PROPERTY LOCATION: <u>Southeasterly side of Mabry Road, north</u>

of Huntridge Drive and south of Hedge Sparrow Court

(3948 Mabry Road).

ACCESS TO PROPERTY: Mabry Road

PHYSICAL CHARACTERISTICS TO SITE:

PETITION NO:	Z-48
HEARING DATE (PC):	08-06-13
HEARING DATE (BOC): _	08-20-13
PRESENT ZONING:	R-30
PROPOSED ZONING:	R-15

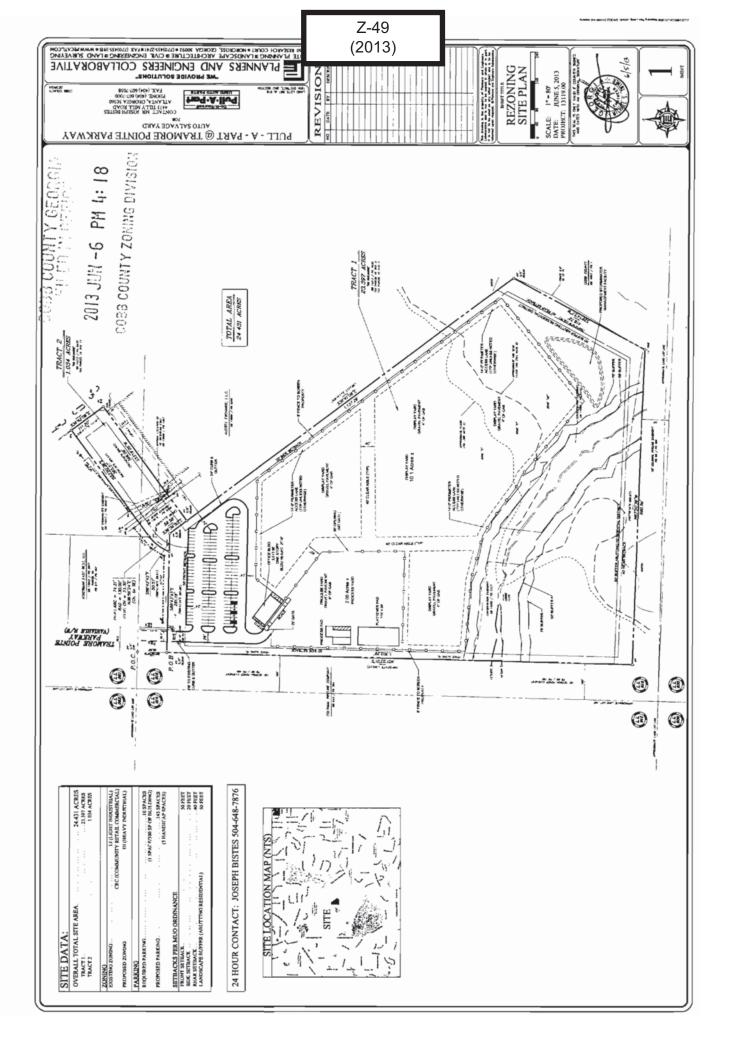
PROPOSED USE:	Single-Family	
	Residential	
SIZE OF TRACT:	4.078 acres	
DISTRICT:	1	
LAND LOT(S):	32	
PARCEL(S):	1	
TAXES: PAID X	DUE	

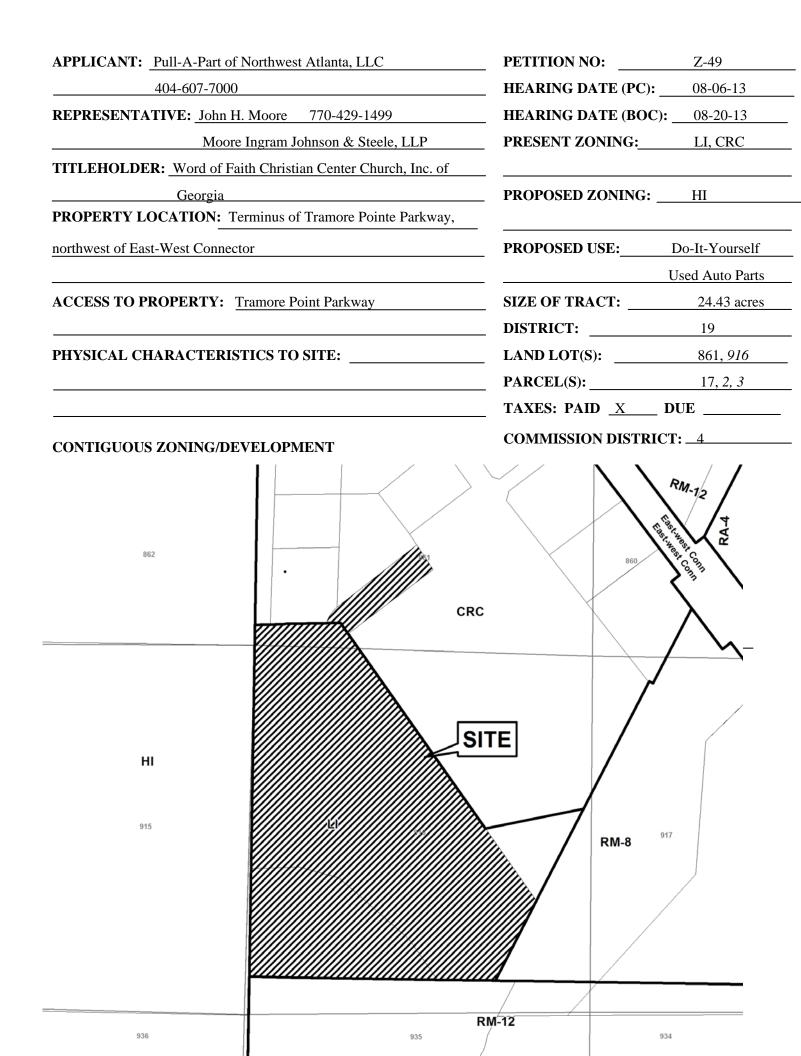
CONTIGUOUS ZONING/DEVELOPMENT



a) b) c) d)	ential Rezoning Information (attach a Proposed unit square-footage(s): _ Proposed building architecture: _ Proposed selling prices(s): List all requested variances:	Minimum 2,500 square feet Traditional - Brick, Stone, Stacked Sto Cedar Shake, or combinati \$500s	one, ons
Non-I	residential Rezoning Information (atta Proposed use(s): Not	ch additional information if needed) Applicable	
b)	Proposed building architecture:		
c) d)	Proposed hours/days of operation: List all requested variances:		
. Otl	ner Pertinent Information (List or atta	ch additional information if needed)	

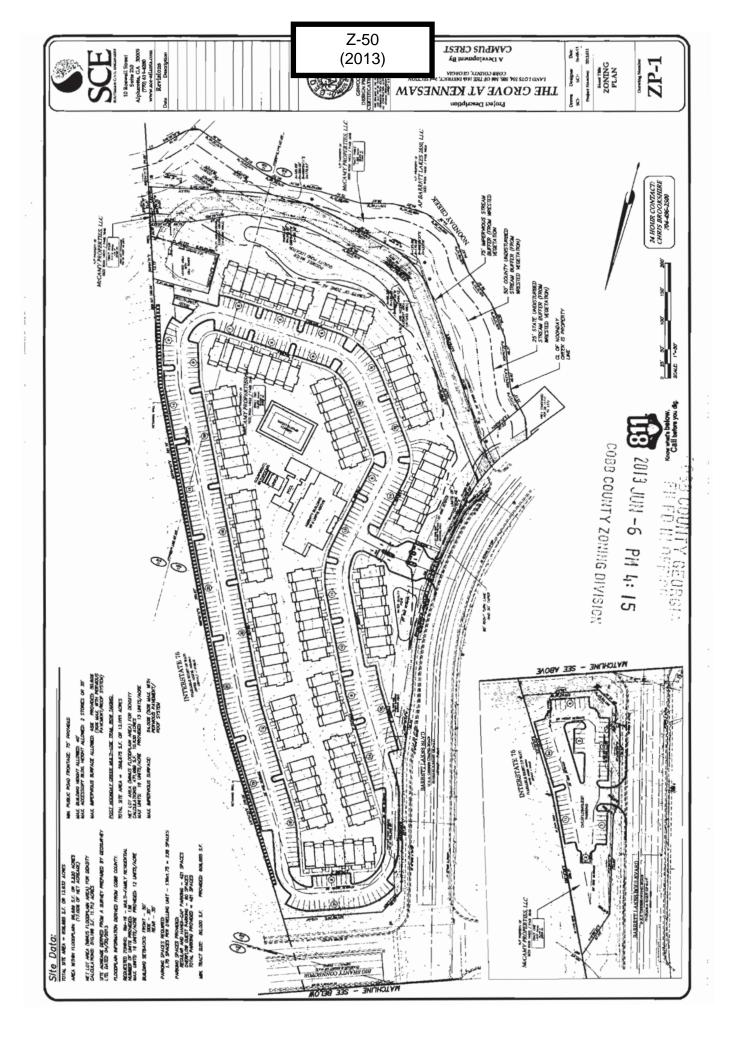
*Applicant specifically reserves the right to amend any information set forth within the Summary of Intent, or any other part of the Application for Rezoning, at any time during the rezoning process.

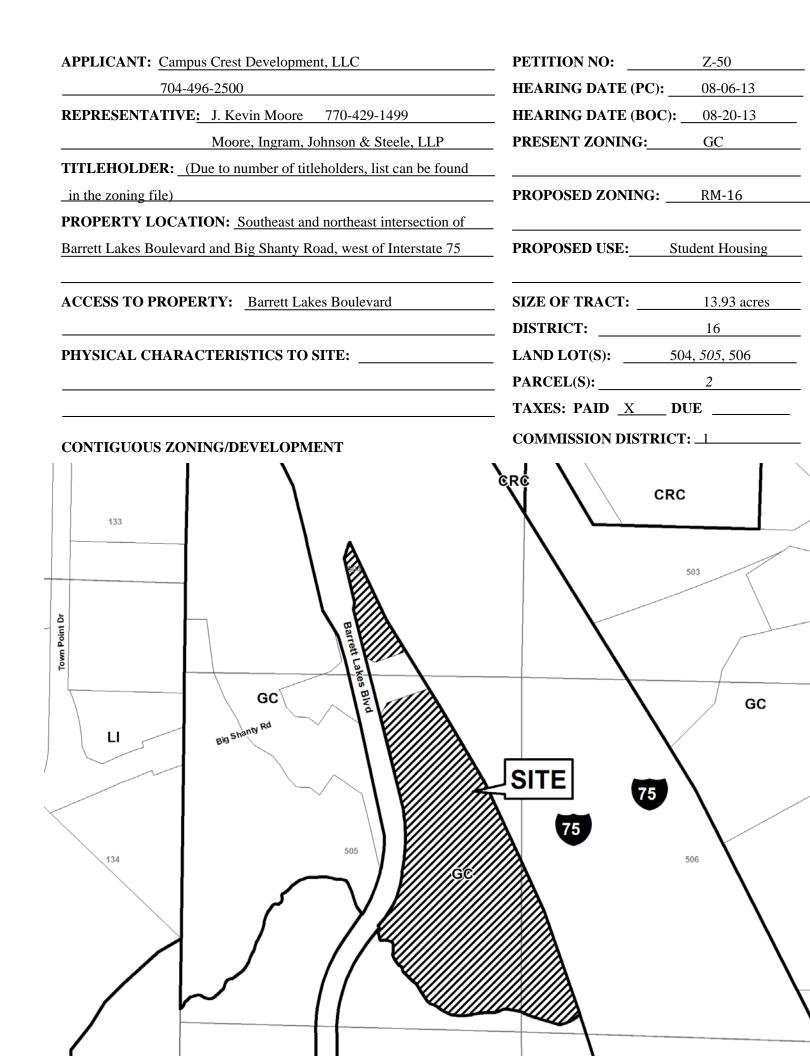




00	TES COUNTY SEORGIA	Application No. <u>z- 4</u> Ang.
21	13.110 -6_PM 4: 17	Ang.
COB	B COUNTY ZONING DIVISION	Intent for Rezoning
	ential Rezoning Information (attach add	
a)	Proposed unit square-footage(s):	
b)	Proposed bunding architecture:	
c) d)		
d)		
•••••		
	esidential Rezoning Information (attach	
a)	Proposed use(s): Do-It-Yours	self Used Auto Parts Facility
b)	Proposed building architecture:	Traditional
c)	Proposed hours/days of operation:	8:00 a.m 6:00 p.m.
	-	Monday - Sunday
d)	List all requested variances:	None known at this time.
3. Oth	er Pertinent Information (List or attacl	h additional information if needed)
	y of the property included on the propo	osed site plan owned by the Local, State, or Federal Government owned lots, County owned parcels and/or remnants, etc., and atta

*Applicant specifically reserves the right to amend any information set forth in the Summary of Intent, or any part of the Application for Rezoning, at any time during the rezoning process.





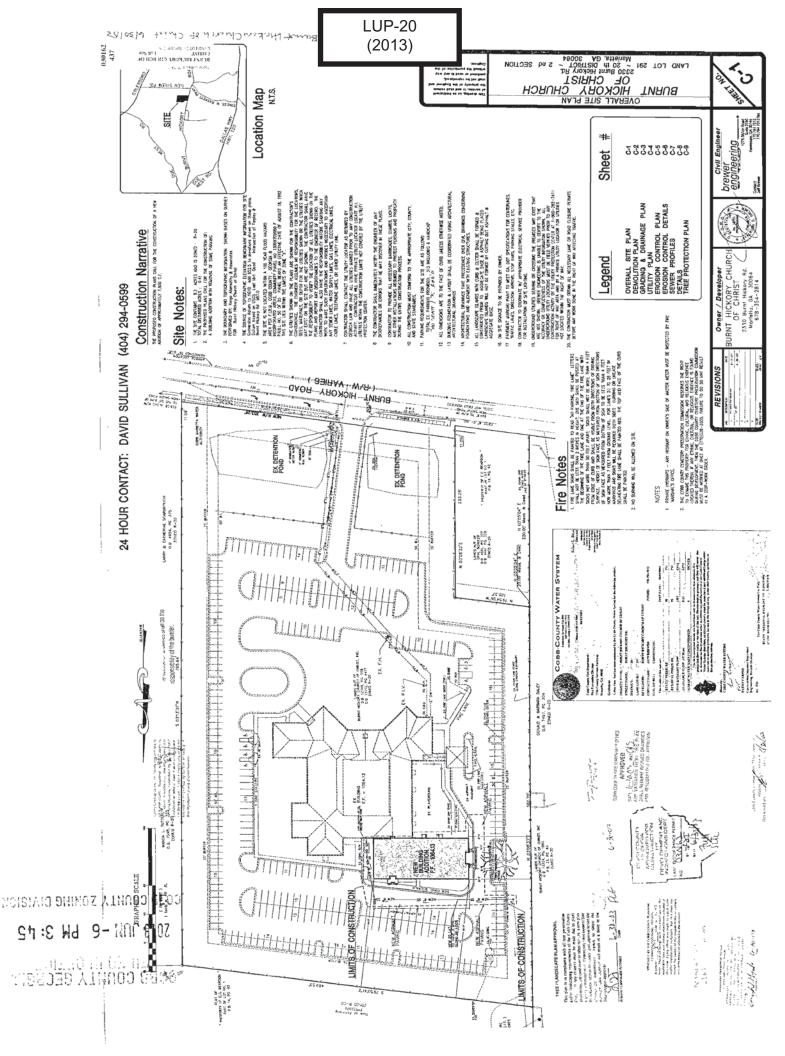
:228	COUNT	Y GEORGIA
	LED N	

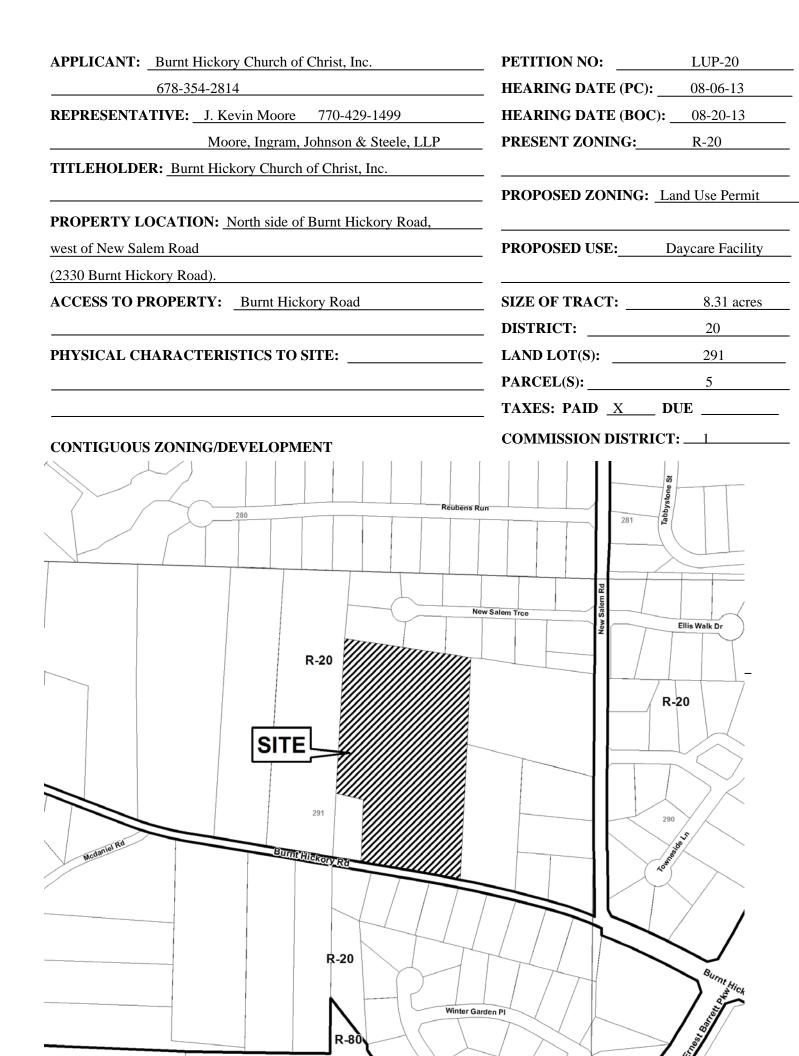
Application No. $\frac{z-5^{\circ}}{\text{Aug.}}$

2013 JUN - 6 PM 4: 14 COBB COUNTY ZONN Summary of Intent for Rezoning

Resid	dential Rezoning Information (attach add	litional information if needed)
a)	Proposed unit square-footage(s):	1,800 square feet (heated)
b)	Proposed building architecture:	Traditional
c)	Proposed selling prices(s):	Not Applicable
d)	List all requested variances:	None known at this time
Non-	residential Rezoning Information (attach	additional information if needed)
a)	Proposed use(s): Not App1	icable
b)	Proposed building architecture:	
c)	Proposed hours/days of operation:	
d)	List all requested variances:	
u)		
3. Ot	ther Pertinent Information (List or attach	additional information if needed)
Pro	oposed for Student Housing	
		and site plan arrived by the Legal State on Federal Cover
	ny of the property included on the second	
	ny of the property included on the propos	• • • • • • • • • • • • • • • • • • •
(Plea		owned lots, County owned parcels and/or remnants, etc., a

*Applicant specifically reserves the right to amend any portion of the information set forth herein, or any part of the Application for Rezoning, at any time during the rezoning process.





COBB COUNTY GEODERS

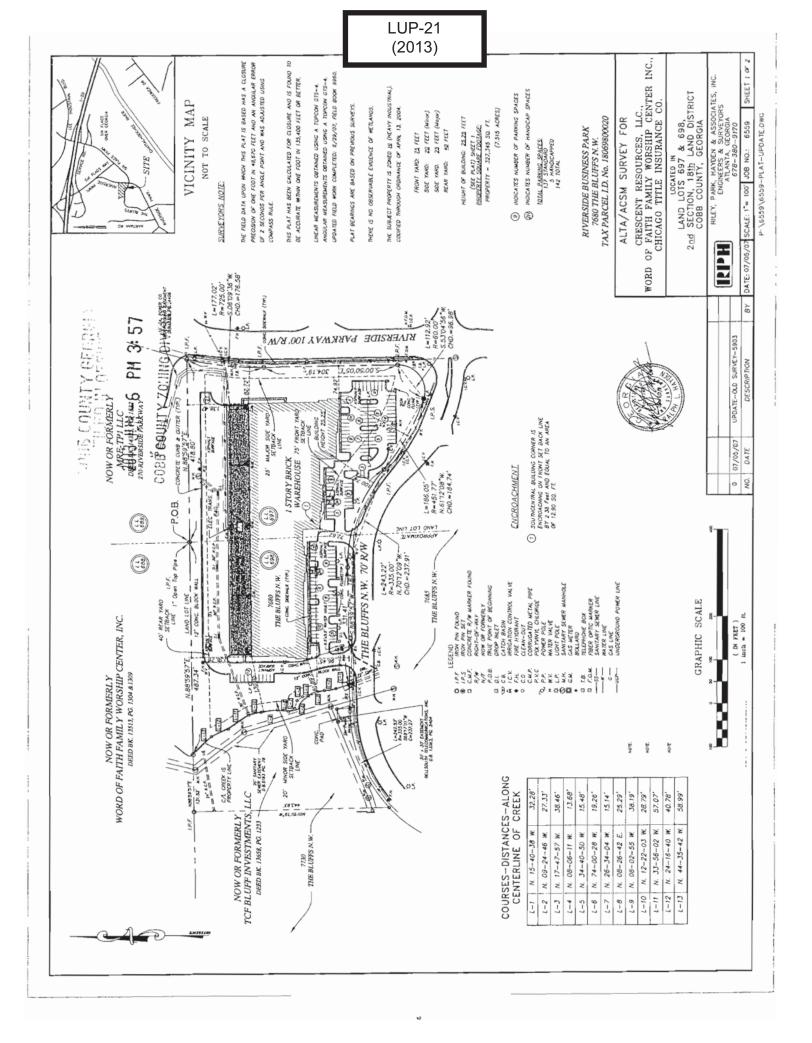
2013 JUN -6 PM 3:45

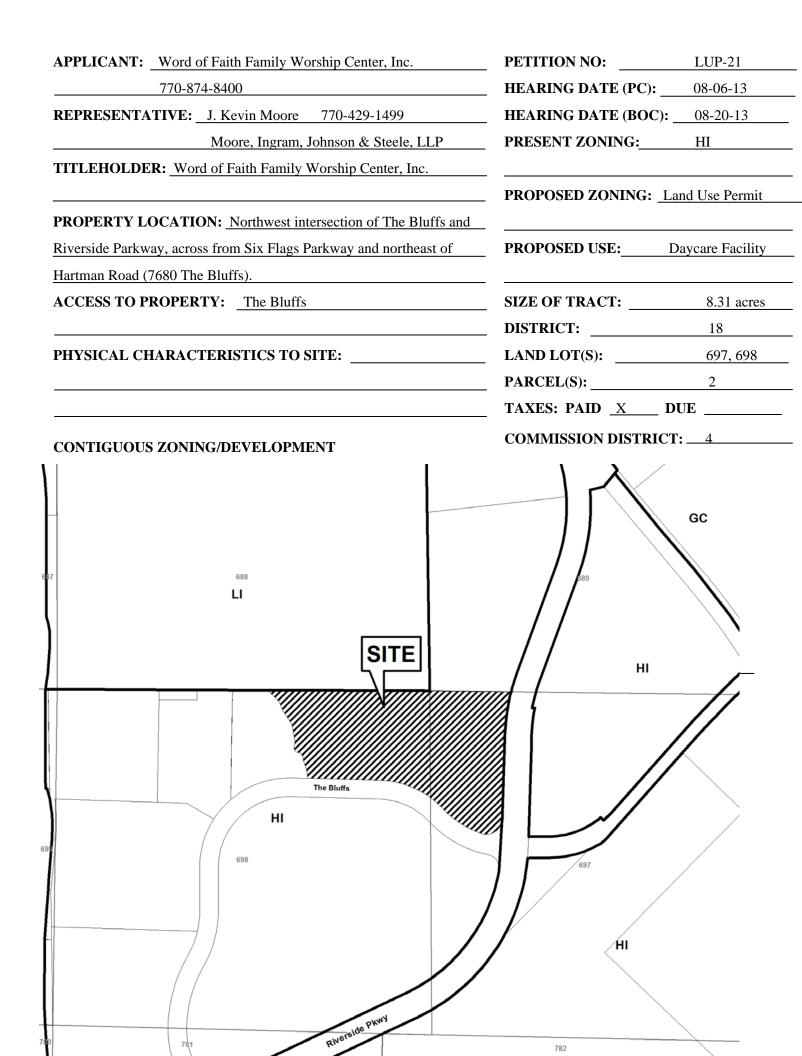


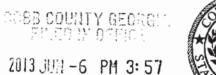
Application #: LUP- 20 (2013) PC Hearing Date: 08/06/2013 BOC Hearing Date: 08/20/2013

TEMPORARY EAND USE PERMIT WORKSHEET

Type of business?	Daycare
Number of employees?	Nine (9)
Days of operation?	Monday - Thursday
Hours of operation?	9:00 a.m 1:00 p.m.
Number of clients, custo	mers, or sales persons coming to the booksex Chu
per day? 45 - Approximation	te }Per week?
	ners and/or employees park? eet:;Other (Explain): Paved parking a cility.
_	; Yes: (If yes, then how many, size, banner-type sign located on Burnt Hickory Roa
	ed to this request? (Please also state type of bobcat, trailer, etc.): Not Applicable.
	Ves (If yes, then how many nor day or
Deliveries? No X ; week, and is the delivery Not Applicable.	Yes(If yes, then how many per day or via semi-truck, USPS, Fedex, UPS, etc.) Not Applica Not Applica
Deliveries? No x ; week, and is the delivery Not Applicable. Does the applicant live in	via semi-truck, USPS, Fedex, UPS, etc.)
Deliveries? No <u>X</u> ; week, and is the delivery Not Applicable. Does the applicant live in Any outdoor storage? No	via semi-truck, USPS, Fedex, UPS, etc.) Not Applica the house? Yes; No_Church faci D_X; Yes(If yes, please state what
Deliveries? No X; week, and is the delivery Not Applicable. Does the applicant live in Any outdoor storage? No is kept outside): Not Applicant	via semi-truck, USPS, Fedex, UPS, etc.) Not Applica the house? Yes; No_Church faci X; Yes(If yes, please state what pplicable.
Deliveries? No X ; week, and is the delivery Not Applicable. Does the applicant live in Any outdoor storage? No is kept outside): Not Ap Length of time requested	via semi-truck, USPS, Fedex, UPS, etc.) Not Applica the house? Yes; No_Church faci X; Yes(If yes, please state what pplicable.
Deliveries? No X ; week, and is the delivery Not Applicable. Does the applicant live in Any outdoor storage? No is kept outside): Not Ap Length of time requested Any additional information None at this time.	via semi-truck, USPS, Fedex, UPS, etc.) Not Applica the house? Yes; No_Church faci the house? Yes; Yes(If yes, please state what pplicable. I: 24 months ion? (Please attach additional information if ne
Deliveries? No X ; week, and is the delivery Not Applicable. Does the applicant live in Any outdoor storage? No is kept outside): Not Ap Length of time requested Any additional information None at this time.	via semi-truck, USPS, Fedex, UPS, etc.) Not Applica the house? Yes; No_Church faci the house? Yes; Yes(If yes, please state what pplicable. 1: 24 months 2: 24 months
Deliveries? No X ; week, and is the delivery Not Applicable. Does the applicant live in Any outdoor storage? No is kept outside): Not Ap Length of time requested Any additional information None at this time. BURN Applicant signature: BY:	via semi-truck, USPS, Fedex, UPS, etc.) Not Applica the house? Yes; No_Church faci the house? Yes; Yes(If yes, please state what pplicable. I: 24 months ion? (Please attach additional information if ne







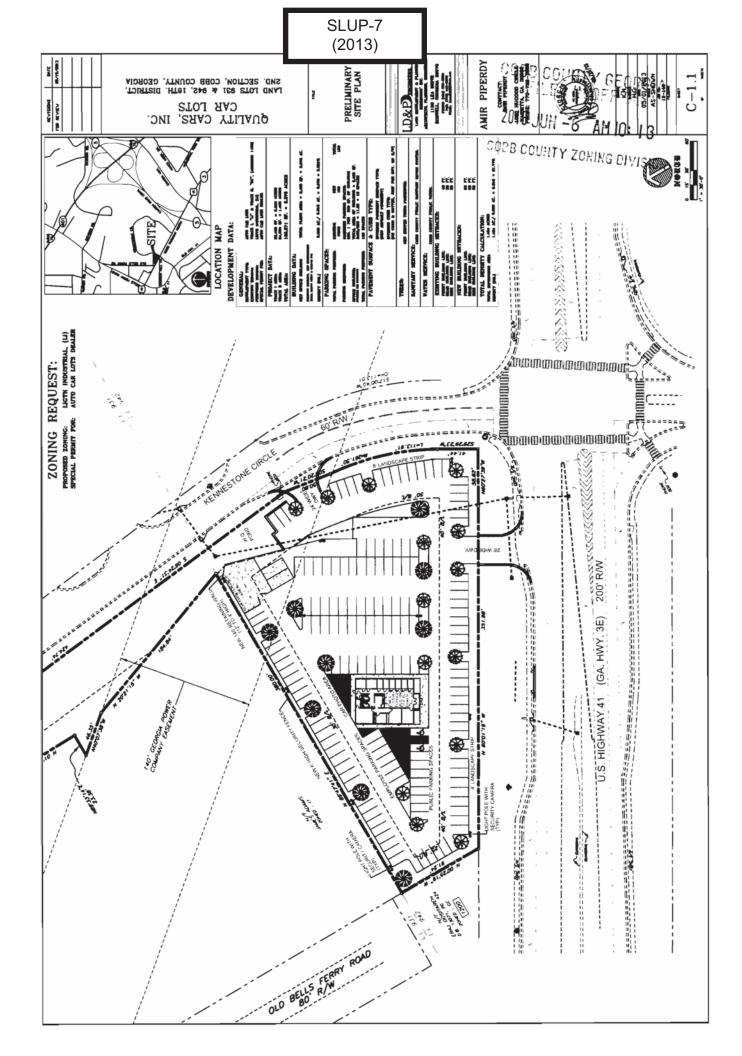


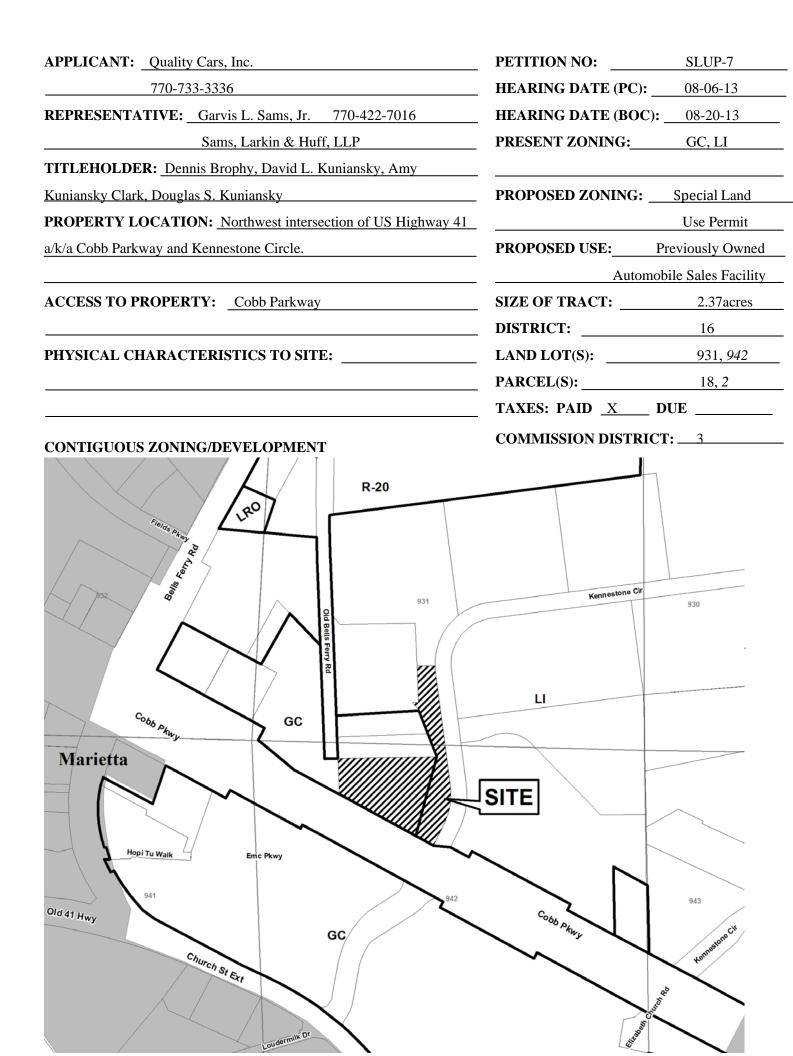
Application #:LUP- 2\ (2013) PC Hearing Date: 08/06/2013 BOC Hearing Date: 08/20/2013

COBB COUNTY ZOMING DIVISION

TEMPORARY LAND USE PERMIT WORKSHEET

l.	Type of business?			
2.	Number of employees? 20			
3.	Days of operation? Monday - Friday			
.	Hours of operation? 6:30 a.m 6:30 p.m.			
5.	Number of clients, customers, or sales persons coming to the MARKER facility			
) .	per day? 100 ;Per week? (Approximately) Where do clients, customers and/or employees park? Driveway:; Street:; Other (Explain): Paved parking area adjacent to structure.			
-	Signs? No:; Yes:X (If yes, then how many, size, and location): One, located on structure with name and suite number.			
	Number of vehicles related to this request? (Please also state type of vehicle, i.e. dump truck, bobcat, trailer, etc.): None, other than			
	Deliveries? No; Yes_X_(If yes, then how many per day or week, and is the delivery via semi-truck, USPS, Fedex, UPS, etc.) Approximately two (2) per week; box-type truck to back door loading dock area; UPS/Federal Express truck deliveries to front door area.			
0.	Does the applicant live in the house? Yes; No Not Applicable			
1.	Any outdoor storage? No <u>x</u> ; Yes <u>(If yes, please state what</u>			
	is kept outside): Not Applicable.			
2.	Length of time requested: 24 months			
3.	Any additional information? (Please attach additional information if needed None at this time.			
	WORD OF FAITH FAMILY WORSHIP CENTER, INC. Applicant signature BY: Cal Hardy Date: June 6, 2013			
	Applicant name (printed): <u>Rev. Cal Hardy</u> , Business Manager			
	Revised Oct			





Application for Special Land Use P	CO2D COUNTY COOPCIA Application No. SLUP- 7
Special Land Use P	Permit
Cobb County, Georg (Cobb County Zoning Division – 770-528-	BOC Hearing Date: 08/20/2013
Applicant Quality Cars, Inc. (applicant 's name	Phone # (770) 733-3336
Garvis L. Sams, Jr. Sams, Larkin & Huff, LLP (representative's name, printed) (representative's signature) Signed, sealed and delivered in presen Notary Public Titleholder See attached. (titleholder's name, printed)	
Notary Public	My commission expires:
Present ZoningGC & LI For the Purpose of _Previously own	Size of Tract 2.37 Acre(s) ed automobile sales facility
Location Northwest intersection of L	S Hwy 41, aka Cobb Pkwy & Kennestone Circle plicable; nearest intersection, etc.)
Land Lot(s) 931 & 942	District(s) 16th
that there <u>are/are no</u> such assets. If any e by	istence of archeological and/or architectural landmarks. I hereby certify exist, provide documentation with this application. Garvis L. Sams,Jr. behalf of Applicant stence of any cemetery located on the above property. I hereby certify by exist, provide documentation with this application.

Application for		ATM GEODOL Application No.	Sild? .7 *
Special Land Use Per	rmit .	6 AM 10: 13 PC Hearing D	ate: <u>8-6-13</u>
Cobb County, Georgia (Cobb County Zoning Division - 770-528-203	COOD COUNTY	ZONING DIVISIO BOC Hearing	Date: 8-20-13
Applicant (applicant 's name prin	nted)	Phone #	
Address		E-mail	
	Address		
(representative's name, printed)			
(representative's signature)	_ Phone #	E-mail	
Signed, sealed and delivered in presence of	f:		
	_	My commission expires:	
Notary Public			
Titleholder Dennis Brophy (titleholder's name, printed)	Phone # 678-	618-1205 E-mail brian	ibh a att. net
Signature DV	Address HON	abb Parkway Marie	Ha, GA 30062
(attach additional signature, if needed	NY COMMLEX	P. My commission expires:	
Notary Public	APREL 20, 201		1 4 4 7 5
	***********		•
Present Zoning		Size of Tract	Acre(s)
For the Purpose of			
(street address, if applica	ble; nearest inters	section, etc.)	
Land Lot(s)		District(s)	

We have investigated the site as to the existence of archeological and/or architectural landmarks. I hereby certify that there <u>are/are no</u> such assets. If any exist, provide documentation with this application.

(applicant's signature)

We have investigated the site as to the existence of any cemetery located on the above property. I hereby certify that there <u>is/is not</u> such a cemetery. If any exist, provide documentation with this application.

•

ATTACHMENT TO APPLICATION FOR SPECIAL LAND USE PERMIT 2013 JUNI -6 AM 10: 13 CODE COUNTY ZONING DIVISION

Application No.: SLUP-

Hearing Date: ____ Planning Commission: 08/06/2013 Board of Commissioners: 08/20/2013

Applicant: Quality Cars, Inc.

Titleholder: Douglas S. Kuniansky & David L. Kuniansky

Signature: Douglas S. Kuniansky	1
Signature: David L. Kuniansky	/

Address: 1011 Collier Road, Atlanta, GA 30318

Telephone No.: 404-355-6000

Signed, sealed and delivered in the presence

Notary Public Commission Expires: November 13 2013

(Notary Seal)

ATTACHMENT TO APPLICATION FOR SPECIAL LAND USE PERMIT 2013 JUN - 6 AM 10: 13

CODD COUNTY ZOHING DIVISION

Application No.: SLUP-7

Hearing Date: ______ Planning Commission: <u>08/06/2013</u> Board of Commissioners: <u>08/20/2013</u>

Applicant: Quality Cars, Inc.

Titleholder: Amy K. Smith

my k Smith Signature; ;

Address: 18 Tarkington Ct., Princeton, NJ 08540

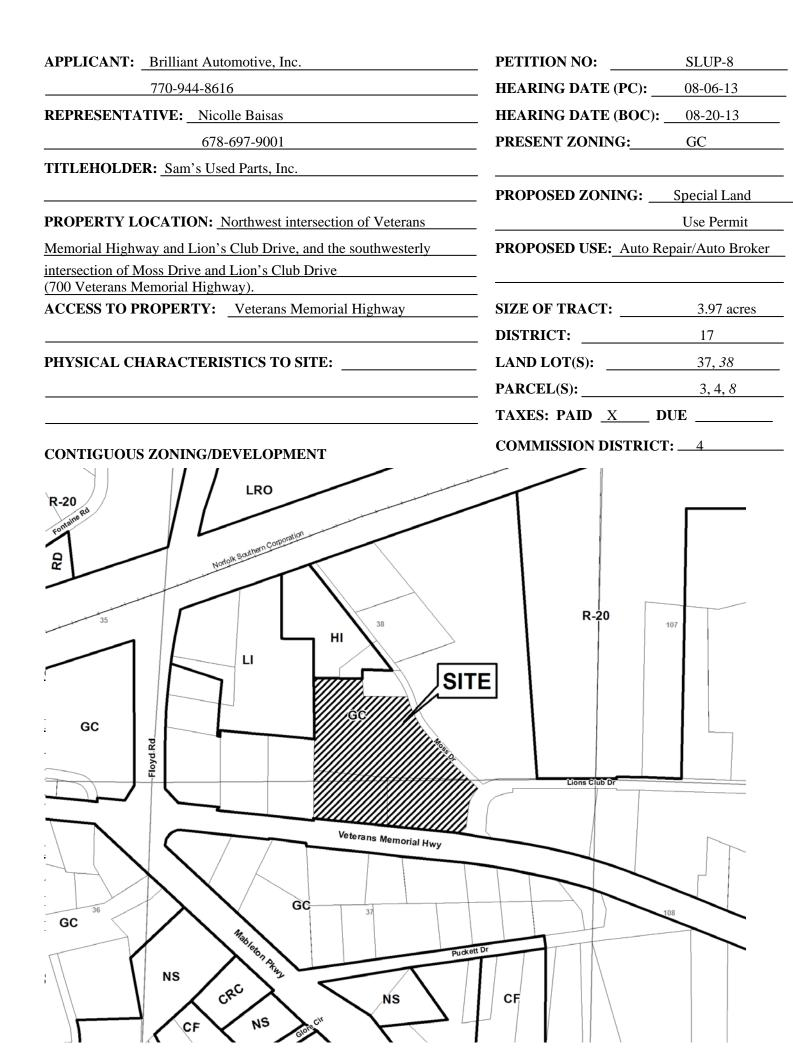
Telephone No.: 609-865-7065

Signed, sealed and delivered in the presence of:

Commission Expires: Narch 13 2013

(Notary Seal)





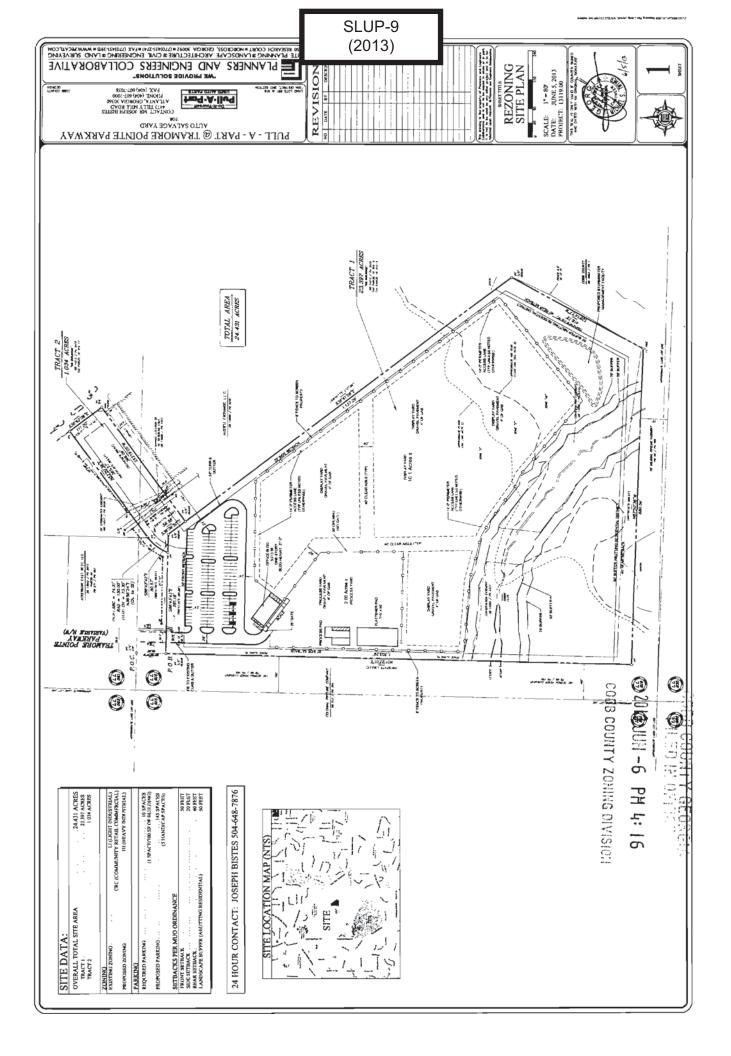
Application for	UNITY GECApplication No. SLUP-8
Special Land Use Permit	PC Hearing Date: Slaliz
Cobb County, Georgia	H-6 PM 3: 05 BOC Hearing Date: 8/20/3
(Cobb County Zoning Division – 770-528-2035)	ATY ZONING DEVISION
Applicant Brilliant automoture	Phone # 170.944-8616
dba (epplicant's name printed) is non	MableTon Gr 30126
Address 100 Veterans Memorial Hu	<u>y</u> E-mail <u>hicholicbalsase</u> hotmail
Nicolle Dalsas Address 740	TOD Briarleigh Chase SW MableTON GA
(representative s name, primely million of	
Phone # 678 -	07900 E-mail nicholle balvase hot mail.co
(representative's signature)	
Signed, sealed and delivered in pissince of:	
Cold sand	
Notary Public M	y commission expires: $09 - 12 - 15$
Titleholder <u>Jam's used</u> Parts <u>Phone</u> # <u>770</u> (filleholder's name, printed) 770.7	9-7815 E-mail Sansisalpartse ginail. (5m) 739-7815
Citation (Construction)	Using a sampical il in Mahleron
(attach additional rignatore, if needed)	Veterans Memorice Huy Mableton
(attach addrivinat angliagure, in needed)	0 67 70126
Signed, sealed and delivered in presence of:	
	y commission expires: <u>15-12-15</u>
モレート・ショ	
Notary Public	
Present Zoning <u>(Several Commerce Al</u> Siz	ze of Tract <u>3, 9, 77</u> Acre(s)
	TO Broker
Location 700 Veterans Memorial Hive	MADIETTON GA 30176
(street address, if applicable; nearest intersed	ion, etc.)
n1 n7	-1h
Land Lot(s) $2l_1 28$	District(s)/

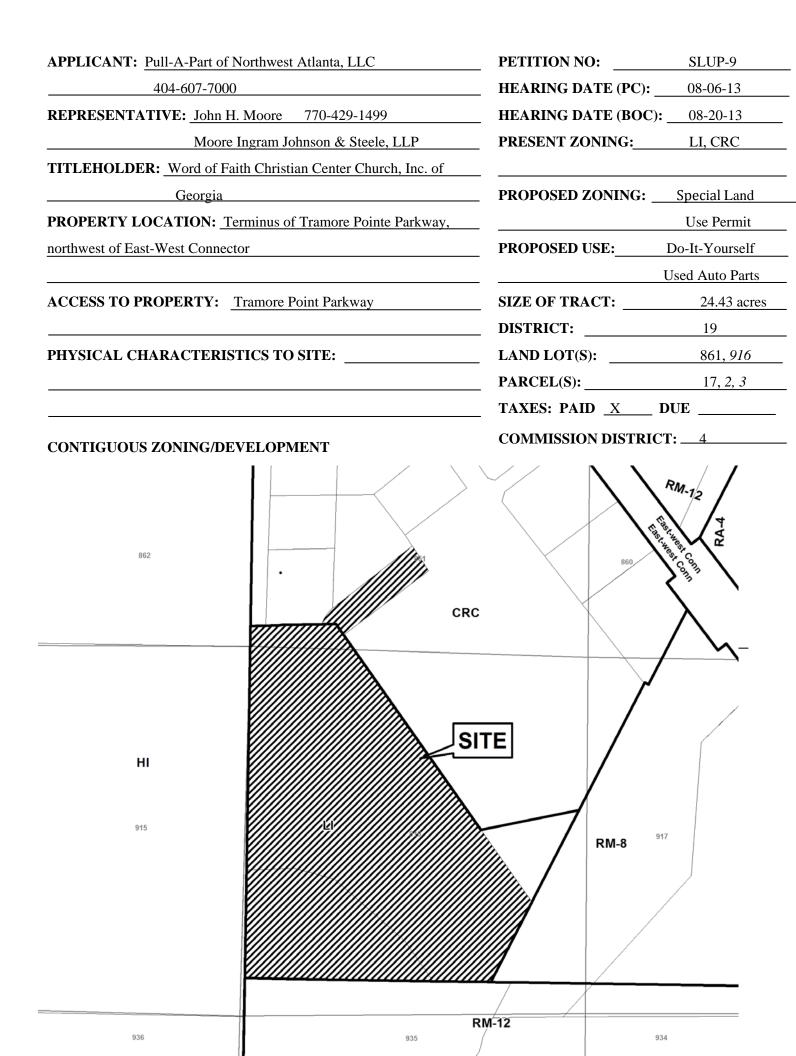
We have investigated the site as to the existence of archeological and/or architectural landmarks. I hereby certify that there <u>are/are no</u> such assets. If any exist, provide documentation with this application.

(applicant's signature)

We have investigated the site as to the existence of any cemetery located on the above property. I hereby certify that there <u>is/is not</u> such a cemetery. If any exist, provide documentation with this application.

(applicant's signature)





Application for	COBB COUNTY GEORGIC SLUP-9 FUED TO OFFICE Application No. 2 (2013)
Special Land Use Pern	1413 JUN - 6 PM 4: 1 SPC Hearing Date:08/06/2013_
	COBB COUNTY ZONING DIVIS BOC Hearing Date: 08/20/2013
Applicant <u>Pull-A-Part of Northwest</u> (applicant 's name printed	Atlanta, LLC Phone # (404) 607-7000
Address 4473 Tilly Mill Road, Atl	anta, GA 30360 E-mail
	ddress Emerson Overlook, 326 Roswell Street
	Marietta, GA 30060 none #(770) 429-1499 E-mail jmoore@mijs.
(representative's signature) Georgia Bar No. 51 Signed, sealed and delivered in presence of:	19800 w7@mijs.cow
Carolan E. Cook	My commission expires: January 20, 2015
Notary Public	The So COUNTING
	one #E-mail
	for Titleholder's Representative's Idress
Signed, sealed and delivered in presence of:	My commission expires:
Notary Public	
Present ZoningLI, CRC	Size of Tract24.433Acre(s)
For the Purpose of Do-It-Yourself An	uto Parts
Location Terminus of Trans (street address, if applicable;	nearest intersection, etc.)
Land Lot(s) 861, 916	District(s)19th
that there We are no such assets . If any exist, pro to the best of our knowledge, information, and belief.	of archeological and/or architectural landmarks. I hereby certify vide documentation with this application. PULL A-PARATIC, NORTHWEST ATLANTA, LLC BY:
that there <u>Marks not</u> such a cemetery, If any exist, to the best of our knowledge, information, and belief.	provide documentation with this application. PULL-A PART OF MORTHWEST ATLANTA, LLC BY:

EXHIBIT "A" - ATTACHMENT TO APPLICATION FOR SPECIAL LAND USE PERMIT

Application No.: Hearing Dates: SLUP-_____ (2013) August 6, 2013 August 20, 2013

Applicant:Pull-A-Part of Northwest Atlanta, LLCTitleholder:Word of Faith Christian Center Church, Inc.
of Georgia

WORD OF FAITH CHRISTIAN CENTER CHURCH, INC. OF GEORGIA, a Georgia not-for-profit corporation

BY: TITLE: SECRET An

(Corporate Seal)

Address:

20000 W. Nine Mile Road Southfield, MI 48075

Telephone No.:

248) 353-3476

Signed, sealed, and delivered in the presence of:

Notary Public

Commission Expires: May 23, 2017

DIANE THOMPKINS NOTARY PUBLIC, STATE OF MI COUNTY OF OAKLAND MY COMMISSION EXPIRES May 23, 2017 ACTING IN COUNTY OF

[Notary Seal]

2013 JUN -6 PM 4: 15 COBB COUNTY ZCHING DIVISION 103 count Y Groot