

APPLICANT:	Jose Medina	PETITION NO.:	V-80
PHONE:	770-527-3947	DATE OF HEARING:	11-10-10
REPRESENTAT	TIVE: same	PRESENT ZONING:	НІ
PHONE:	same	LAND LOT(S):	292
PROPERTY LOCATION: Located on the north side of		DISTRICT:	17
Pearl Street, east of Atlanta Road		SIZE OF TRACT:	.393 acre
(108 Pearl Street).		COMMISSION DISTRICT:	4
TYPE OF VARI	ANCE: 1) Waive the lot size from the	e required 40,000 square-feet to 17	,000 square-feet; 2)

waive the side setback on either side from the required 20 feet to 5 feet; and 3) waive the rear setback from the required 40 feet to 5 feet.

COMMENTS

TRAFFIC: This request will not have an adverse impact on traffic.

DEVELOPMENT & INSPECTIONS: Any portion of a building less than 5 feet from the property line will be required to have a One Hour Fire Rating.

STORMWATER MANAGEMENT: No significant stormwater management impacts are anticipated. The building addition will be located over an existing concrete pad. The proposed building will enclose an existing body work area that is currently exposed to weather and potential runoff.

HISTORIC PRESERVATION: After examining Civil War trench maps, Cobb County historic property surveys, county maps, and various other resources, staff has no comments regarding the impact or treatment of historic and/or archaeological resources.

CEMETERY PRESERVATION: No comment.

WATER: No conflict.

SEWER: No permanent structures shall be constructed within ten (10') feet of the edge of permanent water or sanitary easements on front or rear setbacks, or within two (2') feet on side setbacks, per Code 122-123. Existing building may already be within sewer easement.

OPPOSITION: NO. OPPOSED PE	TITION NO	SPOKESMAN		
BOARD OF APPEALS DECISION APPROVEDMOTION BY REJECTEDSECONDED HELDCARRIED STIPULATIONS:	CF R-20	GC HI	So wh Cobb Dr	HH 123 in magnitude
	785 GG	Page 15	GC GC	HI HI West Allende St. West Allende Rd West Allende Rd

THIS

PAGE

INTENTIONALLY

LEFT

BLANK

Cobb County Fire and Emergency Services

Applicant Name: Jose Medina

Petition Number: V-80

Date:10/21/2010

Fire Marshal Comments

Fire Apparatus Access Road

All access roads shall have an all weather driving surface capable of supporting 75,000 pounds with an unobstructed width of not less than 20 feet, 25 feet inside turning radius, 50 foot outside turning radius and unobstructed vertical clearance of not less than 13 feet 6 inches.

Access road shall extend to within 150-feet of all portions of the facility or any portion of the exterior wall of the first floor.

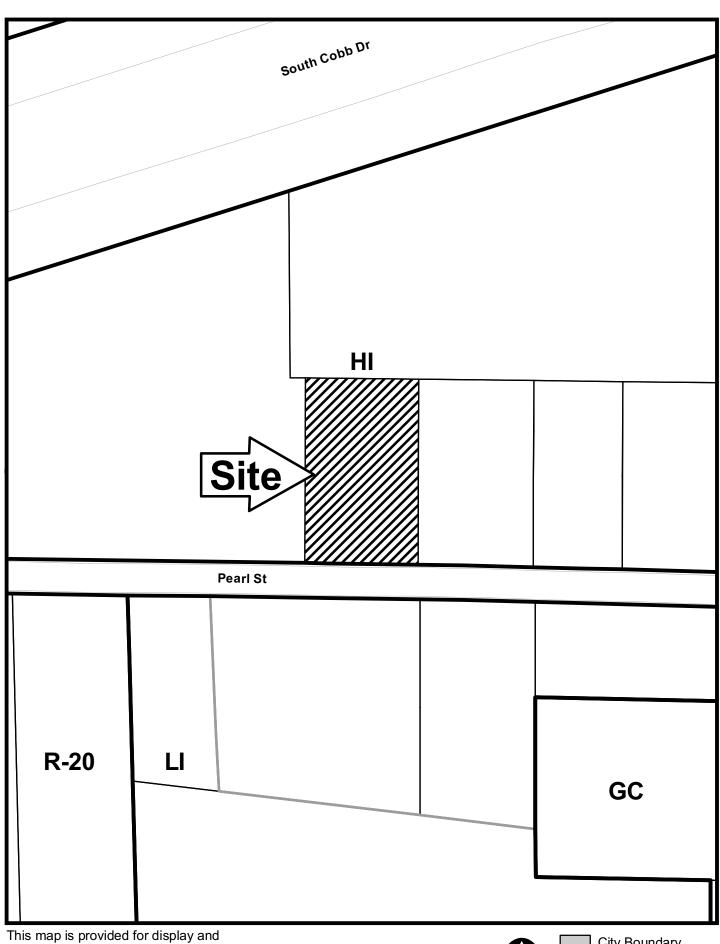
Aerial apparatus access shall be required for all structures over 30 feet in height measured from the lowest level of fire department access to the ceiling height of the highest occupiable floor level. Aerial fire apparatus roads shall be a minimum with of 24 feet face of curb to face of curb maximum of 40 feet from the structure and be positioned parallel to the long side of the building for its entire length. No overhead utility and power lines shall be located within the aerial apparatus access.

Dead-end access roads in excess of 150-feet shall be provided with a turn-around by one of the following methods:

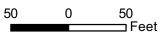
Commercial: Cul-de-sac without an island to have a 60 foot paved radius **or** Hammerhead turnaround – total of 110-feet needed (45 feet + 20 foot wide roadway + 45 feet).

Gates securing fire apparatus access shall be a minimum 14 feet in clear width for a single lane and 20 feet for a double lane. Gate shall be swing or sliding type. Electric gates shall be equipped with a means of opening the gate by fire department personnel for emergency access. Emergency opening devices shall be approved by the Cobb County Fire Marshal's Office.

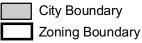
All fuel tanks must be submitted to Cobb County Fire Marshal's Office for approval call 770-528-8328.



This map is provided for display and planning purposes only. It is not meant to be a legal description.







Application for Variance
Cobb County
SEP 9 2010 (type or print clearly) Application No.
Applicant JOSE MEDINA Business Phone 4770-527-3947 Home Phone
Address 1443 AN GUS TRAIL MARIETTA, GA 30008 (representative's name, printed) (street, city, state and zip code)
Business Phone +770-425-68% Cell Phone 770-347-8454
My commission expires: Notary Fublic, Cobb County, Georgia Commission Expires February 3, 2011 Signed, sealed and delivered in presence of: ### Commission Expires February 3, 2011 Notary Public
Titleholder + Medina (LAC) Business Phone Home Phone
Signature Address: (street, city, state and zip code)
Present Zoning of Property HI
Location 108 PEARL STREET
Land Lot(s) 285, 292 District 17 Size of TractAcre(s)
Please select the extraordinary and exceptional condition(s) to the piece of property in question. The condition(s) must be peculiar to the piece of property involved.
Size of Property Shape of Property Topography of Property Other
The Cobb County Zoning Ordinance Section 134-94 states that the Cobb County Board of Zoning Appeals must determine that applying the terms of the Zoning Ordinance without the variance would create an unnecessary hardship. Please state what hardship would be created by following the normal terms of the ordinance. Building is required additional storage for body shop.
List type of variance requested: WAIVE THE LOT SIZE TROM KEAUIRED LO, 000 SQ 1 17,100 SQ FH WAIVE THE SIDE SETBACK ON EITHER SIDE FROM REQUIRED 20FT TO 5FT; 3) WAIVE THE IZEAR SETBACK FROM REGUIRED YOFT TO 5FT Revised: December 6, 2005