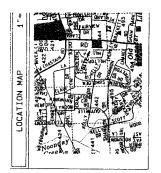

V-17 (2010)



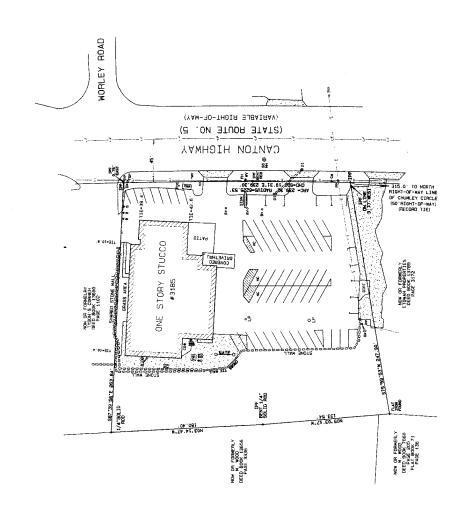






URVEY FOR MFS PROPE

Bevised: Pevised: Jon #080164-4





J. A. EVANS AND ASSOCIATES DEMOER SEMINGS, GA 30.27 770-543-0000 OFFICE V 80835000 FAX

APPLICANT:	MFM,	LLC	PETITION NO.:	V-17
PHONE:	770-2	18-3474	DATE OF HEARING:	03-10-10
REPRESENTA	TIVE:	Jerry Tillem	PRESENT ZONING:	GC
PHONE:		770-218-3474	LAND LOT(S):	444
PROPERTY LOCATION: Located on the west side of			DISTRICT:	16
Canton Highway, south of Worley Road			SIZE OF TRACT:	1.4 acres
(3185 Canton Highway).			COMMISSION DISTRICT:	3

TYPE OF VARIANCE: 1) Waive the height of a freestanding sign from the maximum allowable of 20 feet to 26.5 feet; 2) waive the square footage of a freestanding sign from the maximum allowable of 120 square feet to 324 square feet; 3) waive the setback for a freestanding sign from the required 62 feet from the center of the road to 55 feet from the center of road; and 4) waive the front setback from the required 50 feet to 39 feet (existing).

COMMENTS

TRAFFIC: Canton Road is identified as a 2005 SPLOST project consisting of safety and operational improvements from Rosedale Drive/Hamby Drive to just north of Blackwell Road/New Chastain Road. Recommend applicant coordinate with Cobb County DOT prior to development plan approval to ensure compatibility with the road improvement project.

DEVELOPMENT & INSPECTIONS: If this variance request is approved, a plat revision must be recorded showing all improvements. The plat must show in a standard Cobb County plat revision note that states that the new lot plat supersedes a portion of the most recently recorded subdivision plat and shows the variance case number and date of approval. The plat must be submitted to the Site Plan Review Section, Community Development Agency for review and approval prior to recording. Call 770-528-2147.

STORMWATER MANAGEMENT: No comment.

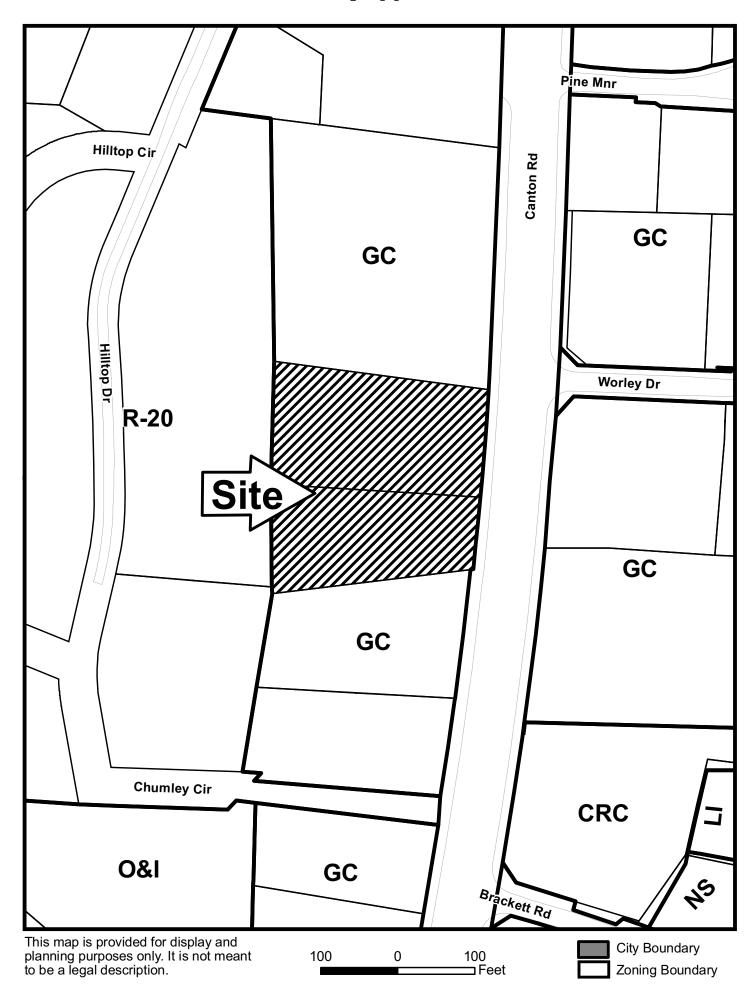
HISTORIC PRESERVATION: After examining Civil War trench maps, Cobb County historic property surveys, county maps and various other resources, staff has no comments regarding the impact or treatment of historic and/or archaeological resources.

CEMETERY PRESERVATION: No comment.

WATER: No conflict.

OPPOSITION: NO. OPPOSED	PETITION NO.	SPOKESMAN	

SEWER: No conflict.		
OPPOSITION: NO. OPPOSED	PETITION NOSPOKESMAN	
BOARD OF APPEALS DECISION APPROVEDMOTION BY_ REJECTEDSECONDED_ HELDCARRIED STIPULATIONS:	SITE When the second se	421



Application for Variance Cobb County

	(type or print clearly)	Application No Hearing Date: _	V-17 3-10-10
Applicant MFMLLC	Business Phone 77c	0- 218347 <u>Y</u> Home Ph	one
Jerry Tillem	Address 9185	Canton Rd	Marela 30067
(representative's name, printed) (representative's signature)	Business Phone 770	(street, city, state and zip code) 2183474 Cell Phon	ne 4043100400
My commission expires: Notary Public, DeKa My Commission Ex	alb County, Georgia pires July 27, 2010	Signed Sealed and delivered in p	Notary Public
Titleholder MFD, LLC	Business Phone 770	-2183474Home Pho	one
Signature(atfact additional signatures, if n	Address: 31	85 Cuntry Nd (street, city, state and zip code)	Maretta 6, 30067
Tekky Tille Notary Public, My Commission	DeKalb County, G eorgia on Expires July 27, 2010	Signed, sealed and delivered in p	Notary Public
Present Zoning of Property	GC		
Location 3185 Cantu	reet address, if applicable; nearest int		30067
·	District	· · · · · · · · · · · · · · · · · · ·	Acre(s)
Please select the extraordinary and condition(s) must be peculiar to the piece	• • • • • • • • • • • • • • • • • • • •	o the piece of property	in question. The
Size of Property Shape of	PropertyTopogr	raphy of Property	Other
The Cobb County Zoning Ordinance See determine that applying the terms of the hardship. Please state what hardship we have the same down the down the down the following the terms of the hardship we will be a same down the following the terms of the hardship we will be a same down the following the terms of the hardship we will be a same down the following the terms of the hardship we will be a same down the following the following the terms of the hardship we will be a same down the following the terms of the hardship we will be a same down the following the terms of the hardship we will be a same down the following the terms of the hardship we will be a same down the following the terms of the hardship we will be a same down the following the foll	e Zoning Ordinance witho	the variance would create the normal terms of the contract of the latest late	eate an unnecessary ordinance. The section of the
Revised: December 6, 2005		Sec Ext for sign	1,67 A'
		for sign	rendering

V-17/2010 Exhibit"A"

