Z-73 (2014)





ИАЈЧ ЭПС

VENTURE HOMES

OVERLOOK PARK

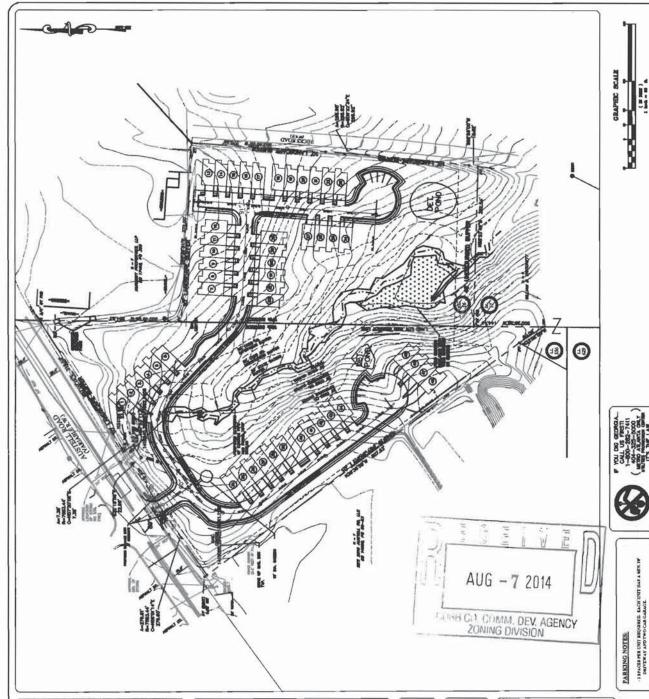
506 19TH DISTRICT, SND SECTION & L.L. 16 17TH 0

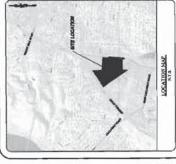
COBB COUNTY SECRED.

SITE PLAN FOR:



1 of 1





UTILITY NOTES:

APPLICANT: Venture Homes, Inc.	PETITION NO:	Z-73
PHONE#: (770) 955-8300 Ext 113 EMAIL: bobw@venturehomes.com	HEARING DATE (PC):	10-07-14
REPRESENTATIVE: J. Kevin Moore	HEARING DATE (BOO	C):10-21-14
PHONE#: (770) 429-1499 EMAIL: jkm@mijs.com	PRESENT ZONING: _	R-20, PSC, GC
TITLEHOLDER: RMR Investments, LLLP		
	PROPOSED ZONING:	RA-5
PROPERTY LOCATION: Southeasterly side of Austell Road, north of		
Callaway Road, and on the west side of Hicks Road, south of Austell	PROPOSED USE: Res	
Road		
ACCESS TO PROPERTY: Austell Road	SIZE OF TRACT:	11.19 acres
	DISTRICT:	17, 19
PHYSICAL CHARACTERISTICS TO SITE: Wooded	LAND LOT(S):	16, 556
	PARCEL(S):	2
	TAXES: PAID X	
CONTIGUOUS ZONING/DEVELOPMENT	COMMISSION DISTRI	

**NORTH:** NS, GC, R-20/Commercial, Retail and Single-family houses

**SOUTH:** R-20/Single-family house

**EAST:** GC, R-15/Retail Center and Birchwood Park Subdivision

**WEST:** CRC/Storage Facility

OPPOSITION: NO. OPPOSED\_\_\_PETITION NO:\_\_\_SPOKESMAN \_\_\_\_

# PLANNING COMMISSION RECOMMENDATION

APPROVED\_\_\_\_MOTION BY\_\_\_\_\_

REJECTED\_\_\_SECONDED\_\_\_\_

HELD\_\_\_CARRIED\_\_\_\_\_

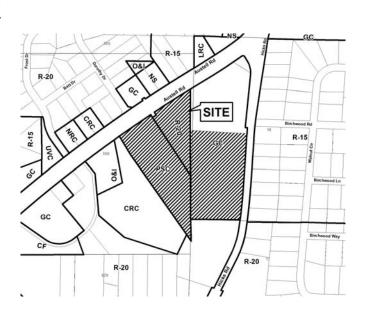
#### **BOARD OF COMMISSIONERS DECISION**

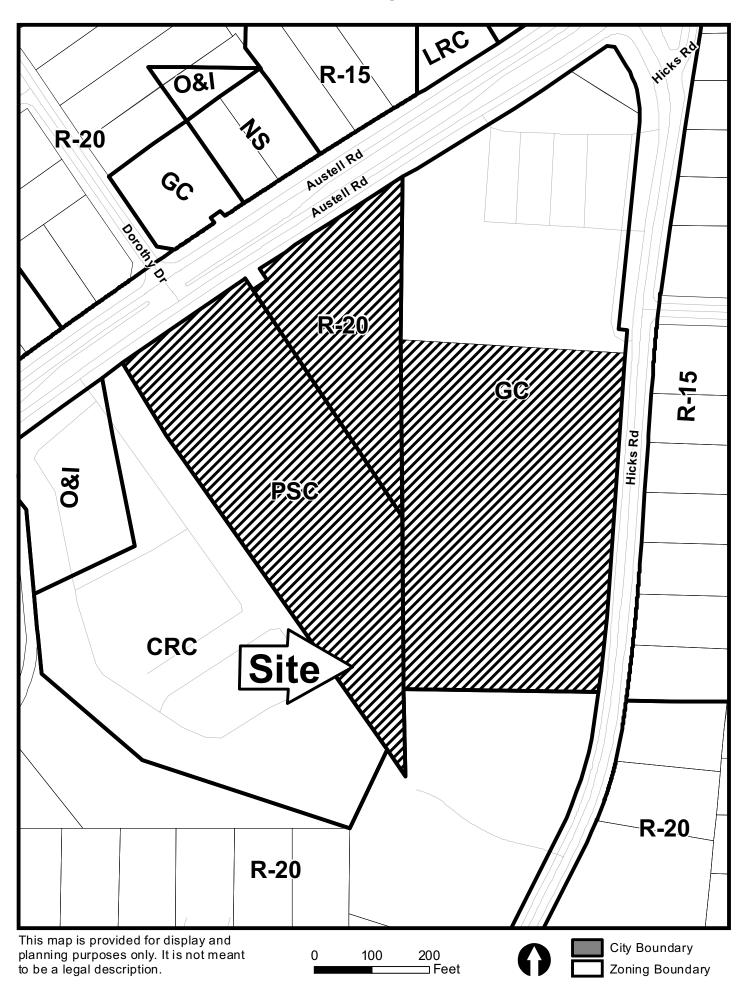
APPROVED\_\_\_\_MOTION BY\_\_\_\_\_

REJECTED\_\_SECONDED\_\_\_\_

HELD\_\_CARRIED\_\_\_\_

**STIPULATIONS:** 





APPLICANT: Venture Homes, Inc.	PETITION NO.: Z-/3
PRESENT ZONING: PSC,GC,R-20	PETITION FOR: RA-5
**********	********
<b>ZONING COMMENTS:</b> Staff Member Responsible	e: Jason A. Campbell
Land Use Plan Recommendation: Medium Density Res	idential (2.5-5 units per acre)
Proposed Number of Units: 48 Overall	Density: 4.3 Units/Acre
Staff estimate for allowable # of units: $3 \text{ (R-20 Portion)} $ Uni*Estimate could be higher or lower based on engineered plans taking into natural features such as creeks, wetlands, etc., and other unforeseen circums	account topography, shape of property, utilities, roadways,
Applicant is requesting the RA-5 zoning category for the dev The units will be traditional and the minimum unit size w garages. The proposed development will also have private s	vill be 1,600 square feet and will have two-car

Cemetery Preservation: No comment.

will be in the \$200,000s.

APPLICANT: Venture Ho	omes, Inc.	PETITION NO.: _	Z-73
PRESENT ZONING: PSC,	GC,R-20	PETITION FOR:	RA-5
******	*******	* * * * * * * * * * * * * * * * * * * *	* * * * * * * *
SCHOOL COMMENTS:			
			Number of
		Capacity	Portable
Name of School	Enrollment	Status	Classrooms
Elementary			
Middle			
High			
• School attendance zones a	are subject to revision at any	y time.	
Additional Comments:			
******	******	******	* * * * * * * *
EIDE COMMENTS.			

#### **FIRE COMMENTS:**

When projects contemplate less than 20 foot separation between units, guest parking shall be provided or the streets shall be labeled as a fire lane.

<b>APPLICANT:</b> Venture Homes, Inc.	PETITION NO.:	Z-73		
PRESENT ZONING: PSC,GC,R-20	PETITION FOR:	RA-5		
**********	*****	*****		
PLANNING COMMENTS:				
The applicant is requesting a rezoning from and R-20, PSC 11.19 acre site is located on the southeast side of Austell Road,		ntial subdivision. The		
Comprehensive Plan				
The parcel is within a Low Density Residential ( <b>LDR</b> ) future land use category, with R-20, PSC and GC zoning designations. The purpose of the Low Density Residential (LDR) category is to provide for areas that are suitable for low density housing between one (1) and two and one-half (2.5) dwelling units per acre. This category presents a range of densities.				
Master Plan/Corridor Study				
The site is located within the Austell Road Corridor Study bour	ndary.			
Historic Preservation				
After consulting various county historic resources surveys, hist trench location maps, staff finds that no known significant hi application. No further comment. No action by applicant requ	storic resources appear	•		
Design Guidelines				
Is the parcel in an area with Design Guidelines?   Yes  If yes, design guidelines area  Does the current site plan comply with the design requirements	■ No			
Incentive Zones				
Is the property within an Opportunity Zone?  The Opportunity Zone is an incentive that provides \$3,500 tax jobs are being created. This incentive is available for new or expectation of the property within an Opportunity Zone?	1 0	e areas if two or more		
Is the property within an Enterprise Zone?  The Enterprise Zone is an incentive that provides tax abaqualifying businesses locating or expanding within designated a				
Is the property eligible for incentives through the Commercial Program?   The Commercial and Industrial Property Rehabilitation Program ad valorem property taxes for qualifying redevelopment in eligible.	■ No nm is an incentive that p	•		
Special Districts				
Is this property within the Cumberland Special District #1 (hote ☐ Yes ■ No	el/motel fee)?			
Is this property within the Cumberland Special District #2 (ad v ☐ Yes ■ No	valorem tax)?			

PRESENT ZONING	* * * *	* * * * * * *	: * * *		TITION FOR <u>RA-5</u>
					sistence at the time of this review.
Available at Development:		es			No
Fire Flow Test Required:	<b>✓</b> \	/es			No
Size / Location of Existing Water Main(s): 8	" DI / sio	de of Austell F	Road		
Additional Comments: Master county meter	with priv	ate submeters	s requii	ed b	y Code
Developer may be required to install/upgrade water mains, based Review Process.	on fire flo	w test results or Fire	e Departi	ment C	ode. This will be resolved in the Plan
* * * * * * * * * * * * * * * * * * * *	* * * * *	* * * * * * * *	* * * *	* * *	* * * * * * * * * * * * * *
SEWER COMMENTS: NOTE: Commer	its reflect	only what facil	lities we	ere in	existence at the time of this review.
In Drainage Basin:	<b>✓</b>	Yes			No
At Development:		Yes			No
Approximate Distance to Nearest Sewer: 3	300' S in	Hicks Rd R-C	O-W		
Estimated Waste Generation (in G.P.D.):	A D F=	7680		]	Peak= 19200
Treatment Plant:		Sou	ıth Cob	b	
Plant Capacity:	<b>✓</b>	Available		Not	Available
Line Capacity:	<b>✓</b>	Available		Not	Available
Proiected Plant Availability:	<b>✓</b>	0 - 5 vears		5 -	10 years □ over 10 years
Drv Sewers Required:		Yes	<b>✓</b>	No	
Off-site Easements Required:	<b>✓</b>	Yes*		No	*If off-site easements are required, Develop must submit easements to CCWS for
Flow Test Required:	<b>✓</b>	Yes		No	review/approval as to form and stipulations prior to the execution of easements by the
Letter of Allocation issued:		Yes	<b>✓</b>	No	property owners. All easement acquisitions are the responsibility of the Developer
Septic Tank Recommended by this Departme	ent: 🗆	Yes	<b>✓</b>	No	
Subject to Health Department Approval:		Yes	<b>✓</b>	No	
Additional Sewer flow study may be requ	iired at F	Plan Review			

PETITION NO. <u>Z-073</u>

APPLICANT <u>Venture Homes Inc.</u>

Comments:

Developer will be responsible for connecting to the existing County water and sewer systems, installing and/or upgrading all outfalls and water mains, obtaining on and/or offsite easements, dedication of on and/or offsite water and sewer to Cobb County, as may be required. Rezoning does not guarantee water/sewer availability/capacity unless so stated in writing by the Cobb County Water System. Permit issuances subject to continued treatment plant compliance with EPD discharge requirements.

PR	ESENT ZONING: <u>R-20, PSC, GC</u> PETITION FOR: <u>RA-5</u>
* *	*******************
	STORMWATER MANAGEMENT COMMENTS
<u>FL</u>	OOD HAZARD: YES NO POSSIBLY, NOT VERIFIED
	RAINAGE BASIN: Mill Creek #2 FLOOD HAZARD INFO: Zone X FEMA Designated 100 year Floodplain Flood. Flood Damage Prevention Ordinance DESIGNATED FLOOD HAZARD. Project subject to the Cobb County Flood Damage Prevention Ordinance Requirements. Dam Breach zone from (upstream) (onsite) lake - need to keep residential buildings out of hazard.
W	ETLANDS: YES NO POSSIBLY, NOT VERIFIED
Lo	cation: <u>identified on site plan</u>
	The Owner/Developer is responsible for obtaining any required wetland permits from the U.S. Army Corps of Engineer.
ST	REAMBANK BUFFER ZONE: X YES NO POSSIBLY, NOT VERIFIED
	Metropolitan River Protection Area (within 2000' of Chattahoochee River) ARC (review 35' undisturbed buffer each side of waterway).  Chattahoochee River Corridor Tributary Area - County review (undisturbed buffer each side).  Georgia Erosion-Sediment Control Law and County Ordinance - County Review/State Review.  Georgia DNR Variance may be required to work in 25 foot streambank buffers.  County Buffer Ordinance: 50', 75', 100' or 200' each side of creek channel.
<u>DC</u>	WNSTREAM CONDITION
$\overline{\boxtimes}$	Potential or Known drainage problems exist for developments downstream from this site. Stormwater discharges must be controlled not to exceed the capacity available in the downstream storm drainage system.  Minimize runoff into public roads.
	Minimize tunori into public roads.  Minimize the effect of concentrated stormwater discharges onto adjacent properties.  Developer must secure any R.O.W required to receive concentrated discharges where none exist naturally
$\boxtimes$	Existing Lake Downstream <u>in Flowery Branch S/D (~900 ft downstream)</u> .  Additional BMP's for erosion sediment controls will be required.  Lake Study needed to document sediment levels.  Stormwater discharges through an established residential neighborhood downstream.  Project engineer must evaluate the impact of increased volume of runoff generated by the proposed project on stormdrainage system.

PETITION NO.: <u>Z-73</u>

**APPLICANT: Venture Homes, Inc.** 

APPLICANT: <u>Venture Homes, Inc.</u>	<b>PETITION NO.: <u>Z-73</u></b>
PRESENT ZONING: <u>R-20, PSC, GC</u>	PETITION FOR: <u>RA-5</u>
***********	*********
STORMWATER MANAGEMENT COMMENT	S – Continued
SPECIAL SITE CONDITIONS	
<ul> <li>□ Provide comprehensive hydrology/stormwater controls</li> <li>□ Submit all proposed site improvements to Plan Review</li> <li>□ Any spring activity uncovered must be addressed by a Structural fill must be placed under the direction engineer (PE).</li> <li>□ Existing facility.</li> <li>□ Project must comply with the Water Quality require County Water Quality Ordinance.</li> <li>□ Water Quality/Quantity contributions of the existing conditions into proposed project.</li> <li>□ Calculate and provide % impervious of project site. Management area to reduce runoff</li> </ul>	qualified geotechnical engineer (PE). on of a qualified registered Georgia geotechnical rements of the CWA-NPDES-NPS Permit and lake/pond on site must be continued as baseline aximum75% impervious allowable in CAC.
INSUFFICIENT INFORMATION	
<ul> <li>☐ No Stormwater controls shown</li> <li>☐ Copy of survey is not current – Additional comments are exposed.</li> <li>☐ No site improvements showing on exhibit.</li> </ul> ADDITIONAL COMMENTS	may be forthcoming when current site conditions

1. Units 34-48 are located on average slopes of less than 20%. However, the area immediately to the rear of these units falls off rapidly to the stream below. Therefore, these units should be constructed with drop foundations and grading limited to the building pads only.

APPLICANT: Venture	e Homes, Inc.	PETITION NO.: <u>Z-73</u>
PRESENT ZONING:	R-20, PSC, GC	PETITION FOR: RA-5
* * * * * * * * * * * * *	* * * * * * * * * * * * * * * * * * * *	
TRANSPORTATION	ON COMMENTS	

The following comments and recommendations are based on field investigation and office review of the subject rezoning case:

ROADWAY	AVERAGE DAILY TRIPS	ROADWAY CLASSIFICATION	SPEED LIMIT	JURISDICTIONAL CONTROL	MIN. R.O.W. REQUIREMENTS
Austell Road	30,600	Arterial	45 mph	Georgia DOT	100'
Hicks Road	8100	Major Collector	45 mph	Cobb County	80'

Based on 2013 traffic counting data taken by Cobb County DOT (Austell Road) Based on 2009 traffic counting data taken by Cobb County DOT (Hicks Road)

#### COMMENTS AND OBSERVATIONS

Austell Road is classified as an arterial and according to the available information the existing right-of-way does meet the minimum requirements for this classification.

Hicks Road is classified as an arterial and according to the available information the existing right-of-way does not meet the minimum requirements for this classification.

#### RECOMMENDATIONS

Recommend applicant consider entering into a development agreement pursuant to O.C.G.A. 36-71-13 for dedication of the following system improvements to mitigate traffic concerns: a) donation of right-of-way on the west side of Hicks Road, a minimum of 40' from the roadway centerline.

Recommend curb, gutter, and sidewalk along the Hicks Road frontage.

Recommend curb and gutter along both sides and sidewalk along one side of proposed development roadways.

Recommend a deceleration lane for the Austell Rd ingress.

Georgia DOT permits will be required for all work that encroaches upon State right-of-way.

Recommend private streets be constructed to the Cobb County Standard Specifications.

Recommend applicant be required to meet all Cobb County Development Standards and Ordinances related to project improvements.

# THIS

PAGE

INTENTIONALLY

LEFT

**BLANK** 

#### STAFF RECOMMENDATIONS

#### **Z-73 VENTURE HOMES, INC.**

- A. It is Staff's opinion that the applicant's rezoning proposal will permit a use that is suitable in view of the use and development of adjacent and nearby properties. This area of Austell Road contains commercial, retail, office and single-family detached houses. However, Staff is concerned because there is not any attached residential housing in the area.
- B. It is Staff's opinion that the applicant's rezoning proposal will not have an adverse affect on the usability of adjacent or nearby property. The area contains a mixture of land uses, including residential houses along Austell Road.
- C. It is Staff's opinion that the applicant's rezoning proposal will not result in a use which would cause an excessive or burdensome use of existing streets, transportation facilities, utilities, or schools. This opinion can be supported by the departmental comments contained in this analysis.
- D. It is Staff's opinion that the applicant's rezoning proposal is in conformity with the policy and intent of the *Cobb County Comprehensive Plan*, which delineates this property to be within the Medium Density Residential (MDR) land use category, having densities ranging from 2.5 to 5 units per acre. The requested RA-5 zoning category and the 4.3 units per acre are both compatible with the *Cobb County Comprehensive Plan*.
- E. It is Staff's opinion that there are existing and changing conditions affecting the use and development of the property which give supporting grounds for approving the applicant's rezoning proposal. The applicant's proposal is consistent with the *Cobb County Comprehensive Plan*. The area contains a mixture of land uses, all existing together. The area includes other residential areas that have helped to revitalize this area.

Based on the above analysis, Staff recommends APPROVAL subject to the following conditions:

- Site plan received by the Zoning Division on August 7, 2014, with the District Commissioner approving minor modifications;
- Fire Department comments and recommendations;
- Water and Sewer Division comments and recommendations:
- Stormwater Management Division comments and recommendations;
- Department of Transportation comments and recommendations; and
- Owner/developer to enter into a Development Agreement pursuant to O.C.G.A. §36-71-13 for dedication of system improvements to mitigate traffic concerns.

The recommendations made by the Planning and Zoning Staff are only the opinions of the Planning and Zoning Staff and are by no means the final decision. The Cobb County Board of Commissioners makes the final decisions on all Rezoning and Land Use Permits at an advertised public hearing.





Application #: Z-73 (2014)

PC Hearing Date: 10/07/2014

BOC Hearing Date: 10/21/2014

# Summary of Intent for Rezoning

Part 1	Resid	lential Rezoning Information (attach additional information if needed)
	a)	Proposed unit square-footage(s):  860   Mir-
	b)	Proposed building architecture: Traditional
	c)	Proposed selling prices(s): \$200'5
	d)	List all requested variances: None known at this time
•••••		
Part 2.		residential Rezoning Information (attach additional information if needed)
	a)	Proposed use(s): Not Applicable
	b)	Proposed building architecture:
	c)	Proposed hours/days of operation:
	d)	List all requested variances:
Part 4.	Is any	y of the property included on the proposed site plan owned by the Local, State, or Federal Government?
		se list all Right-of-Ways, Government owned lots, County owned parcels and/or remnants, etc., and attach a
		learly showing where these properties are located). No
		s application a result of a Code Enforcement action? No X ; Yes (If yes, attach a copy of the of Violation and/or tickets to this form).  VENTURE HOMES, INC.
1	Notice	s application a result of a Code Enforcement action? No X ; Yes (If yes, attach a copy of the of Violation and/or tickets to this form).

\*Applicant specifically reserves the right to amend any information set forth herein, or in any part of the Application for Rezoning, at any time during the vised August 21, 2013 rezoning process.

PAGE _ 5 OF _ 21		Z-73 (2014) Previous Minutes
ORIGINAL DATE OF APPLICATION:		
APPLICANTS NAME: G	REENFIELD PROPERTIES, LLC	

THE FOLLOWING REPRESENTS THE FINAL DECISIONS OF THE COBB COUNTY BOARD OF COMMISSIONERS

# **BOC DECISION OF 10-16-07 ZONING HEARING:**

**GREENFIELD PROPERTIES, LLC** (Raymond M. Reed, owner) requesting Rezoning from **R-20, GC** and **PSC** to **RA-5** for the purpose of an Attached Subdivision in Land Lot 16 of the 17<sup>th</sup> District and Land Lot 556 of the 19<sup>th</sup> District. Located on the southeasterly side of Austell Road, north of Callaway Road and on the west side of Hicks Road, south of Austell Road.

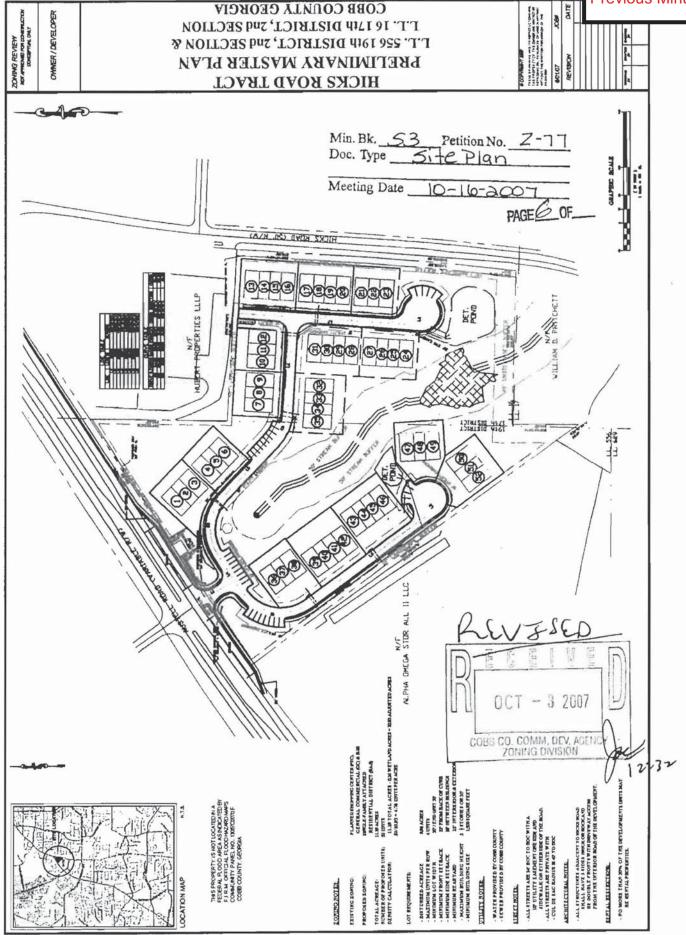
The public hearing was opened and Mr. John Moore and Mr. Charles Player addressed the Board. Following presentations and discussion, the following motion was made:

MOTION: Motion by Olens, second by Lee, to <u>approve</u> Rezoning to the RA-5 (attached) zoning district subject to:

- site plan received by the Zoning Division on October 3, 2007 (attached and made a part of these minutes)
- letter of agreeable conditions from Mr. Kevin Moore dated October 10, 2007 with the following change (attached and made a part of these minutes):
  - > Item No. 15 Add to end: "There will no leases/rentals unless granted by the HOA Board of Directors, and to insure compliance the records in that regard will be open to public inspection and Cobb County to have rights to assist in the enforcement of this restriction."
- letter of agreeable conditions from Mr. Kevin Moore dated October 16, 2007 (attached and made a part of these minutes):
- installation of a six (6) foot privacy fence along the "Pritchett" boundary line and along adjoining CRC property to the south and west
- revised Fire Department comments and recommendations dated October 4, 2007 (attached and made a part of these minutes)
- Water and Sewer Division comments and recommendations
- revised Stormwater Management Division comments and recommendations received October 5, 2007 (attached and made a part of these minutes)
- Cobb DOT comments and recommendations
- owner/developer to enter into a Development Agreement pursuant to O.C.G.A. §36-71-13 for dedication of system improvements to mitigate traffic concerns

VOTE: ADOPTED 4-1, Kesting opposed

Z-73 (2014) Previous Minutes



# Z-73 (2014) Previous Minutes

# Moore Ingram Johnson & Steele

A LIMITED LIABILITY PARTNERSH WWW.MIJS.COM

JOHN H. MOORE STEPHEN C. STEELE WILLIAM R. JOHNSON ! ROBERT D. INGRAM® J. BRIAN O'NEIL G. PHILLIP BEGGS ELDON L. BASHAM MATTHEW J. HOWARD JERE C. SMITH CLAYTON O. CARMACK KEVIN B. CARLOCK ALEXANDER T. GALLOWAY III \* J. KEVIN MOORE RODNEY R. MoCOLLOCH SUSAN S. STUART DANIEL A. LANDIS\*\*\*

BRIAN D. SMITH HARRY R. TEAR III TRAH YORT W JEFFREY A. DAXE JOYCE W HARPER AMY K. WEBER KIM A. ROPER TARA C. RIDDLE KELL! L. WOLK TANYA L. CROSSE\* ROBERT W. BROWN II VICTOR P. VALMUS T. SHANE MAYES ANGELA H. SMITH OPHELIA W. CHAN DARRELL L. SUTTON

192 ANDERSON STREET

#### MARIETTA, GEORGIA 30060

TELEPHONE (770) 429-1499 TELECOPIER (770) 429-8631

BILLING ADDRESS

P.O. BOX 3305 • MARIETTA, GEORGIA 30061

TENNESSEE OFFICE

CEDAR RIDGE OFFICE PARK, SUITE 463

408 N, CEDAR BLUFF ROAD • KNOXVILLE, TENNESSEE 37923

TELEPHONE (865) 692-9039 TELECOPIER (865) 692-9071

KASI R. WHITAKER NICHOLAS J. PETERSON\* JAMES D. WALKER III CHRISTOPHER D. GUNNELS\* JENNIFER S. WHITE\* RYAN G. PRESCOTT RICARDO J. DeMEDEIROS BRETT A MILLER CHRISTOPHER C. MINGLEDORFF JAMES D. BUSCH® COLE B. STINSON\*\*\* SUZANNE E. HENRICKSON ANGELA D. CHEATHAM CAREY E. ATKINS\* CHARLES PIERCE\* BRANDON C. HARDY

STAYCE M. BURKHART\*
CLAY S. O'DANIEL
C DAMON GUNNELS
GRAHAM E. MCDONALD
KARINE M. POLIS
PHILLIP G. GOMBAR\*
SARAH S. GRANT

OF COUNSEL!
JOHN L. SKELTON, JR \*

ALSO ADMITTED IN TH

" ALSO ADMITTED IN NU

ALSO ADMITTED IN NO
 ADMITTED ONLY IN THE

October 10, 2007

PAGE ZOF\_

Hand Delivered

Mr. John P. Pederson, AICP
Planner III
Zoning Division
Cobb County Community Development Agency
Suite 300
191 Lawrence Street
Marietta, Georgia 30060-1661

RE: Application for Rezoning

Application No.: Z-77 (2007)

Applicant: Greenfield Properties, LLC

Property Owner: RMR Investments, LLLP

Property: 11.19 acres located on the

southeasterly side of Austell

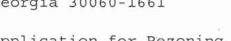
Road and the westerly side of

Hicks Road, Land Lot 16,

17th District and Land Lot 556,

19th District, 2nd Section,

Cobb County, Georgia



Min. Bk. 53 Petition No. Z-77

Doc. Type Letter of


agreeable conditions

Meeting Date 10-110-2007

Dear John:

As you know, this firm represents Greenfield Properties, LLC, the Applicant (hereinafter referred to as "Applicant"), and the Property Owner, RMR Investments, LLLP (hereinafter referred to as "Owner"), in their Application for Rezoning regarding a total tract of 11.19 acres located on the southeasterly side of Austell Road and the westerly side of Hicks Road, Land Lot 16, 17th District, and Land Lot 556, 19th District, 2nd Section, Cobb County, Georgia (hereinafter the "Subject Property"). meetings with planning and and zoning staff county representatives, reviewing the staff comments and

Mr. John P. Pederson, AICP
Planner III
Zoning Division
Cobb County Community Development Agency
Page 2 of 6
October 10, 2007



PAGES OF\_\_\_

recommendations, and reviewing the uses of surrounding properties, we have been authorized by the Applicant and Owner to submit this revised letter of agreeable stipulations and conditions, which, if the Application for Rezoning is approved, as submitted, shall become a part of the grant of the requested zoning and shall be binding upon the Subject Property. This letter shall supersede and replace in full those certain letters of agreeable stipulations and conditions dated and filed July 31, 2007, and September 12, 2007. The revised stipulations are as follows:

- (1) The stipulations and conditions set forth herein shall replace and supersede in full any and all prior stipulations and conditions, in whatsoever form, which are currently in place on the Subject Property; together with any and all Departmental Comments and Staff Recommendations relating to the Subject Property from any prior zoning actions.
- (2) Rezoning of the Subject Property shall be from the existing zoning categories of General Commercial ("GC"), Planned Shopping Center ("PSC"), and R-20 to the proposed RA-5 (attached) zoning classification, site plan specific to that certain Site Plan dated June 1, 2007, and submitted to the Cobb County Zoning Office on October 3, 2007.
- (3) Applicant proposes to construct a community consisting of a maximum of fifty-two (52) attached homes upon a total net tract size of approximately 10.93 acres for a maximum net density of 4.76 units per acre.
- (4) The proposed homes shall have a minimum square footage of 1,650 square feet. Each home shall have an attached two-car garage.


Mr. John P. Pederson, AICP
Planner III
Zoning Division
Cobb County Community Development Agency
Page 3 of 6
October 10, 2007



PAGE 9 OF\_


- (5) The exterior facades of the proposed homes and all buildings shall consist of four-sided masonry materials consisting of a combination of the following: brick, stone, stacked stone, and masonry siding. The homes shall be substantially similar in exterior design and materials as those homes depicted in the photographs attached collectively hereto as Exhibit "A."
- (6) Applicant agrees to either construct or offer the following interior features for construction within the proposed homes:
  - (a) Hardwood flooring throughout the main floor;
  - (b) Granite or Corian countertops in the kitchen; and
  - (c) Nine (9) foot ceilings on the main floor.
- (7) Applicant agrees to the creation of a mandatory homeowners association. The mandatory homeowners association shall have the obligation and responsibility for maintenance of all green space areas, as well as common areas, contained within the proposed community.
- (8) Applicant agrees that the homeowner association maintenance responsibilities shall be managed by a third-party homeowner management company which shall have the responsibility to utilize a third-party contractor to maintain all landscaped areas, common areas, green space areas, park areas, and the entrance area.

Mr. John P. Pederson, AICP
Planner III
Zoning Division
Cobb County Community Development Agency
Page 4 of 6
October 10, 2007



- (9) There shall be recorded a declaration of protective covenants for the proposed residential community which shall contain rules, regulations, and restrictions applicable to the proposed residential community.
- (10) Applicant agrees to establish green space and park areas to be used as common open space and amenities for the enjoyment of the proposed residential community, as more specifically shown and referenced on the submitted Site Plan; such green space park areas shall include community focal points such as gazebos, pavilions, picnic tables, or benches and similar improvements.
- (11) The signage to the proposed community shall be ground-based, monument style signage.
- (12) The entrance area shall be professionally designed, landscaped, and maintained by a third-party contractor.
- (13) Applicant agrees to submit a landscape plan for landscaping throughout the entirety of the proposed residential community to the Cobb County Arborist during the plan review process, which landscape plan will be subject to the approval of the Cobb County Arborist.
- (14) Applicant agrees to all revised Cobb County Stormwater Management recommendations with respect to the proposed residential community.
- (15) Applicant agrees that no more than ten (10) percent of the total number of homes may be leased or rented at one time; and a restrictive covenant establishing such

Mr. John P. Pederson, AICP
Planner III
Zoning Division
Cobb County Community Development Agency
Page 5 of 6
October 10, 2007



a limitation shall be included within the Declaration of Covenants.

(16) Applicant agrees there shall be no access to Hicks Road, and access shall be limited to Austell Road. Type and design of access onto Austell Road shall be determined during the plan review subject to approval by the Cobb County6 Department of Transportation.

We believe the requested zoning, together with the revised Site Plan submitted on October 30, 2007, and the revised stipulations set forth herein, is an appropriate use of the Subject Property while taking into consideration the existing conditions of the area surrounding the proposed development. The proposed residential community shall be a quality development, shall be compatible with surrounding neighborhoods, and shall be an enhancement to the Subject Property and the community as a whole. As always, your consideration of this request is greatly appreciated.

Very truly yours,

MOORE INGRAM JOHNSON & STEELE, LLP

J. Kevin Moore

JKM:cc Attachments

Mr. John P. Pederson, AICP
Planner III
Zoning Division
Cobb County Community Development Agency
Page 6 of 6
October 10, 2007

Z-73 (2014) Previous Minutes

Petition No. ZMeeting Date 1D-16-0
Continued

PAGE\_12\_0F\_\_\_

C: Cobb County Board of Commissioners:
 Samuel S. Olens, Chairman
 Helen C. Goreham
 Annette Kesting
 Joe L. Thompson
 Tim Lee
 (With Attachments)

Greenfield Properties, LLC (With Attachments)

Exhibit "A"





# Moore Ingram Johnson & Steele

Z-73 (2014) **Previous Minutes** 

WWW MLIS COM

JOHN H MOORE STEPHEN C. STEELE WILLIAM R. JOHNSON ROBERT D. INGRAM® J. BRIAN O'NEIL G PHILLIP BEGGS FLDON L BASHAM MATTHEW J. HOWARD JERE C. SMITH CLAYTON O. CARMACK KEVIN B. CARLOCK ALEXANDER T. GALLOWAY III T J. KEVIN MOORE RODNEY R. McCOLLOCH SUSAN S. STUART DANIEL A. LANDIS\*\*\*

BRIAN D. SMITH HARRY R. TEAR III W. TROY HART! JEFFREY A. DAXE JOYCE W. HARPER AMY K. WESER KIM A. ROPER TARA C. RIDDLE KELLI L. WOLK TANYA L. CROSSE® ROBERT W. BROWN II VICTOR P. VALMUS T. SHANE MAYES ANGELA H. SMITH OPHELIA W. CHAN DARRELL L. SUTTON

192 ANDERSON STREET

#### MARIETTA, GEORGIA 30060

TELEPHONE (770) 429-1499 TELECOPIER (770) 429-8631

## **BILLING ADDRESS**

P.O. BOX 3305 . MARIETTA, GEORGIA 30061

#### TENNESSEE OFFICE

CEDAR RIDGE OFFICE PARK, SUITE 463 408 N. CEDAR BLUFF ROAD . KNOXVILLE, TENNESSEE 37923

> TELEPHONE (865) 692-9039 TELECOPIER (865) 692-9071

KASI R. WHITAKER NICHOLAS J. PETERSON\* JAMES D. WALKER III CHRISTOPHER D. GUNNELS\* JENNIFER S. WHITE RYAN G. PRESCOTT RICARDO J. DeMEDEIROS BRETT A. MILLER CHRISTOPHER C. MINGLEDORFF JAMES D. BUSCH\* COLE B STINSON ... SUZANNE E. HENRICKSON ANGELA D. CHEATHAM CAREY E ATKINS" CHARLES PIERCE BRANDON C. HARDY

STAYCE M. BURKHART CLAY S. O'DANIEL C DAMON GUNNELS GRAHAM E. MCDONALD KARINE M POLIS PHILLIP G. GOMBAR\* SARAH S GRANT

OF COUNSEL: JOHN L. SKELTON, JR 1

ALSO ADMITTED IN TH ALSO ADMITTED IN NM

... ALSO ADMITTED IN NO.

October 16, 2007

Mr. John P. Pederson, AICP Hand Delivered Planner III FILED WITH COUNTY CLERK THIS. Zoning Division or act. 2000 BY John Moor Cobb County Community Development Agency Suite 300 ana COUNTY CLERK/ASST. COUNTY CLERK/DEPUTY COUNTY CLERK 191 Lawrence Street COBB COUNTY, GEORGIA Marietta, Georgia 30060-1661

Application for Rezoning RE:

Application No.: Z-77 (2007)

Applicant: Greenfield Properties, LLC

Property Owner: RMR Investments, LLLP

Property:

11.19 acres located on the

southeasterly side of Austell

Min. Bk. 53 Petition No. Z-77 Doc. Type Letter of

Road and the westerly side of

agreeable conditions

Hicks Road, Land Lot 16,

17th District and Land Lot 556,

Meeting Date 10-16-07

19th District, 2nd Section,

Cobb County, Georgia

#### Dear John:

On behalf of the Applicant and Property Owner in the abovereferenced Application for Rezoning, please allow this correspondence to serve supplement to the as a agreeable stipulations and conditions dated and filed with your office on October 10, 2007, which, if the Application for Rezoning is approved, as submitted, shall become part of the grant of the requested zoning and shall be binding upon the Subject Property. The additional stipulation is as follows:

Mr. John P. Pederson, AICP
Planner III
Zoning Division
Cobb County Community Development Agency
Page 2 of 3
October 16, 2007

Z-73 (2014) Previous Minutes

Petition No. Z-1

Meeting Date 10-16-0

Continued

PAGE / OF\_

- (1) In the event that Applicant, or any entity controlled by Applicant, does not close on the Subject Property on or before March 31, 2008, then, and in such event, the Subject Property shall revert to the original zoning classifications of General Commercial ("GC"), Planned Shopping Center ("PSC"), and R-20.
- (2) Any stipulation contained herein, if in conflict with those set forth in the October 10, 2007, letter of agreeable stipulations and conditions, shall control.

As previously stated, we believe the requested zoning, together with the revised Site Plan submitted on October 3, 2007, and the revised stipulations previously set forth, together with the stipulation stated herein, is an appropriate use of the Subject Property while taking into consideration the existing conditions of the area surrounding the proposed development. The proposed residential community shall be a quality development, shall be compatible with surrounding neighborhoods, and shall be an enhancement to the Subject Property and the community as a whole. As always, your consideration of this request is greatly appreciated.

Very truly yours,

MOORE INGRAM JOHNSON & STEELE, LLP

J. Kevin Moore

JKM:cc

Mr. John P. Pederson, AICP
Planner III
Zoning Division
Cobb County Community Development Agency
Page 3 of 3
October 16, 2007

Z-73 (2014)
Previous Minute
Petitien No.
Meeting Date 10-16-07
Continued
PAGE 8 OF

C: Cobb County Board of Commissioners: Samuel S. Olens, Chairman Helen C. Goreham Annette Kesting Joe L. Thompson Tim Lee

Greenfield Properties, LLC



Revised Previous Minutes

Comments for plan
recieved by the Zining
Division 10-3-07

# Cebb County Fire and Emergency Services

PAGE 19 OF\_

Site Plan Review Comments

1. Fire hydrants with the minimum arrangement being so as to have a hydrant available for the distribution of hose to any portion of any building on premises at distances not exceeding 500 feet (driving distance). Minimum 6" DIP supply lines to hydrants residential.

Min. Bk. 53 Petition No. 2-77

Doc. Type Revised Fire

Dept. comments I recommendations

Meeting Date 10-16-07

revious Minutes APPLICANT: Greenfield Properties, LLC PETITION NO .: PRESENT ZONING: R-20, GC, PSC PETITION FOR: RA-5 DRAINAGE COMMENTS REVISED RECEIVED 10/5/2007 Min. Bk. 53 Petition No. Z-77 Doc. Type Revised SWM comments / vecommendations Meeting Date 10-16-07 FLOOD HAZARD: YES NO POSSIBLY, NOT VERIFIED DRAINAGE BASIN: Mill Creek #2 FLOOD HAZARD INFO: Zone X FEMA Designated 100 year Floodplain Flood. ☐ Flood Damage Prevention Ordinance DESIGNATED FLOOD HAZARD. Project subject to the Cobb County Flood Damage Prevention Ordinance Requirements. Dam Breach zone from (upstream) (onsite) lake - need to keep residential buildings out of hazard. NO POSSIBLY, NOT VERIFIED Location: identified on site plan The Owner/Developer is responsible for obtaining any required wetland permits from the U.S. Army Corps of Engineer. STREAMBANK BUFFER ZONE: X YES NO POSSIBLY, NOT VERIFIED Metropolitan River Protection Area (within 2000' of Chattahoochee River) ARC (review 35' undisturbed buffer each side of waterway). Chattahoochee River Corridor Tributary Area - County review (\_\_\_\_undisturbed buffer each side). Georgia Erosion-Sediment Control Law and County Ordinance - County Review/State Review. Georgia DNR Variance may be required to work in 25 foot streambank buffers. County Buffer Ordinance: 50', 75', 100' or 200' each side of creek channel. DOWNSTREAM CONDITION Potential or Known drainage problems exist for developments downstream from this site. Stormwater discharges must be controlled not to exceed the capacity available in the downstream storm drainage system. Minimize runoff into public roads. Minimize the effect of concentrated stormwater discharges onto adjacent properties. Developer must secure any R.O.W required to receive concentrated discharges where none exist naturally Existing Lake Downstream in Flowery Branch S/D (~900 ft downstream). Additional BMP's for erosion sediment controls will be required. □ Lake Study needed to document sediment levels. Stormwater discharges through an established residential neighborhood downstream. Project engineer must evaluate the impact of increased volume of runoff generated by the proposed project

on downstream stormdrainage system.

Z-73 (2014)

Arricant: Greenheid Properties, LLC	PETITION NO.: Z- 1 TOVIOGO WI
PRESENT ZONING: R-20, GC, PSC	PETITION FOR: RA-5
* * * * * * * * * * * * * * * * * * * *	* * * * * * * * * * * * * * * * * * * *
DRAINAGE COMMENTS CONTINUED	Petition No. Z-77 Meeting Date 10-16-07 Continued PAGE 21 OF 21
SPECIAL SITE CONDITIONS	
<ul> <li>□ Provide comprehensive hydrology/stormwater controls to incomo Submit all proposed site improvements to Plan Review.</li> <li>□ Any spring activity uncovered must be addressed by a quality Structural fill must be placed under the direction of engineer (PE).</li> <li>□ Existing facility.</li> <li>□ Project must comply with the Water Quality requirements Water Quality Ordinance.</li> <li>□ Water Quality/Quantity contributions of the existing lake conditions into proposed project.</li> <li>□ Calculate and provide % impervious of project site. Maximum Revisit design; reduce pavement area to reduce runoff and positive submits a proposed project.</li> </ul>	of the CWA-NPDES-NPS Permit and County /pond on site must be continued as baseline um 75% impervious allowable in CAC.
INSUFFICIENT INFORMATION	
<ul> <li>□ No Stormwater controls shown</li> <li>□ Copy of survey is not current - Additional comments may be exposed.</li> <li>□ No site improvements showing on exhibit.</li> </ul>	e forthcoming when current site conditions are

Z-73 (2014)

#### ADDITIONAL COMMENTS/SUGGESTIONS

#### Comments based on Revised Plan received 10-2-2007

Units 47 – 52 are located on average slopes of less than 20%. However, the area immediately to
the rear of these units falls off rapidly toward the stream. Therefore, these units should be
constructed with drop foundations and grading limited to the building pads only.

## APPLICANT Greenfield Properties, LLC

PETITION NO. Z-07

PRESENT ZONING R-20, GC, PSC

PETITION FOR RA-5

*********	*****	***********
NOTE: Comments reflect only what facilities	es were in existence a	t the time of this review.
WATER COMMENTS:		
Available at Development?	✓ Yes	□ No
Fire Flow Test Required?	✓ Yes	□ No
Size / Location of Existing Water Main(s): 6" CI	/W side Hicks Rd	
Additional Comments: Master meter required for p	rivate road	
9		
Developer may be required to install/upgrade water mains, twill be resolved in the Plan Review Process.		results or Fire Department Code. This
SEWER COMMENTS:		
In Drainage Basin?	☑ Yes	□ No
At Development?	☐ Yes	☑ No
Approximate Distance to Nearest Sewer: 300' S.	/ W side Hicks Rd	
Estimated Waste Generation (in G.P.D.): A D F	20,800	Peak <u>52,000</u>
Treatment Plant:	S Cobb	
Plant Capacity Available?	✓ Yes	□ No
Line Capacity Available?	✓ Yes	□ No
Projected Plant Availability:	☑ 0-5 year	☐ 5 - 10 years ☐ over 10 years
Dry Sewers Required?	☐ Yes	☑ No
Off-site Easements Required?	□ Yes*	No *If off-site easements are
Flow Test Required?	□ Yes	required, Developer must submit casements to CCWS for review / approval as to form and
Letter of Allocation issued?	□ Yes	No stipulations prior to the execution of easement(s) by the property
Septic Tank Recommended by this Department?	□ Yes	owner(s). All easement  No acquisitions are the responsibility
Subject to Health Department Approval?	□ Yes	of the Developer.  No
Additional Comments:		
On-site sewer to be private with private streets		

Developer will be responsible for connecting to the existing County water and sewer systems, installing and/or upgrading all outfalls and water mains, obtaining on and/or off site easements, dedication of on and/or off site water and sewer to Cobb County, as may be required. Rezoning does not guarantee water/sewer availability/capacity unless so stated in writing by the Cobb County Water System. Permit issuances subject to continued treatment plant compliance with EPD discharge requirements.

APPLICANT: Greenfield Properties, LLC	PETITION NO.: Z-77
PRESENT ZONING: R-20, GC, PSC	PETITION FOR: RA-5
******	********
TRANSPORTATION COMMENTS	

The following comments and recommendations are based on field investigation and office review of the subject rezoning case:

ROADWAY	AVERAGE DAILY TRIPS	ROADWAY CLASSIFICATION	SPEED LIMIT	JURISDICTIONAL CONTROL	MIN. R.O.W. REQUIREMENTS
Hicks Road	8000	Major Collector	45 mph	Cobb County	100'
Austell Road	45700	Arterial	45 mph	GDOT	110'

Based on 2005 traffic counting data taken by GDOT.

#### COMMENTS AND OBSERVATIONS

Austell Road is classified as an Arterial and according to the available information, the existing right-of-way does not meet the minimum requirements for this classification.

Hicks Road is classified as a Major Collector and according to the available information, the existing right-of-way does not meet the minimum requirements for this classification.

Install sidewalk, curb and gutter along Hicks Road.

As necessitated by this development for egress from Hicks Road, a deceleration lane and a left turn lane will be required.

No access to Austell Road.

#### RECOMMENDATIONS

Recommend applicant consider entering into a development agreement pursuant of O.C.G.A. 36-71-13 for dedication of the following system improvements to mitigate traffic concerns: a) donation of right-of-way on the south side of Austell Road, a minimum of 55' from the roadway centerline. and b) donation of right-of-way on the west side of Hicks Road, a minimum of 40' from the roadway centerline.

Recommend installing sidewalk, curb and gutter along Hicks Road.

Recommend a minimum deceleration lane and a left turn lane along Hicks Road.

Recommend a 10' no access easement along Austell Road.

Recommend applicant be required to meet all Cobb County Development Standards and Ordinances related to project improvements.